### Corridor #01 **Watt Ave**

Elverta Rd to Interstate 80

Legend

No Change

Jurisdiction: Sacramento County

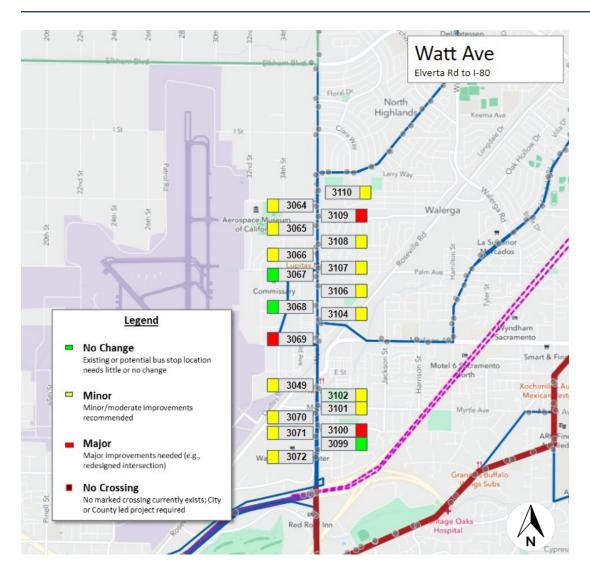
Palmerson Dr Watt Ave Elverta Rd to I-80 Diane Dr Antelope Greens Golf Course Elverta Rd 3124 Walmart Superce 3123 Bel Air 819 Cloud Way 3054 3122 3055 Cherry Island 3121 Soccer Complex Crumley Way 3056 3057 3119 3118



3117

Ramsey Dr

3058



# Corridor Length:

5 miles

# Number of Stops:

- 5 No Changes Needed
- 24 Minor/Moderate Changes Recommended
- 13 Major Changes Needed Not Currently Feasible
- 3 crossings needed

### **Total Cost:**


\$636,500	Design, project approvals
\$1,046,000	Construction
\$1,682,500	Total

Corridor Priority Score: 3.5

NB Watt Ave & Timberlane Place (FS)	Priority: NA	Stop ID: 3124 1 on, 13 off
-------------------------------------	--------------	-------------------------------

Vertical curb and/or sidewalk needed, per standard.

8-foot sidewalk or landing needed, per standard; however, acquisition of necessary space appears infeasible



NB Watt Ave & Navaho Dr (FS)

Priority: NA

Stop ID: 3124
0 on, 8 off

Vertical curb and/or sidewalk needed, per standard.



SB Watt Ave & Navaho Dr (FS)

Priority: 2

Stop ID: 3054
10 on, 0 off

Secure ROW for 3249 Oriole Way (APN 203-0310-045)

Construct 4' by 16' concrete pad behind sidewalk

Replace 100' of rolled curb and gutter w/ vertical curb and reinforced gutter

Rebuild 4.5 x 100' sidewalk

Repave 25' x 100' of roadway from gutter to first lane line

Restripe 100' of roadway that is being repaved



NB Watt Ave & Blackfoot Way (FS)

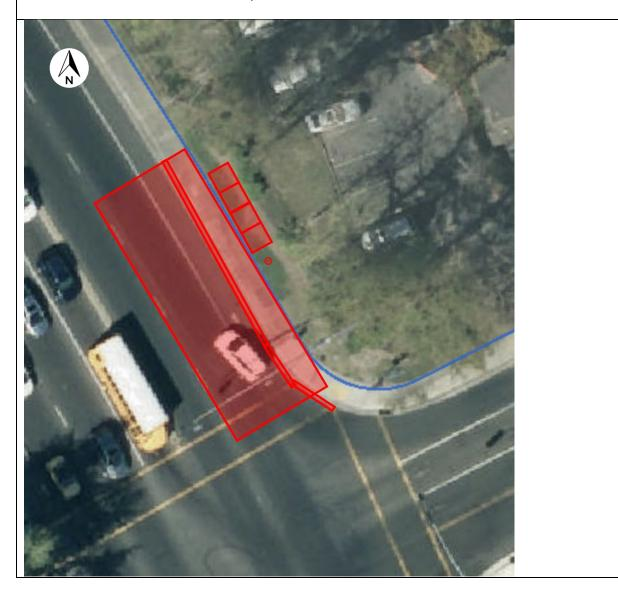
Priority: NA

Stop ID: 3122
0 on, 11 off

Construct better lighting

Construct seating

8-foot sidewalk or landing needed, per standard; however, acquisition of necessary space appears infeasible Vertical curb and/or sidewalk needed, per standard.



Watt Ave & Davidson Dr. (SB)

Priority: N/A

Stop ID: 3055
10 on, 0 off

Vertical curb and/or sidewalk needed, per standard

8-foot sidewalk or landing needed, per standard; however, acquisition of necessary space appears infeasible Construct new lighting pole

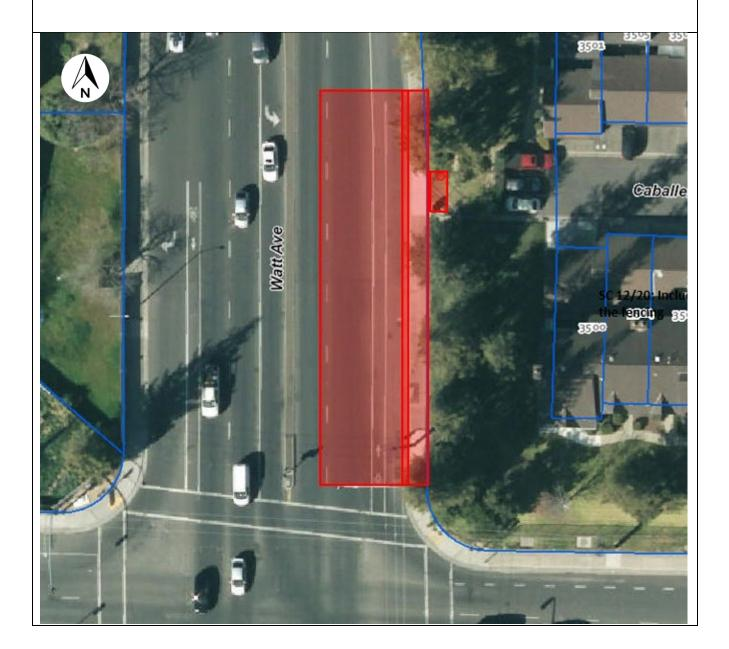


NB Watt Ave & Antelope Rd. (FS)


Priority: NA

Stop ID: 3121
4 on, 26 off

8-foot sidewalk or landing needed, per standard; however, acquisition of necessary space appears infeasible Vertical curb and/or sidewalk needed, per standard.



SB Watt Ave & U St. (FS)	Priority: 6	Stop ID: 3056 21 on, 35 off
Relocate stop to APN: 208-0122-053	<u>,                                    </u>	
Secure ROW at 7523 Watt Ave Construct 4' by '16' pad in planter behind sidewalk		
Construct 16' shelter and electrical connection		
Replace 85' of rolled curb and gutter w/ vertical curb and reinforced gutter	er	
Rebuild 6.5' x 85' sidewalk		
Repave 36' x 85' of roadway from gutter to first lane line Restripe 85' of roadway that is being repaved		
Resulpe 65 of Toadway that is being repaved		



SB Watt Ave & Larchmont Dr. (FS)	Priority: 2	14 on, 3 off
Secure ROW at 7411 Watt Ave (APN: 208-0122-009)		
Construct 6' by 12' pad without cutting down trees		
Construct concrete curb around new concrete pad		
Construct seating		
Construct pedestrian scale lighting and electrical connection pole		
Add electrical bookup		

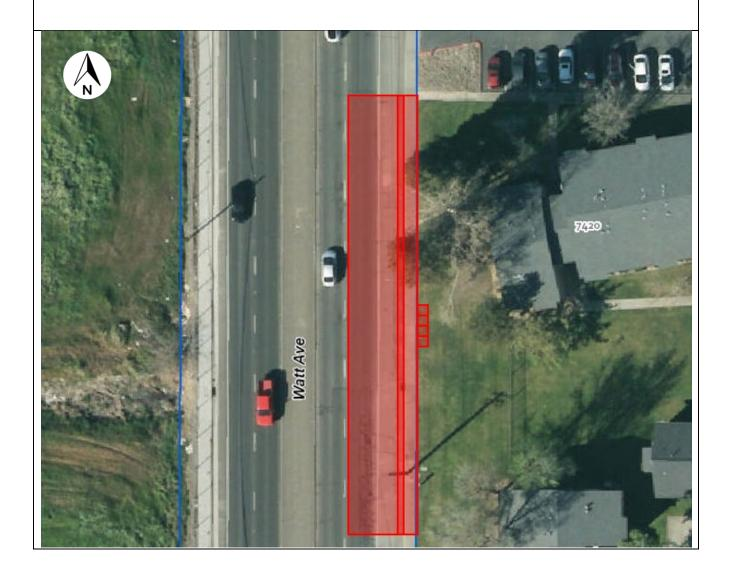


NB Watt Ave & Quinn Way (MB)

Priority: NA

Stop ID: 3119
0 on, 1 off

8-foot sidewalk or landing needed, per standard; however, acquisition of necessary space appears infeasible Vertical curb and/or sidewalk needed, per standard; however, ridership may not be sufficient to justify cost



NB Watt Ave & Quinn Way (FS)

Priority: 3

Stop ID: 3118
0 on, 8 off

Construct pedestrian scale lighting and electrical connection Construct 4' by 16' concrete pad behind sidewalk Construct seating



SB Watt Ave & Q St. (FS)

Priority: N/A

Stop ID: 3058
4 on, 2 off

8-foot sidewalk or landing needed, per standard; however, acquisition of necessary space appears infeasible Vertical curb and/or sidewalk needed, per standard; however, ridership may not be sufficient to justify cost



NB Watt Ave & Turner Dr. (FS)

Priority: 3


Stop ID: 3117
1 on, 2 off

Construct 4' by 16' pad for bench

Construct pedestrian scale lighting and electrical connection

Add electrical hookup

Consider new crossing or relocating bus stop (out of scope) and curb cuts



SB Watt Ave & Turner Dr. (FS)

Priority: NA

Stop ID: 3059
7 on, 2 off

Vertical curb and/or sidewalk needed, per standard.

8-foot sidewalk or landing needed, per standard; however, acquisition of necessary space appears infeasible Consider new crossing or relocating stop (out of scope)

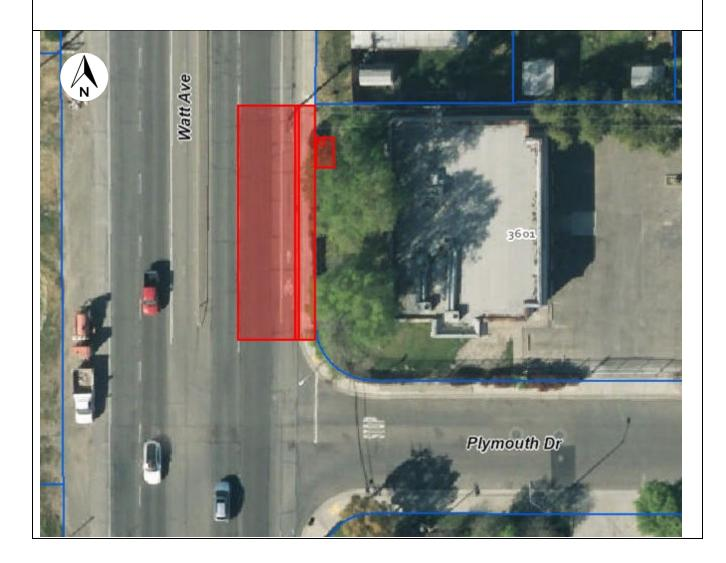


NB Watt Ave & Plymouth Dr. (FS)

Priority: N/A

Stop ID: 3116
0 on, 2 off

8-foot sidewalk or landing needed, per standard; however, acquisition of necessary space appears infeasible Vertical curb and/or sidewalk needed, per standard; however, ridership may not be sufficient to justify cost



NB Watt Ave & Elkhorn Blvd. (FS)

Priority: 5

Stop ID: 3115
6 on, 58 off

Acquire ROW at 3601 Elkhorn Blvd
Relocate stop south approximately 200 feet
Construct new pad 5 x 20' concrete behind existing sidewalk




# SB Watt Ave & Elkhorn Blvd (FS)

Priority: 4

Stop ID: 3060 48 on, 6 off

Secure ROW at 6741 Watt Ave (APN: 208-0153-014) Install new 16' shelter and electrical connection Construct 4' by 20' shelter pad behind sidewalk Install digital sign



SB Watt Ave & Van Owen St. (NS)

Priority: 2

Stop ID: 3061
9 on, 0 off

Secure ROW at 6601 Watt Ave (APN: 208-0162-024)
Construct pedestrian scale lighting and electrical connection
Add electrical hookup
Construct 4' by 16' concrete pad behind sidewalk
Construct seating

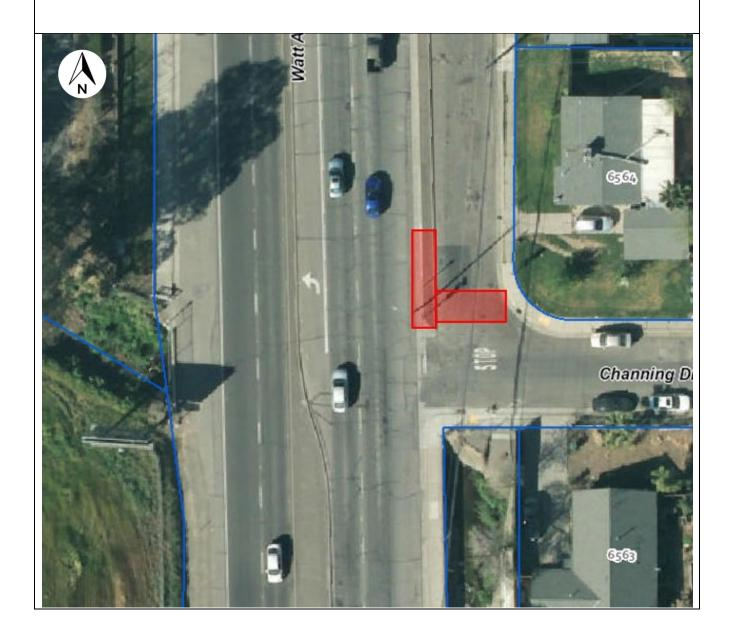


NB Watt Ave & Channing Dr (FS)

Priority: NA

Stop ID: 3113
0 on, 10 off

Consider new crossing or relocating bus stop (out of scope)



NB Watt Ave & Bolivar Ave. (FS)

Priority: 2

Stop ID: 3112
1 on, 4 off

Secure ROW at 6537 Clara Way (APN: 217-0022-028) Construct pedestrian scale lighting and electrical connection Add electrical hookup

Construct 4' by 16' concrete pad behind sidewalk and concrete curb around pad Construct seating



SB Watt Ave & I St. (FS)

Priority: 2

Stop ID: 3062
4 on, 1 off

Secure ROW at 6345 Watt Ave (APN: 215-0062-051)
Construct 4' by 16' concrete pad behind sidewalk
Construct seating

Construct pedestrian scale lighting and electrical connection Add electrical hookup



NB Watt Ave & Freedom Park Dr. (FS)

Priority: 3

Stop ID: 3110
13 on, 35 off

Secure ROW at 6098 Watt Ave (APN: 217-0110-009)
Construct pedestrian scale lighting and electrical connection
Add electrical hookup
Construct 4' by 16' pad left of stop
Construct seating

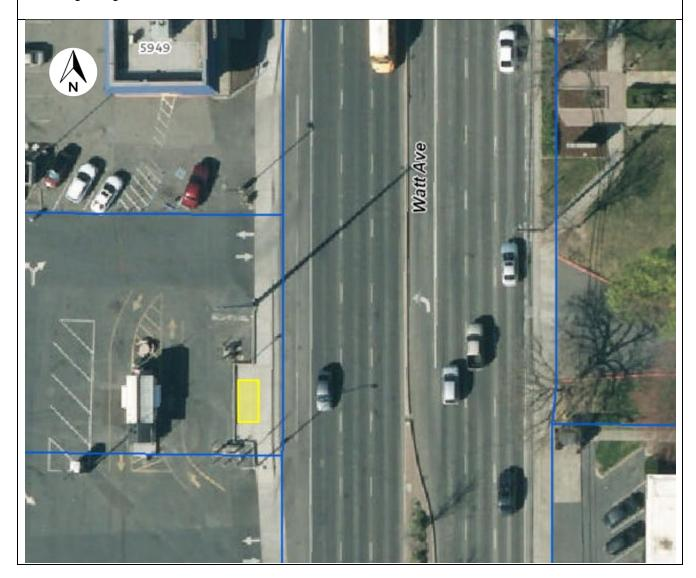


SB Watt Ave & Freedom Park Dr. (FS)

Priority: 6

Stop ID: 3064
43 on, 16 off

Secure ROW at 5945 Watt Ave Construct 16' shelter Add electrical hookup Install digital sign




NB Watt Ave & Karl Dr. (FS)

Priority: N/A

Stop ID: 3109
4 on, 33 off

8-foot sidewalk or landing needed, per standard; however, acquisition of necessary space appears infeasible




SB Watt Ave & Karl Dr. (FS)

Priority: 3

Stop ID: 3065
14 on, 3 off

Secure ROW at 5829 Watt Ave (APN: 215-0182-012)
Construct 4' by 16' concrete pad behind sidewalk
Construct bench

Construct pedestrian scale lighting and electrical connection Add electrical hookup



NB Watt Ave & North Haven Dr. (FS)

Priority: 4

Stop ID: 3108
12 on, 15 off

Secure ROW at 5700 Watt Ave (APN: 218-0151-007) Construct 4' by 16' pad further north in green area Place existing seating on pad



SB Watt Ave & North Haven Dr. (NS)

Priority: 4

Stop ID: 3066
18 on, 10 off

Secure ROW at 5707 Watt Ave (APN: 215-0190-025)

Construct 8' by 8' concrete pad in front of sidewalk

Demolish and rebuild sidewalk adjacent to new front door pad at curb height

Demolish and rebuild adjacent sidewalk panels as ramps no more than 1:12 from curb height to sidewalk height

Construct 8 x 8' rear door pad as ramp from curb height to sidewalk height Construct seating

Construct pedestrian scale lighting and electrical connection and electrical connection



NB Watt Ave & A Street (FS)

Priority: 4

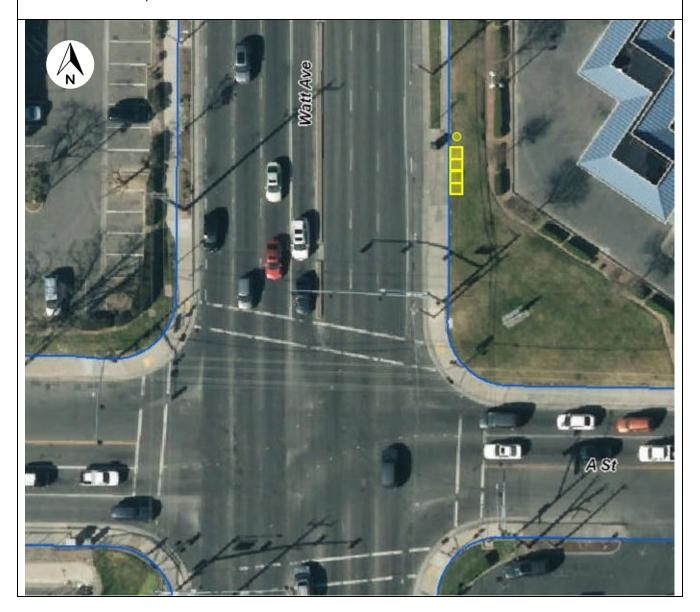
Stop ID: 3107
11 on, 48 off

Secure ROW at 3519 A St (APN: 218-0161-026) Construct 4' by 16' concrete pad behind sidewalk

Construct seating

Construct pedestrian scale lighting and electrical connection

Add electrical hookup



NB Watt Ave & McClellan Dr. (FS)


Priority: 4

Stop ID: 3106
6 on, 11 off

Secure ROW: 5510 Watt Ave (APN: 218-0231-005) Construct 4' by 16' concrete pad behind sidewalk

Install new bench

Construct pedestrian scale lighting and electrical connection



NB Watt Ave & Air Base Dr. (NS)

Priority: 3


Stop ID: 3104
2 on, 3 off

Construct pedestrian scale lighting and electrical connection



SB Watt Ave & Poplar Blvd (MB)	Priority: NA	Stop ID: 3069 27 on, 34 off
--------------------------------	--------------	--------------------------------

8-foot sidewalk or landing needed, per standard; however, acquisition of necessary space appears infeasible



SB Watt Ave & Roseville Rd (FS)

Priority: 4

Stop ID: 3049
11 on, 20 off

Secure ROW at APN 240-0660-011

Construct 4 x 16' concrete pad behind sidewalk

Construct seating

Construct pedestrian scale lighting and electrical connection




NB Watt Ave & Roseville Rd (NS)

Priority: 4

Stop ID: 3102
18 on, 10 off

Secure ROW at 4946 Watt Ave (APN 228-0251-033) Construct new 4 x 16' concrete pad behind sidewalk Construct seating



NB Watt Ave & Myrtle Ave (FS)

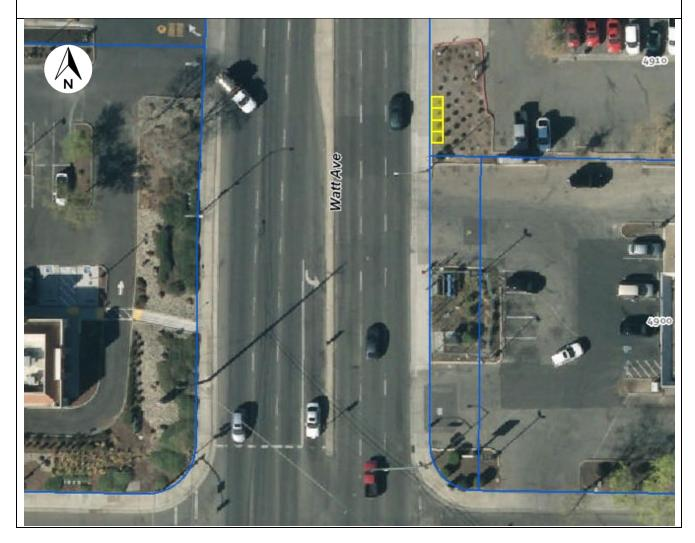
Priority: 8

Stop ID: 3101
39 on, 26 off

Secure ROW: 4900 Watt Ave (APN: 228-0251-053)

Relocate stop approx 100 foot north

Construct 4' by 16' concrete pad behind sidewalk Install new 12' shelter and electrical hookup



SB Watt Ave & Myrtle Ave (FS)

Priority: 6

Stop ID: 3070
26 on, 38 off

Secure ROW at 4815 Watt Ave (APN: 240-0550-067) Construct 4' by 16' concrete pad behind the sidewalk Construct 12' shelter Add electrical hookup



NB Watt Ave & Winona Way (FS)

Priority: NA

Stop ID: 3100
10 on, 7 off

8-foot sidewalk or landing needed, per standard; however, acquisition of necessary space appears infeasible Vertical curb and/or sidewalk needed, per standard.



SB Watt Ave & Winona Way (FS)

Priority: 6

Stop ID: 3071
21 on, 41 off

Secure ROW at 4741 Watt Ave (APN: 240-0550-019)

Construct 4 x 16' concrete pad behind sidewalk

Construct 12' shelter and electrical connection

Add electrical hookup

Replace old bus stop sign with new bus stop sign




SB Watt Ave & Orange Grove Ave (FS)

Priority: 6

Stop ID: 3072 48 on, 23 off

Secure ROW: 4631 Watt Ave (APN: 240-0550-006) Construct 4' by 16' concrete pad behind sidewalk Install new 12' shelter and electrical connection Add trash can

Install digital sign

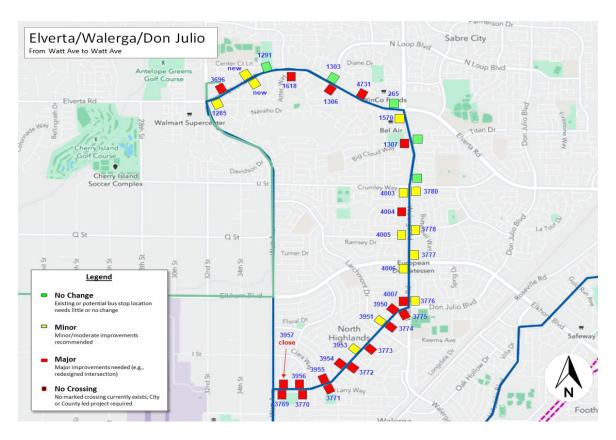


# Corridor #02 Elverta Rd, Walerga Rd, Don Julio Blvd

Watt Ave to Watt Ave

Jurisdiction:

Sacramento County



## Corridor Length:

4.7 miles

### Number of Stops:

5 – no change

13 - Minor/Moderate Changes Recommended

19 - Major Changes Needed - Not Currently Feasible

## **Total Cost:**

\$858,500	Design, project approvals
\$1,669,000	Construction
\$2,527,500	Total

Corridor Priority Score: 4.2

Stop ID: 1285 EB Elverta Rd & Watt Ave (FS) Priority: 4 34 on, 28 off

Secure ROW at 3227 Arapaho Way (APN: 203-0720-074) Expand existing pad to 4' by 20' shelter pad

Construct 28' retaining curb

Install new 12' shelter, including electrical and lighting



E-42 Appendix E

WB Elverta Rd & Big Sky Dr (FS)

Priority: N/A

Stop ID: 3696
0 on, 8 off

Vertical curb and/or sidewalk needed, per standard; however, ridership may not be sufficient to justify cost 8-foot sidewalk or landing needed, per standard;

Note: Intersection of Big Sky Drive and Elverta Way does not allow a left turn from southbound Big Sky Drive to eastbound Elverta Road, due to a paved median; but a left turn here would add a significant option for bus routing, eliminating a major restriction on bus routing that currently affects two major bus routes serving Watt Ave



WB Elverta Rd & Pinefield Dr (FS)

Priority: 7

Stop ID: New

Install new signpost and Bus Stop sign approximately 185 west of crosswalk Rebuild approximately 8 by 100 feet of existing sidewalk

Rebuild approximately 100 feet of existing rolled curb with vertical curb and reinforced gutter Repave approximately 14 by 100 feet of roadway from gutter to first lane line

Restripe approximately 100 feet of roadway



#### EB Elverta Rd & Pinefield Dr (FS)

Priority: 2

Stop ID: New

Install new signpost and Bus Stop sign approximately 200 feet east of crosswalk Secure ROW behind existing sidewalk if necessary

Rebuild approximately 8 by 100 feet of existing sidewalk, widening sidewalk to 8 feet near signpost, if necessary

Rebuild approximately 100 feet of existing rolled curb with vertical curb and reinforced gutter Repave approximately 10 by 100 feet of roadway from gutter to bike lane line Restripe approximately 100 feet of roadway

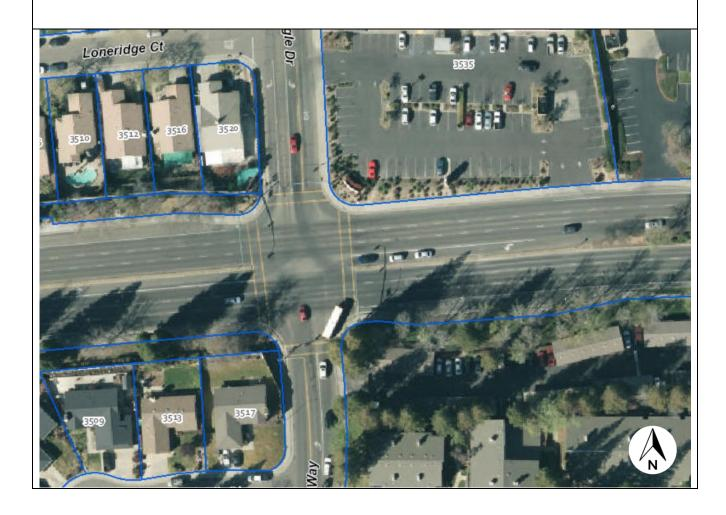


EB Elverta Rd & Aztec Way (FS)

Priority: N/A

Stop ID: 1618

Improvements to this stop are already funded for construction by SacRT



EB Elverta Rd & Tyson Dr (FS)

Priority: N/A

Stop ID: 1306
9 on, 3 off

Vertical curb and/or sidewalk needed, per standard; however, ridership may not be sufficient to justify cost. Large trees pose major obstacle to construction of new pad behind sidewalk



WB Elverta Rd & Toccata Way (FS)

Priority: N/A

Stop ID: 4731
0 on, 0 off

Vertical curb and/or sidewalk needed, per standard; however, ridership may not be sufficient to justify cost 8-foot sidewalk or landing needed, per standard




SB Walerga Rd & Elverta Rd (FS)

Priority: 5

Stop ID: 1570
28 on, 6 off

Install 12' shelter on existing pad with electrical connections
Install pedestrian lighting using electrical from adjacent street light



SB Walerga Rd & Big Cloud Way (FS)

Priority: N/A

Stop ID: 1307 0 on, 0 off

Vertical curb and sidewalk needed, per standard; however, ridership may not be sufficient to justify cost 8-foot sidewalk or landing needed, per standard



NB Walerga Rd & Holworthy Way (FS)

Priority: 3

Stop ID: 3780
9 on, 26 off

Secure ROW at 4300 Antelope Road (APN 219-0042-036) behind existing sidewalk

Construct 2' by 8' concrete pad

Install bench

Replace 85' of rolled curb and gutter with vertical curb and reinforced gutter

Rebuild 7' x 85' sidewalk

Repave 18' x 85' of roadway from gutter to first lane line

Restripe approximately 85' of roadway



## WB Walerga Rd & Antelope Rd (FS)

Priority: 7

Stop ID: 4003 19 on, 3 off

Secure ROW at 4225 Worthington Dr (APN 219-0042-016)

Relocate bus stop pole and sign approximately 140 feet north (closer to Walerga Rd)

Construct new sidewalk approximately 6' x 55' from Antelope Road to new bus stop sign

Construct 55' vertical curb and reinforced gutter

Repave approximately 35' by 55' existing roadway to first lane line

Restripe approximately 55' of roadway

Construct 4' by 20' concrete pad behind new sidewalk

Install new 8' shelter and electrical connection



SB Walerga Rd & Bainbridge Dr (FS)

Priority: N/A

Stop ID: 4004
5 on, 3 off

Vertical curb and sidewalk needed, per standard; however, ridership may not be sufficient to justify cost 8-foot sidewalk or landing needed, per standard



NB Walerga Rd & Galbrath Dr (FS)

Priority: 3

Stop ID: 3778
4 on, 23 off

Secure ROW at 4331 Galbrath Dr (APN: 219-0042-037)

Construct 4' by 16' concrete pad behind existing sidewalk

Replace 24' of existing metal fence around perimeter of new concrete pad

Move existing shelter to new concrete pad

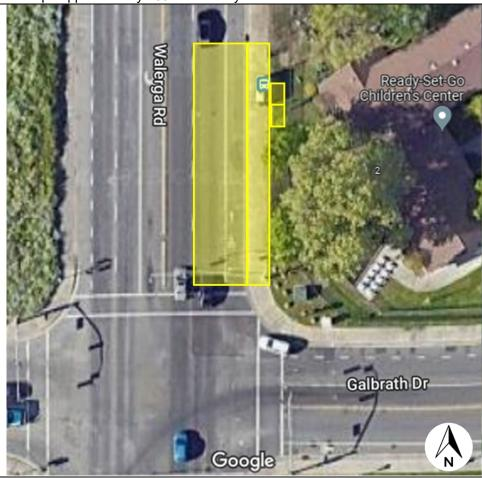
Install electrical hookup

Rebuild approximate 8' by 100' sidewalk

Replace approximately 100' of rolled curb and gutter w/ vertical curb and reinforced gutter

Repave approximately 24' by 100' roadway to first lane line

Restripe approximately 100' of roadway



Stop ID: 4005

33 on, 5 off

# SB Walerga Rd & Galbrath Dr (FS) Priority: 5

Secure ROW at 7137 Walerga Rd #6 (APN: 219-0031-004)

Construct 4' by 16' shelter pad in existing landscaping behind sidewalk near existing bus stop

Install a new 8' shelter with electrical connection.

Rebuild 6' by 65' sidewalk from shopping center driveway

Replace 65' of rolled curb and gutter w/ vertical curb and reinforced gutter


Repave 15' by 65' roadway to first lane line

Restripe approximately 65' of roadway



NB Walerga Rd & Elkhorn Blvd Priority: 4 Stop ID: 3777 7 on, 54 off

Secure ROW at 4301 Elkhorn Blvd, Sacramento, CA 95842 (APN: 219-0590-001) Construct 2' by 8' pad behind existing sidewalk



SB Walerga Rd & Elkhorn Blvd (FS)

Priority: 5

Stop ID: 4006 60 on, 6 off

Secure ROW at 6955 Walerga Rd (APN: 219-0032-007)

Construct 4' by 16' shelter pad behind existing sidewalk plus 24' retaining curb

Install 16' shelter, including electrical, plus trash can

Rebuild 7' by 100' sidewalk from end of existing sidewalk going north

Replace 100' of rolled curb and gutter w/ vertical curb and reinforced gutter

Repave 16' by 100' existing roadway to first lane line

Restripe 100' of roadway




NB Walerga Rd & Don Julio Blvd (FS)

Priority: 3

Stop ID: 3776
12 on, 35 off

Secure ROW at 4325 Don Julio Blvd (APN: 219-0036-004) Construct 4' by 8' concrete pad behind existing sidewalk Construct 16' retaining wall around new pad Replace 16' steel fencing



SB Walerga Rd & Don Julio Blvd (NS)

Priority: N/A

Stop ID: 4007
11 on, 9 off

Vertical curb needed, per standard 8-foot sidewalk or landing needed, per standard



WB Don Julio Blvd & Craighurst Dr

Priority: N/A

Stop ID: 3950
1 on, 1 off

Vertical curb needed, per standard; however, ridership may not be sufficient to justify cost 8-foot sidewalk or landing needed, per standard



EB Don Julio Blvd & Craighurst Dr (FS)

Priority: N/A

Stop ID: 3775
0 on, 1 off

Vertical curb needed, per standard; however, ridership may not be sufficient to justify cost 8-foot sidewalk or landing needed, per standard



EB Don Julio Blvd & Larchmont Dr (FS)

Priority: N/A

Stop ID: 3774
2 on, 10 off

Vertical curb needed, per standard; however, ridership may not be sufficient to justify cost 8-foot sidewalk or landing needed, per standard; however, acquisition of necessary space appears infeasible



WB Don Julio Blvd & Pearson Lane (FS)

Priority: 2

Stop ID: 3951
17 on, 2 off

Secure ROW at 6501 Pearson Ln (APN: 217-0173-013)

Construct 4' by 12' pad

Replace 85' of rolled curb and gutter w/ vertical curb and reinforced gutter

Rebuild 4' by 85' sidewalk

Repave 15' by 85' roadway

Restripe 85' roadway



EB Don Julio Blvd & Garland Ct (FS)

Priority: N/A

Stop ID: 3773
3 on, 13 off

Vertical curb needed, per standard; however, ridership may not be sufficient to justify cost 8-foot sidewalk or landing needed, per standard; however, acquisition of necessary space may not be feasible



14 on, 3 off

WB Don Julio Blvd & Scotia Way (FS)

Priority: 4

Stop ID: 3953

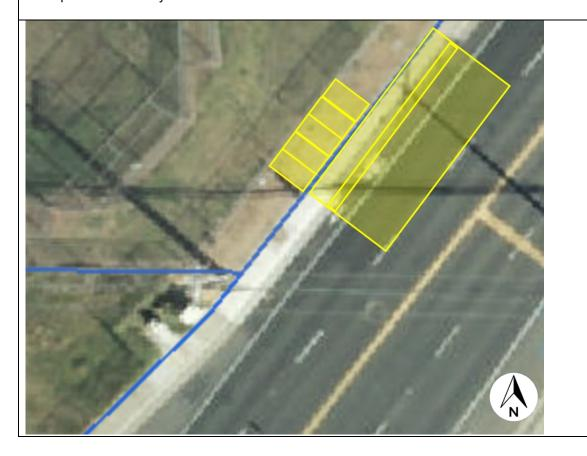
Construct 7' by 20' pad behind existing sidewalk to existing fence, plus 34' retaining curb Install new bench

Install new bench
Rebuild 4' by 40' sidewalk from driveway to existing, recently rebuilt sidewalk

Replace 40' of rolled curb and gutter w/ vertical curb and reinforced gutter

Repave 15' by 40' roadway to first lane line

Restripe 40' of roadway



EB Don Julio Blvd & Belva Way (NS)

Priority: N/A

Stop ID: 3772
0 on, 3 off

Vertical curb and sidewalk needed, per standard; however, ridership may not be sufficient to justify cost 8-foot sidewalk or landing needed, per standard; however, acquisition of necessary space may be infeasible



WB Don Julio Blvd & Belva Way (FS)

Priority: N/A

Stop ID: 3954
1 on, 0 off

Vertical curb and sidewalk needed, per standard; however, ridership may not be sufficient to justify cost



EB Don Julio Blvd & Larry Way (FS)

Priority: N/A

Stop ID: 3771
1 on, 6 off

Vertical curb and sidewalk needed, per standard; however, ridership may not be sufficient to justify cost 8-foot sidewalk or landing needed, per standard; however, acquisition of necessary space may be infeasible



WB Don Julio Blvd & Larry Way (NS)

Priority: N/A

Stop ID: 3955
6 on, 3 off

Vertical curb and sidewalk needed, per standard; however, ridership may not be sufficient to justify cost 8-foot sidewalk or landing needed, per standard; however, acquisition of necessary space may be infeasible



WB Don Julio Blvd & Bolivar Ave (FS)

Priority: N/A

Stop ID: 3956
4 on, 1 off

Vertical curb needed, per standard; however, ridership may not be sufficient to justify cost 8-foot sidewalk or landing needed, per standard; however, acquisition of necessary space may be infeasible



EB Don Julio Blvd & Bolivar Ave (FS)

Priority: N/A

Stop ID: 3770
1 on, 6 off

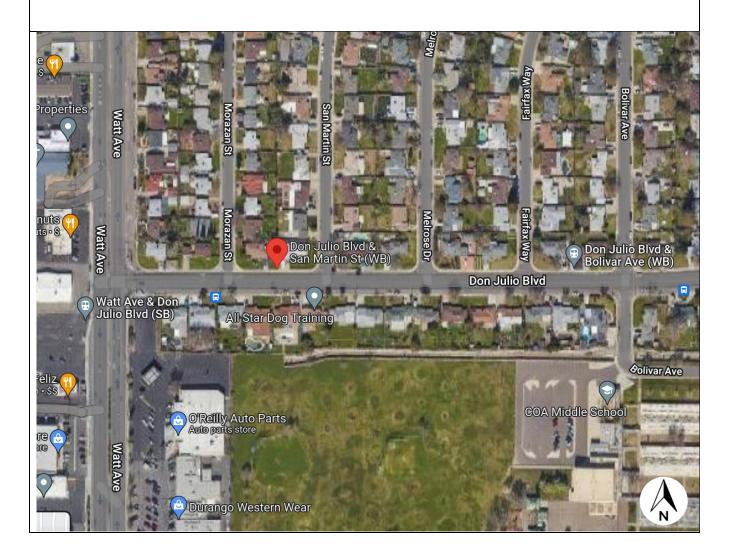
Vertical curb needed, per standard; however, ridership may not be sufficient to justify cost 8-foot sidewalk or landing needed, per standard; however, acquisition of necessary space may be infeasible Consider relocating bus stop closer to intersection (out of scope)



WB Don Julio Blvd & San Martin St (FS) Priority: N/A

Stop ID: 3957 1 on, 1 off

Stop can be closed. Existing ridership is minimal. Prior stop at Don Julio Blvd and Bolivar Ave is 720 feet east. Next stop on southbound Watt Ave at Don Julio Blvd is 580 feet west. Distance between stops if Stop 3957 was removed would be 1,400 feet, which is reasonable.



EB Don Julio Blvd & Watt Ave (FS)

Priority: N/A

Stop ID: 3769
5 on, 9 off

Vertical curb needed, per standard

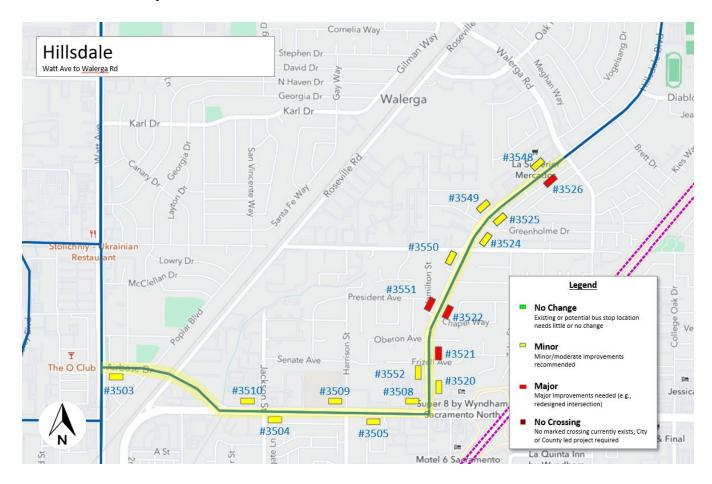
8-foot sidewalk or landing needed, per standard; however, acquisition of necessary space may be infeasible

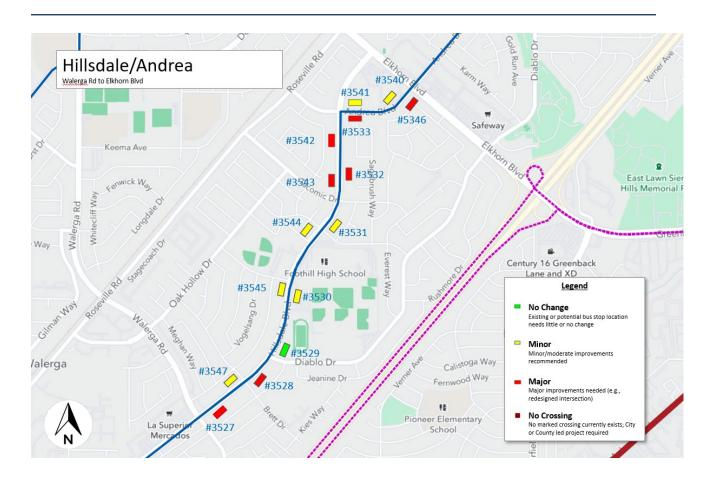


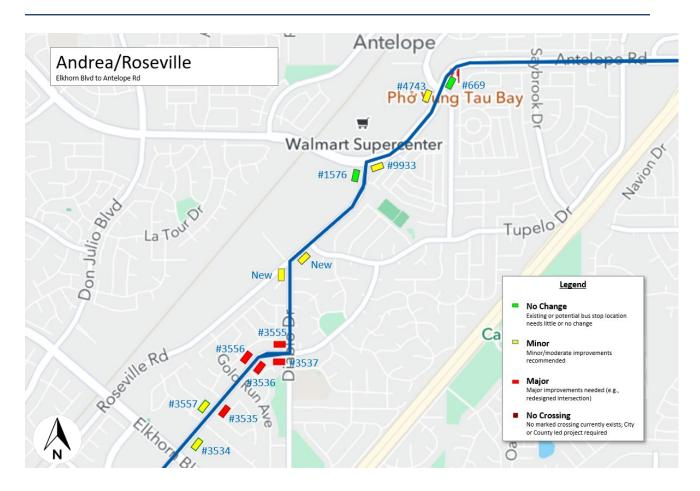
# Corridor #03 Hillsdale Blvd, Andrea Blvd, Roseville Rd

Watt Ave to Antelope Rd

Jurisdiction: Sacramento County







Corridor Length:

5 miles

# Number of Stops:

2 - No Changes Needed

27 - Minor/Moderate Changes Recommended

16 - Major Changes Needed - Not Currently Feasible

0 - crossings needed

#### **Total Cost:**

\$1,389,500	Design, project approvals
\$2,714,000	Construction
\$4,103,500	Total

Notes:

Corridor Priority Score: 3.5

EB Airbase Dr & Watt Ave (NS)

Priority: 7

Stop ID: 3503
2 on, 2 off

Construct new 6 x 6' concrete pad behind sidewalk Relocate pole and sign by 100' to southwest



WB Madison Ave & Jackson St (FS)

Priority: 3

Stop ID: 3510
16 on, 27 off

Install bench



EB Madison Ave & Jackson St (FS)

Priority: 5

Stop ID: 3504
35 on, 18 off

Secure ROW at 5146 Jackson St (APN 228-0570-004)

Construct new 4 x 20' concrete pad behind sidewalk

Replace 6 x 90' sidewalks

Replace 3 x 90' rolled curb/gutter w/ new vertical curb/gutter

Repave 20 x 90' area adjacent to new curb/gutter

Install a new 12' shelter and electrical connection



Stop ID: 3509 11 on, 14 off WB Madison Ave & Harrison St (FS) Priority: 2 Relocate pole and sign by 210' to west Parcel 228-0131-008 Madison Ave

EB Madison Ave & Harrison St Priority: 6 Stop ID: 3505

Secure ROW at 4140 Madison Ave (APN 228-0182-036)

Construct new 4 x 6' concrete pad behind sidewalk

Relocate sign by 168' to east

Replace 6 x 90' sidewalks

Replace 3 x 90' rolled curb/gutter w/ new vertical curb/gutter

Repave 13 x 90' area adjacent to new curb/gutter



WB Madison Ave & Hillsdale Blvd Priority: 5 Stop ID: 3508 17 on, 13 off

Construct new 4 x 6' concrete pad behind sidewalk

Replace 6 x 90' sidewalks

Replace 3 x 90' rolled curb/gutter w/ new vertical curb/gutter

Repave 13 x 90' area adjacent to new curb/gutter

Install new bench



NB Hillsdale Blvd & Madison Ave (FS)

Priority: 5

Stop ID: 3520
10 on, 13 off

Secure ROW at 5222 Hillsdale Blvd (APN 228-0141-027)

Construct new 4 x 6' concrete pad behind sidewalk


Relocate pole and sign by 30' to south

Replace 5 x 90' sidewalks

Replace 3 x 90' rolled curb/gutter w/ new vertical curb/gutter

Repave 17 x 90' area adjacent to new curb/gutter

Install new bench



SB Hillsdale Blvd & Frizell Ave (NS)

Priority: 4

Stop ID: 3552
7 on, 6 off

Secure ROW at 5225 Hillsdale Blvd (APN 228-0132-021)

Construct new 4 x 6' concrete pad behind sidewalk

Relocate sign by 70' to south

Replace 4 x 90' sidewalks

Replace 2 x 90' rolled curb/gutter w/ new vertical curb/gutter

Repave 18 x 90' area adjacent to new curb/gutter




NB Hillsdale Blvd & Frizell Ave (FS)

Priority: NA

Stop ID: 3521
1 on, 5 off

Vertical curb and/or sidewalk needed, per standard; however, ridership may not be sufficient to justify cost 8-foot sidewalk or landing needed, per standard; however, acquisition of necessary space appears infeasible



NB Hillsdale Blvd & Chapel Way (FS)

Priority: NA

Stop ID: 3522
0 on, 5 off

Vertical curb and/or sidewalk needed, per standard; however, ridership may not be sufficient to justify cost 8-foot sidewalk or landing needed, per standard; however, acquisition of necessary space appears infeasible



SB Hillsdale Blvd & Hamilton St (NS)

Priority: NA

Stop ID: 3551
0 on, 0 off

Vertical curb and/or sidewalk needed, per standard; however, ridership may not be sufficient to justify cost 8-foot sidewalk or landing needed, per standard; however, acquisition of necessary space appears infeasible



28 on, 7 off

SB Hillsdale Blvd & Palm Ave (NS)

Priority: 4

Stop ID: 3550

Secure ROW at 5501 Hillsdale Blvd (APN 228-0331-024)

Construct new 4 x 20' concrete pad behind sidewalk

Relocate pole and sign by 160' to southwest

Replace 4 x 94' sidewalks

Replace 2 x 94' rolled curb/gutter w/ new vertical curb/gutter

Repave 19 x 94' area adjacent to new curb/gutter

Install a new 12' shelter and electrical connection



NB Hillsdale Blvd & Palm Ave Priority: 1 Stop ID: 3524 9 on, 40 off

Secure ROW at 4400 Greenholme Dr (APN 220-0231-006)

Construct new 4 x 6' concrete pad behind sidewalk

Relocate pole and sign by 160' to northeast

Replace 6 x 90' sidewalks

Replace 2 x 90' rolled curb/gutter w/ new vertical curb/gutter

Repave 8 x 90' area adjacent to new curb/gutter



\_\_\_\_

# NB Hillsdale Blvd & Greenholme Dr (FS)

Priority: 4

Stop ID: 3525 19 on, 11 off

Secure ROW at Hillsdale Blvd (APN 220-0232-074)

Construct new 4 x 20' concrete pad behind sidewalk

Install new pole and sign

Replace 4 x 95' sidewalks

Replace 2 x 95' rolled curb/gutter w/ new vertical curb/gutter

Repave 19 x 95' area adjacent to new curb/gutter

Install a new 12' shelter and electrical connection



\_\_\_\_

## SB Hillsdale Blvd & Greenholme Dr (NS)

Priority: 5

Stop ID: 3549 36 on, 10 off

Secure ROW at 5581 Hillsdale Blvd (APN 220-0013-042)

Construct new 4 x 20' concrete pad behind sidewalk

Relocate existing pole and sign by 110' to southwest with no parking signs

Replace 5 x 95' sidewalks

Replace 2 x 95' rolled curb/gutter w/ new vertical curb/gutter

Repave 19 x 95' area adjacent to new curb/gutter

Install a new 12' shelter and electrical connection

Install new digital sign



EB Hillsdale Blvd & Walerga Rd (MB)

Priority: NA

Stop ID: 3526
2 on, 22 off

Vertical curb and/or sidewalk needed, per standard; however, ridership may not be sufficient to justify cost 8-foot sidewalk or landing needed, per standard; however, acquisition of necessary space appears infeasible



SB Hillsdale Blvd & Walerga Rd (MB)

Priority: 1

Stop ID: 3548
43 on, 8 off

Replace 5 x 90' sidewalks

Replace 3 x 90' rolled curb/gutter w/ new vertical curb/gutter

Repave 21 x 90' area adjacent to new curb/gutter

Install new digital sign



NB Hillsdale Blvd & Walerga Rd (FS)

Priority: NA

Stop ID: 3527
6 on, 8 off

Vertical curb and/or sidewalk needed, per standard; however, ridership may not be sufficient to justify cost 8-foot sidewalk or landing needed, per standard; however, acquisition of necessary space appears infeasible



SB Hillsdale Blvd & Brett Dr (FS)

Priority: NA

Stop ID: 3547
18 on, 1 off

Vertical curb and/or sidewalk needed, per standard; however, ridership may not be sufficient to justify cost 8-foot sidewalk or landing needed, per standard; however, acquisition of necessary space appears infeasible



\_\_\_\_\_

NB Hillsdale Blvd & Brett Dr (FS)

Priority: 1

Stop ID: 3528 2 on, 5 off

Secure ROW at 5892 Hillsdale Blvd (APN 220-0327-022)

Construct new 4 x 6' concrete pad behind sidewalk

Relocate existing pole and sign by 73' to northeast

Replace 5 x 71' sidewalks

Replace 3 x 71' rolled curb/gutter w/ new vertical curb/gutter

Repave 19 x 71' area adjacent to new curb/gutter



NB Hillsdale Blvd & Robert Frost Way (NS)

Priority: 2

Stop ID: 3530
1 on, 32 off

Secure ROW at 5000 McCloud Dr (APN 220-0450-012) Construct new 4 x 16' concrete pad behind sidewalk



SB Hillsdale Blvd & Robert Frost Way (FS)

Priority: 1

Stop ID: 3545
12 on, 1 off

Secure ROW at 6143 Hillsdale Blvd (APN 220-0461-001)

Construct new 4 x 6' concrete pad behind sidewalk

Replace 5 x 74' sidewalks

Replace 2 x 74' rolled curb/gutter w/ new vertical curb/gutter

Repave 19 x 74' area adjacent to new curb/gutter



### SB Hillsdale Blvd & Mc Cloud Dr (NS)

Priority: 4

Stop ID: 3544 22 on, 5 off

Secure ROW at 6251 Hillsdale Blvd (APN 220-0450-052)

Construct new 4 x 20' concrete pad behind sidewalk

Relocate existing pole and sign by 175' to southwest with no parking signs

Replace 5 x 90' sidewalks

Replace 2 x 90' rolled curb/gutter w/ new vertical curb/gutter

Repave 20 x 90' area adjacent to new curb/gutter

Install 12' shelter with electrical connection



NB Hillsdale Blvd & Mc Cloud Dr (FS)

Priority: 1

Stop ID: 3531
6 on, 27 off

Secure ROW at 6316 Hillsdale Blvd (APN 220-0560-062)

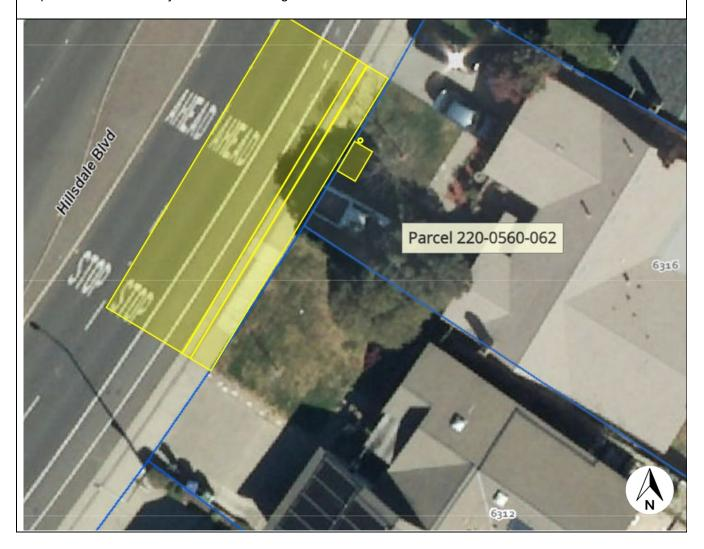
Construct new 4 x 6' concrete pad behind sidewalk

Relocate existing pole and sign by 125' to northeast and install no parking signs

Replace 5 x 70' sidewalk

Replace 2 x 70' rolled curb/gutter w/ new vertical curb/gutter

Repave 19 x 70' area adjacent to new curb/gutter




SB Hillsdale Blvd & Tacomic Dr (NS)

Priority: NA

Stop ID: 3543
9 on, 2 off

Vertical curb and/or sidewalk needed, per standard; however, ridership may not be sufficient to justify cost 8-foot sidewalk or landing needed, per standard; however, acquisition of necessary space appears infeasible



NB Hillsdale Blvd & Tacomic Dr (FS)

Priority: 1

Stop ID: 3532
1 on, 6 off

Vertical curb and/or sidewalk needed, per standard; however, ridership may not be sufficient to justify cost 8-foot sidewalk or landing needed, per standard; however, acquisition of necessary space appears infeasible



SB Hillsdale Blvd & Andrea Blvd (MB)

Priority: NA

Stop ID: 3542
12 on, 0 off

Vertical curb and/or sidewalk needed, per standard

8-foot sidewalk or landing needed, per standard; however, acquisition of necessary space appears infeasible



WB Andrea Blvd & Hillsdale Blvd (NS)

Priority: 5

Stop ID: 3541
17 on, 0 off

Secure ROW at 5132 Elkhorn Blvd (APN 220-0780-001)

Construct new 4 x 20' concrete pad behind sidewalk upstream of existing signpost

Replace 4 x 90' sidewalk

Replace 2 x 90' rolled curb/gutter w/ new vertical curb/gutter

Repave 20 x 90' area adjacent to new curb/gutter

Install new pole and No Parking sign 100' east of existing bus stop sign post

Install new 12' shelter and electrical connection



EB Andrea Blvd & Hillsdale Blvd (FS)

Priority: NA

Stop ID: 3533
1 on, 8 off

Vertical curb and/or sidewalk needed, per standard; however, ridership may not be sufficient to justify cost 8-foot sidewalk or landing needed, per standard; however, acquisition of necessary space appears infeasible



WB Andrea Blvd & Elkhorn Blvd (FS)

Priority: 4

Stop ID: 3540
42 on, 6 off

Secure ROW at 5073 Andrea Blvd (APN 220-0780-002)

Construct new 4 x 20' concrete pad behind sidewalk

Replace 6 x 90' sidewalks

Replace 2 x 90' rolled curb/gutter w/ new vertical curb/gutter

Repave 20 x 90' area adjacent to new curb/gutter

Install a new 12' shelter and electrical connection

Install new digital sign



NB Andrea Blvd & Elkhorn Blvd (NS)

Priority: NA

Stop ID: 5346
1 on, 10 off

Vertical curb and/or sidewalk needed, per standard; however, ridership may not be sufficient to justify cost 8-foot sidewalk or landing needed, per standard; however, acquisition of necessary space appears infeasible



EB Andrea Blvd & Elkhorn Blvd (FS)

Priority: 2

Stop ID: 3534
7 on, 26 off

Secure ROW at 5205 Elkhorn Blvd (APN 222-0270-016)

Construct new 4 x 16' concrete pad behind sidewalk

Replace 6 x 107' sidewalk

Replace 2 x 107' rolled curb/gutter w/ new vertical curb/gutter

Repave 16 x 107' area adjacent to new curb/gutter



WB Andrea Blvd & Leatherwood Way (NS)

Priority: 1

Stop ID: 3557
7 on, 2 off

Secure ROW at 5301 Andrea Blvd (APN 222-0260-002)

Construct new 4 x 6' concrete pad behind sidewalk

Replace 4 x 40' sidewalk

Replace 2 x 40' rolled curb/gutter w/ new vertical curb/gutter

Repave 14 x 40' area adjacent to new curb/gutter



EB Andrea Blvd & Leatherwood Way (FS)

Priority: NA

Stop ID: 3535
1 on, 3 off

Vertical curb and/or sidewalk needed, per standard; however, ridership may not be sufficient to justify cost 8-foot sidewalk or landing needed, per standard; however, acquisition of necessary space appears infeasible



WB Andrea Blvd & Roble Way (NS)

Priority: NA

Stop ID: 3556
1 on, 0 off

Vertical curb and/or sidewalk needed, per standard; however, ridership may not be sufficient to justify cost 8-foot sidewalk or landing needed, per standard; however, acquisition of necessary space appears infeasible



EB Andrea Blvd & Roble Way (FS)

Priority: NA

Stop ID: 3536
1 on, 1 off

Vertical curb and/or sidewalk needed, per standard; however, ridership may not be sufficient to justify cost 8-foot sidewalk or landing needed, per standard; however, acquisition of necessary space appears infeasible

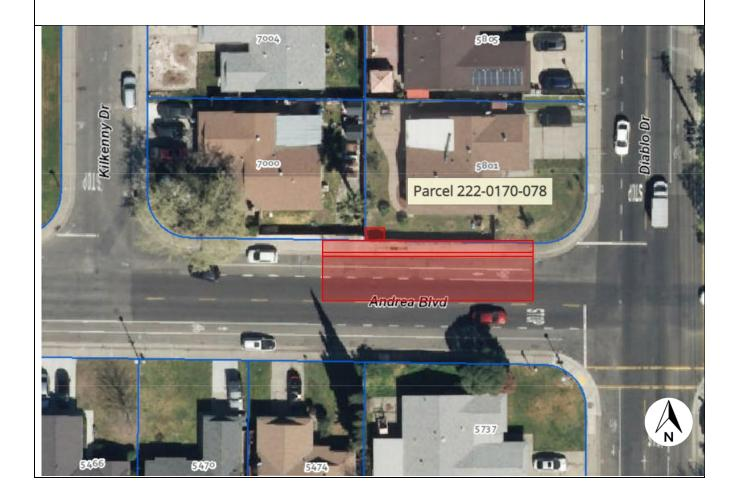


WB Andrea Blvd & Diablo Dr (FS)

Priority: NA

Stop ID: 3555 7 on, 1 off

Vertical curb and/or sidewalk needed, per standard; however, ridership may not be sufficient to justify cost 8-foot sidewalk or landing needed, per standard; however, acquisition of necessary space appears infeasible

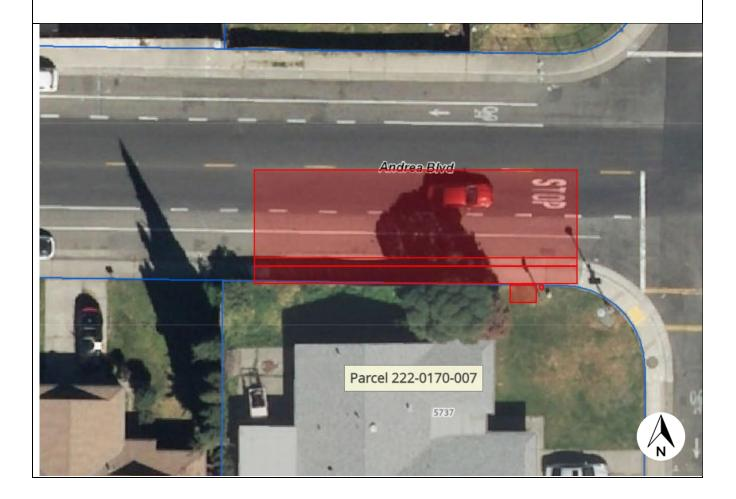


WB Andrea Blvd & Diablo Dr (NS)

Priority: NA

Stop ID: 3537 0 on, 5 off

Vertical curb and/or sidewalk needed, per standard; however, ridership may not be sufficient to justify cost 8-foot sidewalk or landing needed, per standard; however, acquisition of necessary space appears infeasible



EB Roseville Rd & Diablo Rd (FS)

Stop ID: New

Secure ROW at 7210 Roseville Rd (APN 222-0320-074)

Construct new 4 x 6' concrete pad behind sidewalk

Replace 7 x 77' sidewalk

Replace 3 x 77' rolled curb/gutter w/ new vertical curb/gutter

Repave 35 x 77' area adjacent to new curb/gutter

Install new pole and sign



SB Roseville Rd & Diablo Rd (FS)

Stop ID: New

Secure ROW at 5431 Sawtooth Ct (APN 222-0180-039)

Construct new 4 x 6' concrete pad behind sidewalk

Replace 5 x 60' sidewalk

Replace 3 x 60' rolled curb/gutter w/ new vertical curb/gutter

Repave 20 x 60' area adjacent to new curb/gutter

Install new pole and sign



SB Roseville Rd & Antelope Rd (FS)

Priority: 1

Stop ID: 1576
13 on, 5 off

Install bench



EB Antelope Rd & Roseville Rd (FS)

Priority: 1

Stop ID: 9933
10 on, 12 off

Install bench



SB Antelope Rd & Roseville Rd (FS)

Priority: 1

Stop ID: 4743
4 on, 5 off

Replace 6 x 65' sidewalk

Replace 3 x 65' rolled curb/gutter w/ new vertical curb/gutter

Repave 19 x 65' area adjacent to new curb/gutter

Install bench

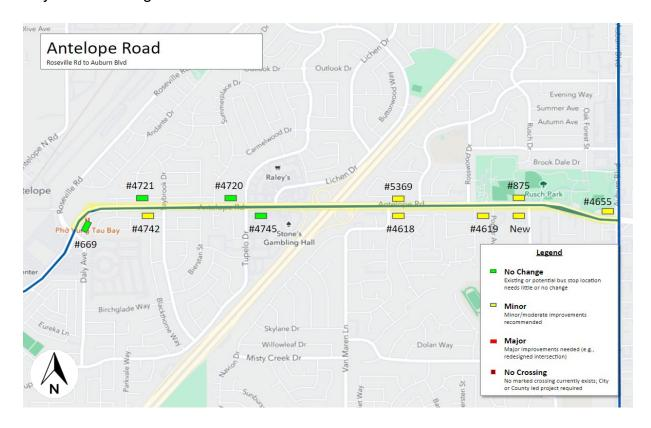


# Corridor #04 Antelope Rd

Roseville Rd to Auburn Blvd

Jurisdiction:

City of Citrus Heights



# Corridor Length:

2 miles


## Number of Stops:

- 4 No Changes Needed
- 7 Minor/Moderate Changes Recommended
- 0 Major Changes Needed Not Currently Feasible
- 0 crossings needed

## **Total Cost:**

\$163,500	Design, project approvals
\$237,000	Construction
\$400,500	Total

Priority Score: 3.3



EB Antelope Rd & Garden Gate Dr (MB)

Priority: 5

Stop ID: 4618
1 on, 2 off

Secure ROW at 6919 Gardenvine Ave (APN 204-0173-004)

Construct 3 x 6' concrete pad

Relocate existing sign by 93' to east



Stop ID: 5369 0 on, 1 off

WB Antelope Rd & Rollingwood Way (NS) Priority: 5

Secure ROW at 7100 Parish Way (APN 204-0332-009)

Construct 4 x 6' concrete pad

Relocate existing sign by 375' to east



Priority: 3

Stop ID: 4619

3 on, 6 off

EB Antelope Rd & Poplar Ave (MB)

Construct 9 x 6' level pad in planter strip at front door

Demolish and rebuild sidewalk adjacent to new front door pad at curb height

Demolish and rebuild adjacent sidewalk panels as ramps no more than 1:12 from curb height to sidewalk height

Construct 9 x 10' rear door pad as ramp from curb height to sidewalk height

Relocate existing pole and sign by 6' to west

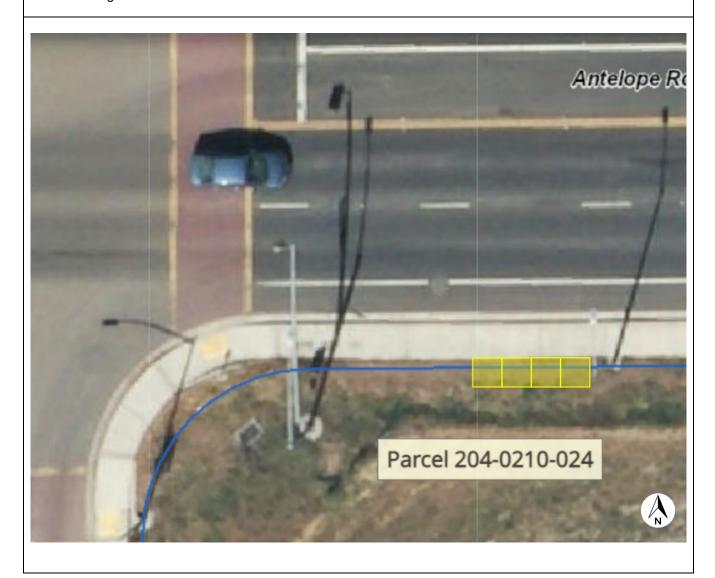


EB Antelope Rd & Lauppe Ln (FS)

Priority: 2

Stop ID: New

Secure ROW at 7398 Antelope Rd (APN 204-0210-024)
Construct 4 x 20' concrete pad
Install 12' shelter and electrical connection
Install new sign on the shelter



Stop ID: 875 12 on, 6 off Priority: 4 WB Antelope Rd & Lauppe Ln (FS)

Secure ROW at 7801 Auburn Blvd (APN 204-0112-011) Construct 4 x 20' concrete pad Install 8' shelter and electrical connection

Relocate existing sign to the shelter



E-126 Appendix E

Stop ID: 4655 WB Antelope Rd & Auburn Blvd (FS) Priority: 2 5 on, 1 off

Secure ROW at 7447 Antelope Rd (APN 204-0202-014)

Relocate existing sign and pole by 25' to east

Replace 8 x 90' sidewalks

Replace 3 x 90' rolled curb/gutter w/ new vertical curb/gutter Repave 11 x 90' area adjacent to new curb/gutter



E-127 Appendix E

# Corridor #5 Twin Oaks Ave

Auburn Blvd to Sunrise Blvd

Jurisdiction:

City of Citrus Heights



# Corridor Length:

1 mile

# Number of Stops:

- 1 No Changes Needed
- 2 Minor/Moderate Changes Recommended
- 5 Major Changes Needed Not Currently Feasible
- 0 crossings needed

## **Total Cost:**

\$24,500	Design, project approvals
\$6,000	Construction
\$30,500	Total

Corridor Priority Score: 1.5

Notes:

This corridor is very rural and needs considerable improvements to meet SacRT standards. Many or most of these improvements will be beyond the scope of projects envisioned in this plan and will need to be deferred until comprehensive modernization efforts are made on the corridor, but have been included here to document the need.

WB Twin Oaks Ave & Holly Dr (FS)

Priority: N/A

Stop ID: 3388
0 on, 1 off

Relocate farside Holly Dr - appx. 80 feet

Move pole & sign

Vertical curb needed, per standard; however, ridership may be insufficient to justify cost



EB Twin Oaks Ave & Holly Dr (NS)

Priority: N/A

Stop ID: 3329
2 on, 0 off

Vertical curb needed, per standard; however, ridership may be insufficient to justify cost



WB Twin Oaks Ave & Mariposa Ave (FS)

Priority: N/A

Stop ID: 3387
0 on, 1 off

Move bus stop appx. 15 feet to the west

Move pole & sign

Vertical curb needed, per standard; however, ridership may be insufficient to justify cost



## EB Twin Oaks Ave & Mariposa Ave (NS)

Priority: 2

Stop ID: 3330 3 on, 0 off

Existing 6-foot sidewalk & bench Secure ROW at 7690 Twin Oaks Dr, APN (204-0491-022) Construct new 4 x 16' concrete pad behind s/w



WB Twin Oaks Ave & Fair Way (FS)

Priority: N/A

Stop ID: 3386
1 on, 2 off

Vertical curb needed, per standard; however, ridership may be insufficient to justify cost



EB Twin Oaks Ave & Fair Way (FS)

Priority: N/A

Stop ID: 3331
1 on, 1 off

Vertical curb needed, per standard; however, ridership may be insufficient to justify cost

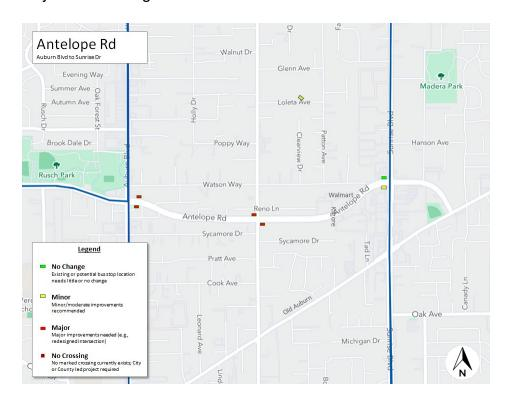


# Corridor #06 Antelope Road

Auburn Blvd to Sunrise Blvd

Jurisdiction:

City of Citrus Heights



## Corridor Length:

1.1 miles

### Number of Stops:

- 1 No Changes Needed
- 1 Minor/Moderate Changes Recommended
- 4 Major Changes Needed Not Currently Feasible
- 0 crossings needed

#### Notes:

Antelope Road (from Auburn Blvd to Sunrise Blvd) has no existing bus service but is one of the only east/west corridors between Auburn Blvd and Sunrise Blvd and should be planned for eventual bus service. Due to the lack of existing bus service and the significant improvements needed at Auburn Blvd and at Mariposa Lane, this corridor is a low priority and bus stop construction should be included only as part of a larger complete streets project including construction of new sidewalks.

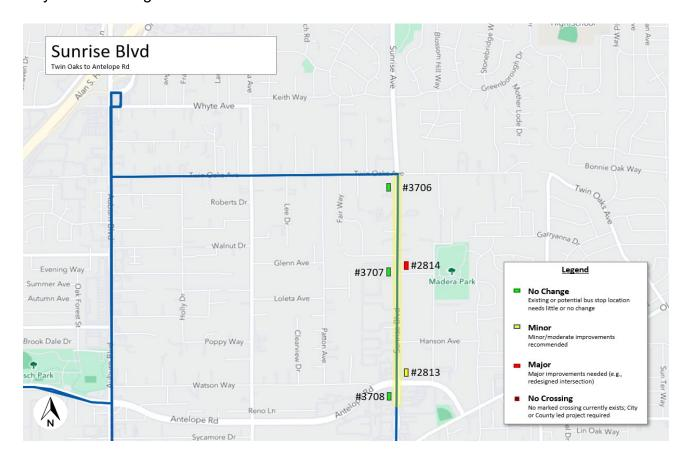
Detailed plans to be added.

# Corridor #07 Sunrise Blvd

Twin Oaks Ave to Antelope Rd

## Jurisdiction:

City of Citrus Heights



# Corridor Length:

0.25 mile

## Number of Stops:

- 3 No Changes Needed
- 1 Minor/Moderate Changes Recommended
- 1 Major Changes Needed Not Currently Feasible
- 0 crossings needed

### **Total Cost:**

\$103,500	Design, project approvals
\$182,000	Construction
\$285,500	Total

Corridor Priority Score: 4

NB Sunrise Blvd & Stanford Ave (MB)	Priority: NA	Stop ID: 2814
ND Sullise biva & Stalliola Ave (MD)		2 on, 6 off

Vertical curb and/or sidewalk needed, per standard; however, ridership may not be sufficient to justify cost 8-foot sidewalk or landing needed, per standard; however, acquisition of necessary space appears infeasible



NB Sunrise Blvd & Antelope Rd (MB)

Priority: 4

Stop ID: 2813
6 on, 16 off

Secure ROW at 7800 Sunrise Blvd (APN 216-0251-017)

Construct new 4 x 6' concrete pad behind sidewalk

Replace 9 x 90' concrete sidewalk

Replace 3 x 90' rolled curb/gutter w/ new vertical curb/gutter

Repave 19 x 90' area adjacent to new curb/gutter

Relocate pole and sign by 45' to north

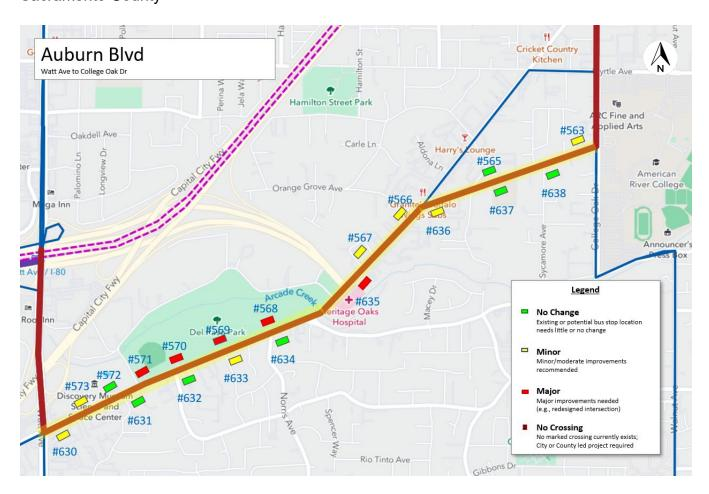
Install new bench



# Corridor #08 Auburn Blvd

Watt Ave to Manzanita Ave

Jurisdiction: Sacramento County





# Corridor Length:

4 miles

## Number of Stops:

- 10 No Changes Needed
- 25 Minor/Moderate Changes Recommended
- 4 Major Changes Needed Not Currently Feasible
- 0 crossings needed

## **Total Cost:**

\$791,000	Design, project approvals
\$1,472,000	Construction
\$2,263,000	Total

Corridor Priority Score: 2.9

EB Auburn Blvd & Watt Ave (FS)

Priority: 6

Stop ID: 630
55 on, 16 off

Secure ROW at 3520 Auburn Blvd (APN 225-0010-038)
Construct new 4 x 20' concrete pad behind sidewalk
Relocate pole and sign by 40' to northeast
Install 12' shelter and electrical connection
Install new trash can



WB Auburn Blvd & Watt Ave (FS)

Priority: 4

Stop ID: 573
4 on, 15 off

Secure ROW at 3520 Auburn Blvd (APN 225-0010-038) Construct new 8 x 20' concrete pad behind sidewalk Relocate pole and sign by 20' to southwest



0 on, 0 off

#### Stop ID: 571 WB Auburn Blvd & Bridge Rd (NS) Priority: NA

Stop can be closed. Existing ridership is minimal. Prior stop at Auburn Blvd and Pasadena Ave is 550 feet east. Next stop on westbound Auburn Blvd at Annadale Ln is 570 feet west. Distance between stops if Stop 571 was removed would be 1,000 feet, which is reasonable.



WB Auburn Blvd & Pasadena Ave (FS)

Priority: NA

Stop ID: 570
4 on, 7 off

Vertical curb and/or sidewalk needed, per standard; however, ridership may not be sufficient to justify cost

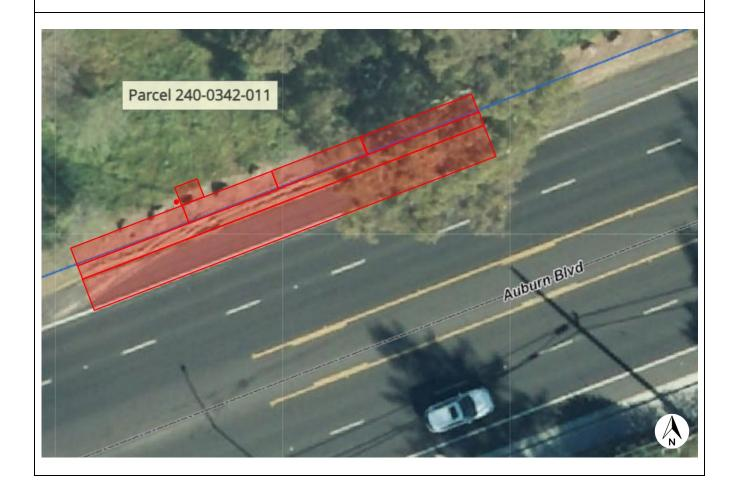


WB Auburn Blvd & Beresford Way (MB)

Priority: NA

Stop ID: 569
2 on, 1 off

Vertical curb and/or sidewalk needed, per standard; however, ridership may not be sufficient to justify cost




EB Auburn Blvd & Beresford Way (FS)

Priority: 3

Stop ID: 633
1 on, 3 off

Construct new 8 x 15' concrete pad behind vertical curb/gutter Install new pole and sign



# WB Auburn Blvd & Norris Ave (FS) Priority: 3 Stop ID: 568 8 on, 11 off

Secure ROW at 3615 Auburn Blvd (APN 240-0342-011)

Construct new 10 x 20' concrete pad for front door at curb height

Construct new 5 x 10' concrete pad for rear door at curb height

Construct new 30 x 5' connecting sidewalk to existing trail no more than 1:12 from curb height to trail height

Construct new 3 x 30' vertical curb/gutter

Repave 18 x 30' area adjacent to new curb/gutter

Relocate new pole and sign



EB Auburn Blvd & Jones Rd (FS)

Priority: NA

Stop ID: 635
4 on, 2 off

Vertical curb and/or sidewalk needed, per standard; however, ridership may not be sufficient to justify cost



Stop ID: 567 3 on, 3 off WB Auburn Blvd & Jones Rd (FS) Priority: 1 Install new sign and pole Parcel 240-0213-020

WB Auburn Blvd & Orange Grove Ave (FS)

Priority: 2

Stop ID: 566
12 on, 3 off

Secure ROW at 4421 Auburn Blvd (APN 240-0560-011) Demolish existing curb behind existing benches Rebuild 43 x 10' sidewalk




EB Orange Grove Ave & Auburn Blvd (FS)

Priority: 2

Stop ID: 636
6 on, 13 off

Secure ROW at 4420 Auburn Blvd (APN 240-0560-076) Construct new 6 x 4' concrete pad



WB Orange Grove Ave & College Oak Dr (FS)

Priority: 3

Stop ID: 563
205 on, 299 off

Install specialty shelter, approximately 15-20 feet in length, no-wall, cantilever-style canopy. Replace trash can and add digital sign.

(Example: Tolar Signa-Voyager-07)



SB College Oak Dr & Orange Grove Ave (FS)

Priority: 3

Stop ID: 665
203 on, 21 off

Secure ROW at 4635 College Oak Dr (APN 240-0142-020)

Construct new 7 x 20' concrete pad behind sidewalk

Install new 16' shelter, a bench, and a trash can on new concrete pad

Provide new electrical connection to shelter.

Install digital sign and trash can on existing shelter



NB College Oak Dr & Orange Grove Ave (FS)

Priority: 3

Stop ID: 639
167 on, 197 off

Install new 16' shelter, replacing south bench

Replace 6 x 75' sidewalks

Replace 3 x 75' rolled curb/gutter w/ new vertical curb/gutter

Repave 21 x 75' area adjacent to new curb/gutter

Install digital sign and trash can



NB College Oak Dr & Myrtle Ave (FS)

Priority: 4

Stop ID: 640
24 on, 32 off

Construct new 8 x 20' concrete pad replacing sidewalk

Replace 6 x 25' sidewalks

Replace 3 x 25' rolled curb/gutter w/ new vertical curb/gutter

Repave 16 x 25' area adjacent to new curb/gutter

Install new 12' shelter

Provide new electrical connection to shelter

Install sign on the shelter



#### SB College Oak Dr & Myrtle Ave (FS)

Priority: 4

Stop ID: 3357 38 on, 23 off

Secure ROW at 4954 Ferigo Ln (APN 228-0292-029)

Construct new 5 x 20' concrete pad behind sidewalk


Relocate pole and sign by 32' to north

Replace 7 x 90' sidewalks

Replace 3 x 90' rolled curb/gutter w/ new vertical curb/gutter

Repave 34 x 90' area adjacent to new curb/gutter

Install 12' shelter and electrical connection



NB College Oak Dr & Auburn Blvd (NS)

Priority: 0

Stop ID: 641
7 on, 17 off

Rebuild sidewalks to be 8' wide for 70'
Replace 3 x 70' rolled curb/gutter w/ new vertical curb/gutter
Repave 30 x 70' area adjacent to new curb/gutter



SB College Oak Dr & Auburn Blvd (FS)

Priority: NA

Stop ID: 3356
11 on, 7 off

Vertical curb and/or sidewalk needed, per standard



WB Auburn Blvd & Madison Ave (FS)

Priority: 3

Stop ID: 3355
53 on, 21 off

Secure ROW at 5038 Madison Ave (APN 228-0221-001)

Construct new 4 x 20' concrete pad behind sidewalk

Remove existing bench

Install 12' shelter, digital sign, and trash can

Provide electrical connection to shelter



EB Auburn Blvd & Madison Ave (FS)

Priority: 4

Stop ID: 642
36 on, 56 off

Secure ROW at 5080 Madison Ave (APN 230-0442-023)

Construct new 5 x 20' concrete pad behind sidewalk

Replace 5 x 65' sidewalks

Replace 3 x 65' rolled curb/gutter w/ new vertical curb/gutter

Repave 30 x 65' area adjacent to new curb/gutter

Install new 12' shelter and digital sign

Provide electrical connection to shelter



WB Auburn Blvd & Walnut Ave (NS)

Priority: 1

Stop ID: New

Secure ROW at 5119 Auburn Blvd (APN 230-0051-017)
Construct new 4 x 10' concrete pad behind sidewalk
Install new sign and pole
Install bench



WB Auburn Blvd & Kohler Rd (NS)

Priority: 3

Stop ID: 643
10 on, 10 off

Secure ROW at 5210 Auburn Blvd (APN 230-0052-043) Construct new 4 x 12' concrete pad behind sidewalk Install bench




WB Auburn Blvd & Kohler Rd (NS)

Priority: 3

Stop ID: 3354
12 on, 11 off

Secure ROW at 5201 Auburn Blvd (APN 230-0012-031) Construct new 4 x 12' concrete pad behind sidewalk Relocate sign to existing pole, approx. 150' north Install bench




WB Auburn Blvd & Hemlock St (NS)

Priority: 2

Stop ID: 3353
15 on, 15 off

Secure ROW at 5301 Auburn Blvd (APN 230-0013-005) Construct new 4 x 16' concrete pad behind sidewalk Reinstall existing bench on new pad



EB Auburn Blvd & Garfield Ave (FS)

Priority: 3


Stop ID: 646
16 on, 12 off

Secure ROW at 5301 Auburn Blvd (APN 230-0013-005) Construct new 4 x 20' concrete pad behind sidewalk Relocate sign and pole by 50' to northeast Install bench



WB Auburn Blvd & Rosebud Ln Priority: 2 Stop ID: 3351 2 on, 4 off

Secure ROW at 5631 Auburn Blvd (APN 220-0171-039) Construct new 4 x 16' concrete pad behind sidewalk Relocate pole and sign by 36' to southwest



EB Auburn Blvd & Garfield Ave Priority: 2 Stop ID: 647 3 on, 4 off

Secure ROW at 5748 Auburn Blvd (APN 220-0172-013) Construct new 4 x 16' concrete pad behind sidewalk Relocate sign and pole by 66' to northeast



WB Auburn Blvd & Manzanita Ave Priority: 4 Stop ID: 3350 24 on, 13 off

Secure ROW at 5847 Auburn Blvd (APN 220-0161-034) Construct new 4 x 20' concrete pad behind sidewalk Install 8' shelter and electrical connection



EB Auburn Blvd & Manzanita Ave (FS)

Priority: 2

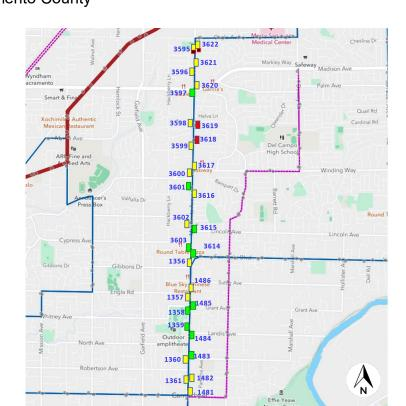
Stop ID: 648
22 on, 32 off

Secure ROW at 5910 Auburn Blvd (APN 229-0050-056) Construct new 4 x 20' concrete pad behind sidewalk Install new 8' shelter and electrical connection



# Corridor #09 Manzanita Ave, Fair Oaks Blvd Coyle Ave to El Camino Ave

Jurisdiction: Sacramento County





## Corridor Length:

3.5 miles

### Number of Stops:

10 - No Changes Needed

17 - Minor/Moderate Changes Recommended

2 - Major Changes Needed - Not Currently Feasible

2 - crossings needed

#### **Total Cost:**

\$681,500	Design, project approvals
\$1,284,000	Construction
\$1,965,500	Total

# Priority: 2.8

NB Manzanita Ave & Maleville Ave (FS)

Priority: 3

Stop ID: 3622
1 on, 2 off

Remove landscaping Construct 8 x 64' concrete pad on island Consider new crossing (out of scope)



SB Manzanita Ave & Nonnie Ave (FS)

Priority: 3

Stop ID: 3595
2 on, 2 off

Construct 4 x 40' concrete pad on island Construct 8 x 10' concrete pad by intersection Consider new crossing (out of scope)



NB Manzanita Ave & Ellerslee Dr (NS)

Priority: 2

Stop ID: 3621 3 on, 3 off

Secure ROW at 5318 MANZANITA AVE (APN 232-0074-007)

Remove landscaping

Construct 4 x 16' concrete pad behind existing sidewalk

Replace 100' of rolled curb and gutter w/ vertical curb and reinforced gutter Rebuild 6 x 100' of level sidewalk



E-173 Appendix E

SB Manzanita Ave & Peppermill Ct (MB)

Priority: 2

Stop ID: 3596
5 on, 4 off

Secure ROW at SHADOW CREEK DR (APN 230-0610-016)



NB Manzanita Ave & Madison Ave (MB)

Priority: 4


Stop ID: 3620
5 on, 23 off

Relocate stop 125' North

Secure ROW at 5228 MANZANITA AVE (APN 236-0100-016)

Construct 4 x 16' concrete pad behind existing sidewalk

Install new sign, relocate bench



SB Manzanita Ave & Muldrow Rd (MB)

Priority: 1

Stop ID: 3598
3 on, 0 off

Secure ROW at 5868 ESRIG WAY (APN 230-0623-031)

Construct 4 x 16' concrete pad behind existing sidewalk

Relocate bench onto pad

Replace 100' of rolled curb and gutter w/ vertical curb and reinforced gutter

Rebuild 4 x 100' of level sidewalk

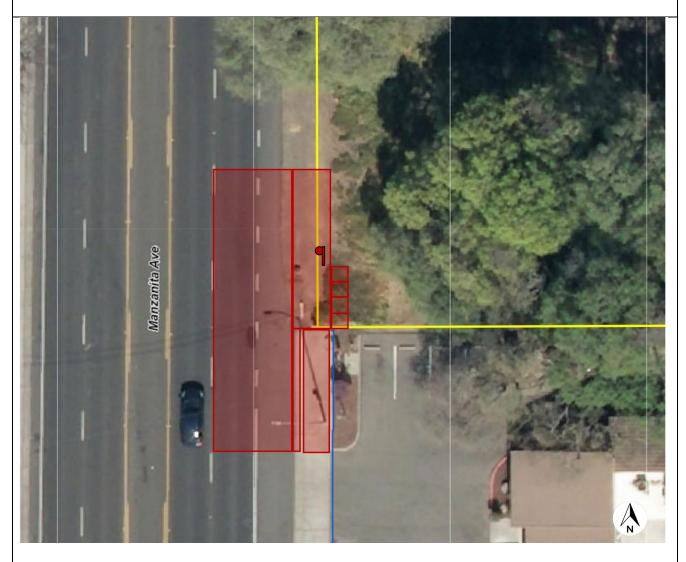


NB Manzanita Ave & Muldrow Rd (MB)

Priority: NA

Stop ID: 3619 2 on, 5 off

8-foot sidewalk or landing needed, per standard; however, acquisition of necessary space appears infeasible Vertical curb and/or sidewalk needed, per standard; however, ridership may not be sufficient to justify cost



NB Manzanita Ave & Bourbon Dr (FS)

Priority: NA

Stop ID: 3618 4 on, 6 off

Vertical curb and/or sidewalk needed, per standard; however, ridership may not be sufficient to justify cost



SB Manzanita Ave & Verde Cruz Way (MB)

Priority: 2

Stop ID: 3599
10 on, 4 off

Secure ROW at 4849 MANZANITA AVE (APN 230-0120-026)

Construct 4 x 16' concrete pad behind existing sidewalk

Build erosion wall

Replace 100' of rolled curb and gutter w/ vertical curb and reinforced gutter

Rebuild 6 x 100' of level sidewalk



NB Manzanita Ave & Winding Way (MB)

Priority: 2

Stop ID: 3617
10 on, 24 off

Secure ROW at 4750 MANZANITA AVE (APN 236-0070-016)

Remove landscaping

Construct 4 x 16' concrete pad behind existing sidewalk

Replace 70' of rolled curb and gutter w/ vertical curb and reinforced gutter

Rebuild 4 x 70' of level sidewalk



SB Manzanita Ave & Winding Way (FS)

Priority: 5

Stop ID: 3600
25 on, 8 off

Relocate stop 120' south

Secure ROW at 4615 MANZANITA AVE (APN 230-0135-017)

Remove landscaping


Remove bench

Construct 4 x 16' concrete pad behind existing sidewalk

Construct 8' shelter on north pad

Provide electrical connection to new shelter

Install new bench



Stop ID: 3602 SB Manzanita Ave & Locust Ave (MB) Priority: 2 9 on, 1 off

Secure ROW at 4243 MANZANITA AVE (APN 230-0710-003)
Construct 4 x 16' concrete pad behind existing sidewalk
Replace 100' of rolled curb and gutter w/ vertical curb and reinforced gutter

Rebuild 4 x 100' of level sidewalk



E-182 Appendix E

NB Manzanita Ave & Jan Dr (MB)

Priority: 2


Stop ID: 3616
2 on, 6 off

Secure ROW at 4450 MANZANITA AVE (APN 245-0011-020)

Construct 4 x 16' concrete pad behind existing sidewalk

Construct concrete curb around pad

Relocate bench



SB Fair Oaks Blvd & Gibbons Dr (MB)

Priority: 5

Stop ID: 1356
45 on, 18 off

Relocate stop 80' south

Secure ROW at 7411 FAIR OAKS BLVD (APN 258-0310-035)

Construct 4 x 20' concrete pad behind existing sidewalk

Construct 12' shelter

Provide electrical connection to new shelter

Relocate/remove sign and bench

Add digital sign

Relocate garbage can onto pad

Install new bench



NB Fair Oaks Blvd & Shirley Ave (FS)

Priority: 4

Stop ID: 1486 22 on, 43 off

Secure ROW at 7220 FAIR OAKS BLVD (APN 260-0091-038)

Remove landscaping


Construct 4 x 16' concrete pad behind existing sidewalk

Construct 8' shelter

Provide electrical connection to new shelter

Relocate/remove sign and bench

Install new bench



SB Fair Oaks Blvd & Engle Rd (FS)

Priority: 4

Stop ID: 1357 44 on, 16 off

Secure ROW at 7141 FAIR OAKS BLVD (APN 258-0180-072)

Remove landscaping

Construct 4 x 20' concrete pad behind existing sidewalk

Construct 12' shelter

Provide electrical connection to new shelter

Remove sign and bench

Install new bench Install digital sign



SB Fair Oaks Blvd & Robertson Ave (FS)

Priority: 2

Stop ID: 1361
22 on, 21 off

Construct 8' shelter
Provide electrical connection to new shelter
Install new bench



NB Fair Oaks Blvd & Robertson Ave (MB)

Priority: 2

Stop ID: 1482
1 on, 0 off

Secure ROW at 6526 FAIR OAKS BLVD (APN 273-0060-035)

Remove landscaping

Expand 5 x 12' concrete pad behind existing sidewalk

Install new bench and new ped-scale lighting

Replace 55' of rolled curb and gutter w/ vertical curb and reinforced gutter

Rebuild 6 x 55' of level sidewalk



NB Fair Oaks Blvd & Palm Dr (FS)

Priority: 2

Stop ID: 1481
50 on, 52 off

Construct 12' shelter

Provide electrical connection to new shelter

Relocate/remove sign and bench

Install new bench and new ped-scale lighting

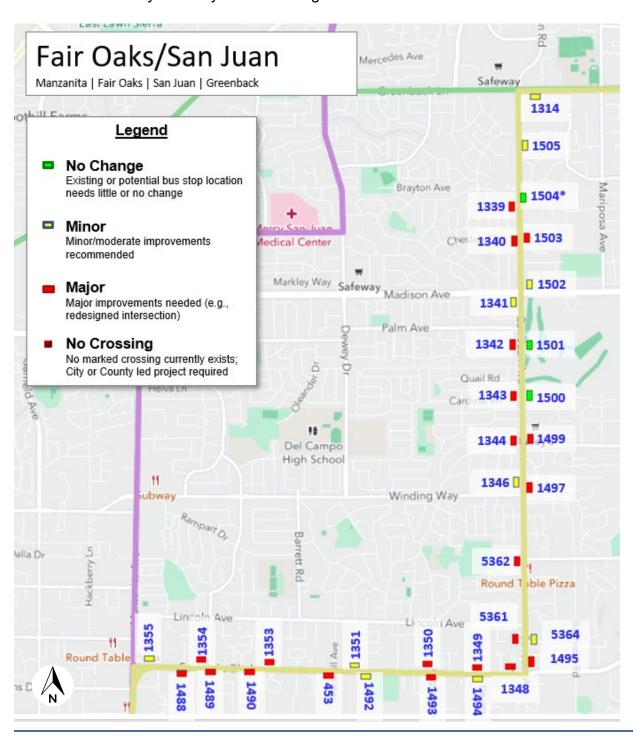
Add digital sign



# Corridor #10 Fair Oaks Blvd, San Juan Ave Manzanita Ave to Greenback Ln

#### Jurisdiction:

Sacramento County and City of Citrus Heights



## Corridor Length:

5 miles

## Number of Stops:

- 3 No Changes Needed
- 8 Minor/Moderate Changes Recommended
- 21 Major Changes Needed Not Currently Feasible
- 0 crossings needed

### Total Cost:

\$244,000	Design, project approvals
\$357,000	Construction
\$601,000	Total

### Notes:

San Juan Ave north of Chesline is being improved by the City of Citrus Heights, separate from this plan, but in cooperation with SacRT. San Juan Ave north of Madison Ave is in the City of Citrus Heights.


Corridor Priority Score: 3.3

EB Fair Oaks Blvd & Wayside Ln (MB)

Priority: NA

Stop ID: 1488
11 on, 20 off

Vertical curb and/or sidewalk needed, per standard



WB Fair Oaks Blvd & Wayside Ln (FS)

Priority: 3

Stop ID: 1355 8 on, 7 off

Secure ROW at 4010 Manzanita Ave (APN 245-0180-049)
Construct new 4 x 16' concrete pad behind sidewalk
Relocate bench to pad
Install trash can



WB Fair Oaks Blvd & California Ave
Priority: NA
Stop ID: 1354
6 on, 3 off

Vertical curb and/or sidewalk needed, per standard



EB Fair Oaks Blvd & California Ave (MB)

Priority: NA

Stop ID: 1489
4 on, 5 off

Vertical curb and/or sidewalk needed, per standard, however, ridership may not be sufficient to justify cost 8-foot sidewalk or landing needed, per standard; however, acquisition of necessary space appears infeasible

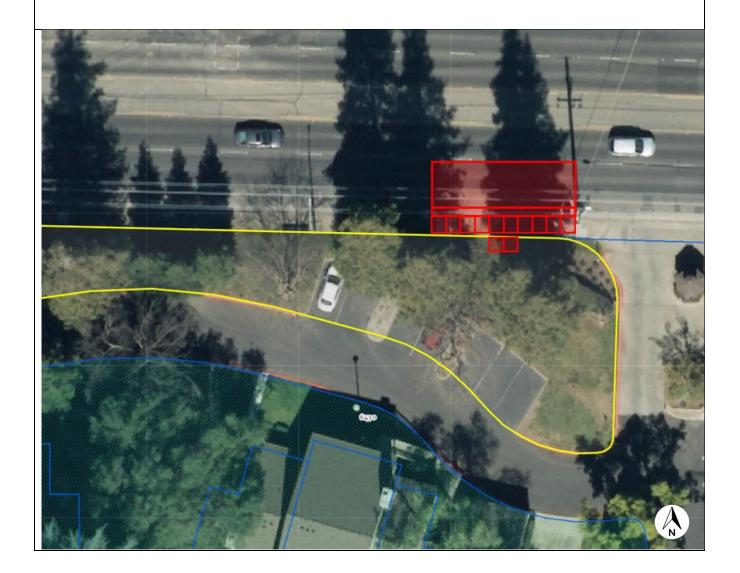


EB Fair Oaks Blvd & Queenston Ct (MB)

Priority: NA

Stop ID: 1490
1 on, 9 off

Vertical curb and/or sidewalk needed, per standard, however, ridership may not be sufficient to justify cost 8-foot sidewalk or landing needed, per standard



WB Fair Oaks Blvd & Miles Lane (FS)

Priority: NA

Stop ID: 1353
11 on, 1 off

Vertical curb and/or sidewalk needed, per standard



EB Fair Oaks Blvd & Marshall Ave (MB)

Priority: NA

Stop ID: 453
4 on, 5 off

Vertical curb and/or sidewalk needed, per standard, however, ridership may not be sufficient to justify cost



Stop ID: 1351

28 on, 6 off


WB Fair Oaks Blvd & Marshall Ave (NS) Priority: 6

Move stop approximately 160' east Secure ROW at 8301 Fair Oaks Blvd (APN 245-0251-014)

Construct new 2 x 16' concrete pad in front of existing retaining wall

Install 12' shelter

Build new pole



EB Fair Oaks Blvd & Champlain Ln (MB)

Priority: 3

Stop ID: 1492
4 on, 5 off

Secure ROW at 8341 Fair Oaks Blvd (APN 260-0410-023) Construct new 4 x 16' shelter pad behind sidewalk



WB Fair Oaks Blvd & Hollister Ave (FS)

Priority: NA

Stop ID: 1350
6 on, 6 off

Vertical curb and/or sidewalk needed, per standard



EB Fair Oaks Blvd & Hollister Ave (FS)

Priority: NA

Stop ID: 1493
6 on, 8 off

Vertical curb and/or sidewalk needed, per standard, however, ridership may not be sufficient to justify cost



WB Fair Oaks Blvd & Grover Ln Priority: NA Stop ID: 1349 2 on, 1 off

Vertical curb and/or sidewalk needed, per standard, however, ridership may not be sufficient to justify cost



EB Fair Oaks Blvd & Dell Rd (NS)

Priority: 1

Stop ID: 1494
1 on, 2 off

Secure ROW at 8834 Fair Oaks Blvd (APN 260-0063-058)

Construct new 4 x 16' concrete pad behind sidewalk with 24' linear feet of retaining walls




WB Fair Oaks Blvd & San Juan Ave (FS)

Priority: NA

Stop ID: 1348
7 on, 0 off

Vertical curb and/or sidewalk needed, per standard

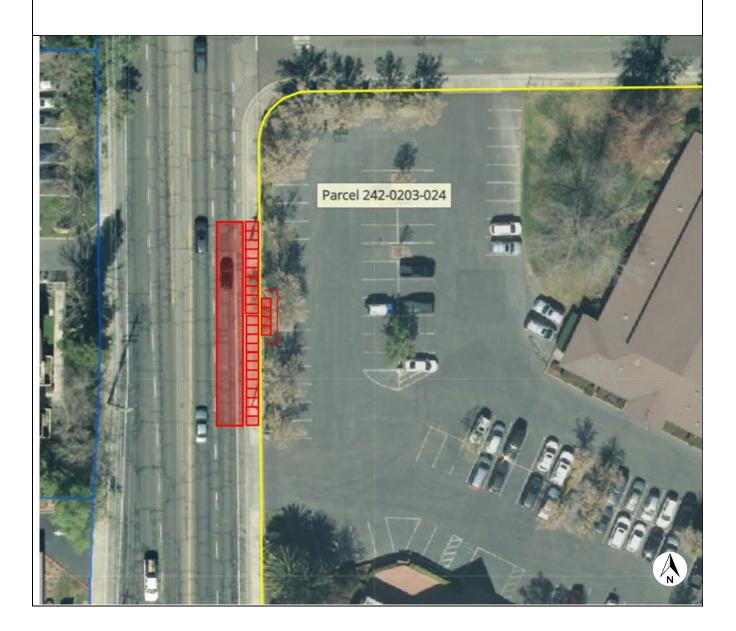


NB San Juan Ave & Fair Oaks Blvd (MB)

Priority: NA

Stop ID: 1495
4 on, 8 off

Vertical curb and/or sidewalk needed, per standard



SB San Juan Ave & Lincoln Ave (MB)

**Priority: NA** 

Stop ID: 5361 0 on, 0 off

Vertical curb and/or sidewalk needed, per standard, however, ridership may not be sufficient to justify cost 8-foot sidewalk or landing needed, per standard; however, acquisition of necessary space appears infeasible



NB San Juan Ave & Santa Susanna Wy (FS)

Priority: 2

Stop ID: 5364
0 on, 1 off


Move stop approx. 20' north of parking lot entrance

Build new pole

Secure ROW at 4155 San Juan Ave (APN 242-0310-021)

Remove segment of planter

Construct new 4 x 8' bench pad behind sidewalk



SB San Juan Ave & Winding Way 2-S (FS)

Priority: NA

Stop ID: 5362
12 on, 6 off

Vertical curb and/or sidewalk needed, per standard

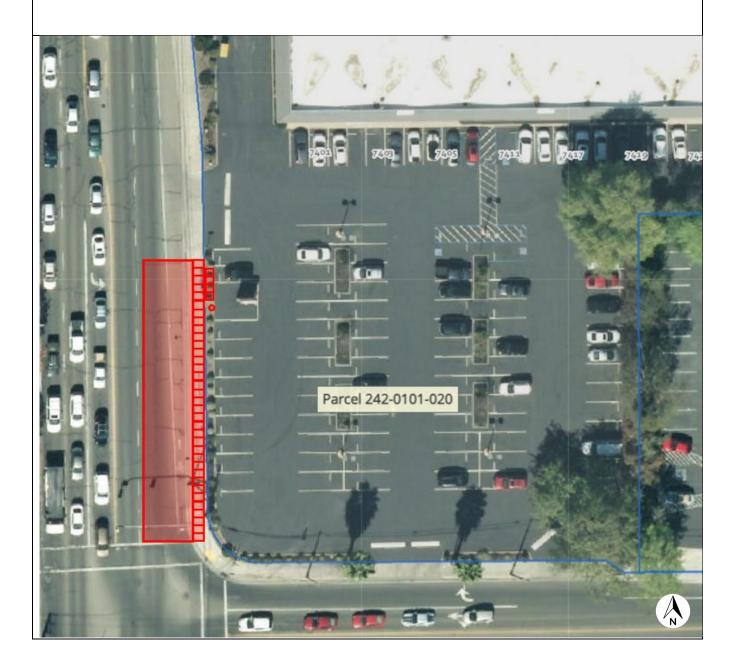


NB San Juan Ave & Winding Way (FS)

Priority: NA

Stop ID: 1497
6 on, 8 off

Vertical curb and/or sidewalk needed, per standard



SB San Juan Ave & Heather Rd (MB)

Priority: 2

Stop ID: 1346
2 on, 3 off

Secure ROW at 4721 Isabella Ave San Juan Avenue Alley (APN 239-0184-005) Construct 4 x 16' concrete pad behind existing sidewalk Install new pole




NB San Juan Ave & Sunset Ave (FS)

Priority: NA

Stop ID: 1499
7 on, 11 off

Vertical curb and/or sidewalk needed, per standard 8-foot sidewalk or landing needed, per standard



SB San Juan Ave & Sunset Ave (MB)

Priority: NA

Stop ID: 1344
9 on, 6 off

Vertical curb and/or sidewalk needed, per standard



SB San Juan Ave & Pheasant Rd (FS)

Priority: NA

Stop ID: 1343
4 on, 4 off

Vertical curb and/or sidewalk needed, per standard, however, ridership may not be sufficient to justify cost 8-foot sidewalk or landing needed, per standard; however, acquisition of necessary space appears infeasible



SB San Juan Ave & Gail Way (NS)

Priority: NA

Stop ID: 1342
4 on, 2 off

Vertical curb and/or sidewalk needed, per standard, however, ridership may not be sufficient to justify cost 8-foot sidewalk or landing needed, per standard; however, acquisition of necessary space appears infeasible




SB San Juan Ave & Madison Ave (FS)

Priority: 4

Stop ID: 1341
11 on, 7 off

Relocate stop approx. 60' north.
Secure ROW at 5357 San Juan Ave (APN 239-0040-007)
Construct new 4 x 16' concrete pad behind sidewalk
Install new pole



NB San Juan Ave & Madison Ave (FS)

Priority: 4

Stop ID: 1502
6 on, 13 off

Secure ROW at 5440 San Juan Ave (APN 233-0081-022) Regrade and remove portion of planter Construct new 4 x 16' concrete pad with curb boundary



SB San Juan Ave & Chesline Dr (FS)	Priority: NA	Stop ID: 1340 4 on, 2 off
This segment being improved by City of Citrus Heights		

NB San Juan Ave & Willow Creek Dr (FS)	Priority: NA	Stop ID: 1503 1 on, 2 off
This segment being improved by City of Citrus Heights		

SB San Juan Ave & Spicer Dr (FS)	Priority: NA	Stop ID: 1339 2 on, 0 off
This segment being improved by City of Citrus Heights		

NB San Juan Ave & Northlea Way (FS)	Priority: 5	Stop ID: 1505 0 on, 4 off
This segment being improved by City of Citrus Heights		

EB Greenback Ln & San Juan Ave (FS)

Priority: 5

Stop ID: 1314
28 on, 68 off

Secure ROW at 7400 Greenback Ln (APN 243-0090-014)

Construct new 4 x 16' concrete pad behind sidewalk

Remove existing bench and install 16' shelter with bench

Install electrical hookup

Rebuild approx. 6 x 100' sidewalk

Replace 100' of rolled curb with reinforced vertical curb

Repave approximately 15' x 100' of roadway from gutter to first lane line

Restripe approximately 100' of roadway

