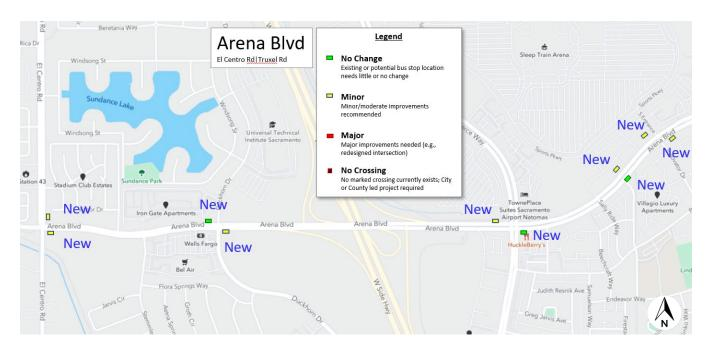
# Corridor #21 Arena Blvd

El Centro Rd to Truxel Rd

#### Jurisdiction:

City of Sacramento



# Corridor Length:

5 miles

### Number of Stops:

- 3 No Changes Needed
- 7 Minor/Moderate Changes Recommended
- 0 Major Changes Needed Not Currently Feasible
- 0 crossings needed

#### **Total Cost:**

\$120,500	Design, project approvals
\$144,000	Construction
\$264,500	Total

Corridor Priority Score: 0.9


Notes:

Currently this corridor has no regular fixed-route bus service. However, a need for service on this corridor is anticipated due to recent and upcoming developments in and around the area and its status as a major arterial corridor.

Note that the priority scoring system in the Bus Stop Improvement Plan scores a corridor lower when service is not yet active.

EB Arena Blvd & Innovator Dr (FS) Priority: 1 Stop ID: New

Secure ROW at 4100 Innovator Dr (APN 225-2970-008) Construct additional 4' x 16' pad behind sidewalk Install new sign and pole Install pedestrian scale lighting



WB Arena Blvd & Innovator Dr (FS) Priority: 1 Stop ID: New

Secure ROW at 2201 Arena Blvd (APN 225-0070-138)

Construct 8 x 6' level pad in planter strip at front door Demolish and rebuild sidewalk adjacent to new front door pad at curb height


Demolish and rebuild adjacent sidewalk panels as ramps no more than 1:12 from curb height to sidewalk height

Construct 10 x 6' rear door pad as ramp from curb height to sidewalk height Install new sign and pole



WB Arena Blvd & Sally Ride Way (FS) Priority: 1 Stop ID: New

Secure ROW at 2549 Arena Blvd (APN 225-2950-007)
Construct additional 4' x 16' pad behind sidewalk
Install new sign and pole
Install new pedestrian crossing and two curb cuts



WB Arena Blvd & E Commerce Way (FS) Priority: 1 Stop ID: New

Secure ROW at 4151 E Commerce Way (APN 225-0310-043)

Construct 8 x 6' level pad in planter strip at front door


Demolish and rebuild sidewalk adjacent to new front door pad at curb height

Demolish and rebuild adjacent sidewalk panels as ramps no more than 1:12 from curb height to sidewalk height

Construct 10 x 6' rear door pad as ramp from curb height to sidewalk height

Install new sign and pole

Install pedestrian scale lighting



EB Arena Blvd & Duckhorn Dr (NS) Priority: 0 Stop ID: New

Secure ROW at 3200 Arena Blvd (APN 225-2040-002) Construct additional 4' x 16' pad behind sidewalk Install new sign and pole



EB Arena Blvd & El Centro Rd (FS)

Construct additional 7' x 16' pad in front of sidewalk Install new sign and pole Install pedestrian scale lighting and electrical hookup

Arena Blvd

NB El Centro Rd & Arena Blvd (FS)

Priority: 1

Stop ID: New

Secure ROW at 4200 El Centro Rd (APN 225-0310-011) Construct additional 4' x 16' pad behind sidewalk Install new sign and pole

Install pedestrian scale lighting and electrical hookup



## Corridor #22

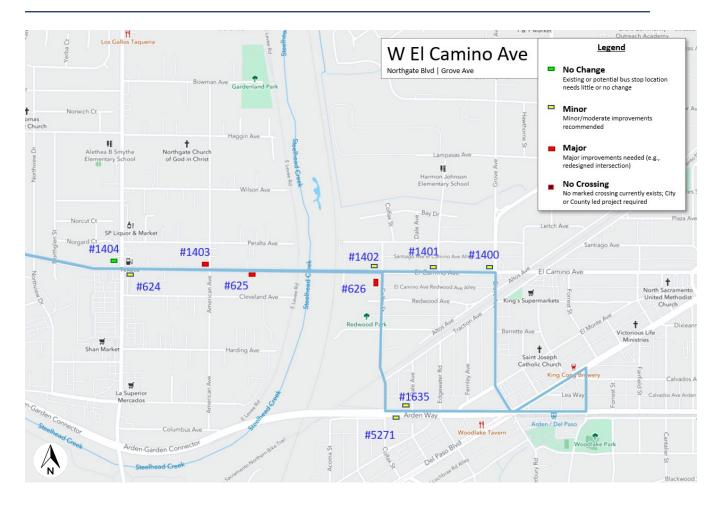
### **West El Camino Ave**

Interstate 5 to Arden/Del Paso Station (via Route 88)

### Jurisdiction:

# City of Sacramento





### Corridor Length:

2.8 miles

### Number of Stops:

- 4 No Changes Needed
- 13 Minor/Moderate Changes Recommended
- 10 Major Changes Needed Not Currently Feasible
- 0 crossings needed

### **Total Cost:**

\$342,000	Design, project approvals
\$642,000	Construction
\$984,000	Total

Notes:

Corridor Priority Score: 3.5

Stop ID: 1413 14 on, 6 off WB W El Camino Ave & Capitol Oaks Dr (MB) Priority: 1 Install pedestrian scale lighting

Stop ID: 615 2 on, 18 off EB W El Camino Ave & Capitol Oaks Dr (MB) Priority: 1 Install pedestrian scale lighting

EB W El Camino Ave & Azevedo Dr (FS)

Priority: 3

Stop ID: 616 7 on, 10 off

Secure ROW at 2000 W El Camino Ave (APN 274-0042-031) Construct 4 x 16' concrete pad behind sidewalk Install pedestrian scale lighting



EB W El Camino Ave & Millcreek Dr (FS)

Priority: 1

Stop ID: 1411
7 on, 9 off

Install pedestrian scale lighting
Relocate bus stop sign and pole approx 30 feet west




WB W El Camino Ave & Millcreek Dr (FS)

Priority: 1

Stop ID: 617
11 on, 17 off

Install pedestrian scale lighting
Relocate bus stop sign and pole approx 20 feet east



WB W El Camino Ave & Stonecreek Dr (FS)

Priority: 5

Stop ID: 1409 23 on, 25 off

Secure ROW at 2645 Stonecreek Dr Unit 1 (APN 225-0960-004)
Construct a 4 x 16' concrete pad behind sidewalk
Install a new 8' transit shelter and bench
Install new digital sign




EB W El Camino Ave & Seamist Dr (FS)

Priority: 1

Stop ID: 619
16 on, 15 off

Install pedestrian scale lighting




EB W El Camino Ave & Reiner Way (FS)

Priority: NA

Stop ID: 620
5 on, 4 off

Vertical curb and/or sidewalk needed, per standard; however, ridership may not be sufficient to justify cost. 8-foot sidewalk or landing needed, per standard; however, acquisition of necessary space appears infeasible



W El Camino Ave & Erin Dr (WB)	Priority: NA	Stop ID: 1408
W Li Callillo Ave & Lilli Di (WD)	Filolity. NA	3 on, 2 off



W El Camino Ave & Dorine Way (WB)	Priority: NA	Stop ID: 1407
W El Callillo Ave & Dollie Way (Wb)	Priority. NA	3 on, 5 off



W El Camino Ave & Thelma Ave (EB)	Priority: NA	Stop ID: 621
W Li Callillo Ave & Tilellia Ave (LD)	Filolity. NA	7 on, 4 off



# WB W El Camino Ave & Normington Dr (MB)

Priority: 5

Stop ID: 1406 7 on, 1 off

Relocate stop approx. 600 feet west
Secure ROW at 937 W El Camino Ave (APN 274-0110-016)
Construct 4 x 16' concrete pad behind sidewalk
Install pedestrian scale lighting
Install new sign and pole



EB W El Camino Ave & Norbert Way (FS)	Priority: NA	Stop ID: 622
LD W LI Callillo Ave & Norbert Way (1 3)	Filolity. NA	1 on, 5 off



WB W El Camino Ave & Northview Dr (FS)

Priority: NA

Stop ID: 1405
12 on, 6 off

Relocate stop approx. 300' west along W El Camino Ave

Vertical curb and/or sidewalk needed, per standard; however, ridership may not be sufficient to justify cost. 8-foot sidewalk or landing needed, per standard; however, acquisition of necessary space appears infeasible



EB W El Camino Ave & Northview Dr (FS)

Priority: NA

Stop ID: 623
6 on, 15 off


Vertical curb and/or sidewalk needed, per standard; however, ridership may not be sufficient to justify cost. 8-foot sidewalk or landing needed, per standard; however, acquisition of necessary space appears infeasible



WB W El Camino Ave & Northgate Blvd (FS) Priority: 7

Stop ID: 1404 29 on, 14 off

Replace 3 x 30' rolled curb/gutter w/ new vertical curb/gutter Repave 15 x 30' area adjacent to new curb/gutter Rebuild 5 x 30' level sidewalk Install new digital sign



EB W El Camino Ave & Northgate Blvd (FS)

Priority: 5

Stop ID: 624
27 on, 27 off

Secure ROW at 2450 Northgate Blvd (APN 274-0131-030)

Expand existing concrete pad to 16' wide

Install new 8' transit shelter and bench

Replace 3 x 100' rolled curb/gutter w/ new vertical curb/gutter

Repave 16 x 100' area adjacent to new curb/gutter

Rebuild 5 x 100' level sidewalk

Install new digital sign



WB W El Camino Ave & American Ave (FS)

Priority: NA

Stop ID: 1403
5 on, 8 off

Vertical curb and/or sidewalk needed, per standard; however, ridership may not be sufficient to justify cost. 8-foot sidewalk or landing needed, per standard; however, acquisition of necessary space appears infeasible



EB W El Camino Ave & American Ave (MB)

Priority: NA

Stop ID: 625
7 on, 2 off

Vertical curb and/or sidewalk needed, per standard; however, ridership may not be sufficient to justify cost. 8-foot sidewalk or landing needed, per standard; however, acquisition of necessary space appears infeasible



Stop ID: 1402

1 on, 1 off

# SB Colfax St & El Camino Ave (FS) Priority: 4

Construct 8 x 8' concrete pad in front of sidewalk at front door loading area

Demolish and rebuild sidewalk adjacent to new front door pad at curb height

Demolish and rebuild adjacent sidewalk panels as ramps no more than 1:12 from curb height to sidewalk height

Construct 10 x 8' rear door pad as ramp from curb height to sidewalk height

Replace 3 x 75' rolled curb/gutter w/ new vertical curb/gutter

Repave 15 x 75' area adjacent to new curb/gutter

Relocate existing sign and pole



EB El Camino Ave & Colfax St (FS)

Priority: NA

Stop ID: 626
1 on, 5 off

Vertical curb and/or sidewalk needed, per standard; however, ridership may not be sufficient to justify cost. 8-foot sidewalk or landing needed, per standard; however, acquisition of necessary space appears infeasible



### WB El Camino Ave & Edgewater Rd (FS)

Priority: 4

Stop ID: 1401 1 on, 1 off

Construct 8 x 8' concrete pad in front of sidewalk at front door loading area

Demolish and rebuild sidewalk adjacent to new front door pad at curb height

Demolish and rebuild adjacent sidewalk panels as ramps no more than 1:12 from curb height to sidewalk height

Construct 10 x 8' concrete pad in front of sidewalk at rear door loading area

Replace 3 x 40' rolled curb/gutter w/ new vertical curb/gutter

Repave 15 x 40' area adjacent to new curb/gutter



### WB El Camino Ave & Grove Ave (FS)

Priority: 4

Stop ID: 1400 7 on, 1 off

Construct 4 x 8' concrete pad in front of sidewalk at front door loading area

Demolish and rebuild sidewalk adjacent to new front door pad at curb height

Demolish and rebuild adjacent sidewalk panels as ramps no more than 1:12 from curb height to sidewalk height

Install pedestrian scale lighting



EB Arden Way & Colfax St (FS) Priority: 4

Stop ID: 5271 1 on, 4 off

Construct 8 x 8' concrete pad in front of sidewalk at front door loading area

Demolish and rebuild sidewalk adjacent to new front door pad at curb height

Demolish and rebuild adjacent sidewalk panels as ramps no more than 1:12 from curb height to sidewalk height

Construct 8 x 6' rear door pad as ramp from curb height to sidewalk height Install pedestrian scale lighting



Stop ID: 1635 Priority: 4 WB Arden Way & Colfax St (FS) 1 on, 1 off

Construct 8 x 8' concrete pad in front of sidewalk at front door loading area

Demolish and rebuild sidewalk adjacent to new front door pad at curb height

Demolish and rebuild adjacent sidewalk panels as ramps no more than 1:12 from curb height to sidewalk height

Install pedestrian scale lighting



Corridor #23 **Northgate Blvd** Item removed

## Corridor #24 Silver Eagle Rd

Northgate Blvd to Norwood Ave

Jurisdiction:

City of Sacramento



### Corridor Length:

1 mile

## Number of Stops:

- 0 No Changes Needed
- 4 Minor/Moderate Changes Recommended
- 2 Major Changes Needed Not Currently Feasible
- 0 crossings needed

## Total Cost:

\$75,000	Design, project approvals
\$95,000	Construction
\$170,000	Total

Corridor Priority Score: 5.3

EB Silver Eagle Rd and Northgate Blvd (FS)	Priority: 4	Stop ID: 699 13 on, 10 off
Secure ROW at 3424 Northgate Blvd, Sacramento, CA 95834, USA (APN: 250-0160-026)		

Secure ROW at 3424 Northgate Blvd, Sacramento, CA 95834, USA (APN: 250-0160-026 Construct 4' by 16' pad in planter between Jiffy Lube driveways near existing signpost Install ped-scale lighting and bench Add electrical hookup



WB San Juan Rd at Levee (FS)

Priority: 7

Stop ID: 704
2 on, 14 off

Relocate existing stop approximately 600 feet east to 421 San Juan Rd Construct 2 x 20 foot concrete pad behind existing sidewalk Install new pole and Bus Stop sign



### EB Silver Eagle Rd and Mabel Street (FS)

Priority: 5

Stop ID: 703 7 on, 8 off

Relocate existing stop approximately 100' west (approximately 60' east of Mabel St curb return)
Rebuild and widen sidewalk for area of 8' x 32' plus two 4 x 4' transition sections to existing sidewalk
Repave approximately 15 x 32' of roadway

Install new pole, Bus Stop sign, and No Parking sign, removing parking from driveway to corner Restripe 32' of roadway that is being repaved



WB Silver Eagle Rd and Mabel Street (NS)

Priority: NA

Stop ID: 702 7 on, 13 off

8-foot sidewalk or landing needed, per standard; however, acquisition of necessary space appears infeasible




EB Silver Eagle Rd and Norwood Ave (NS)

Priority: NA

Stop ID: 700 1 on, 2 off

8-foot sidewalk or landing needed, per standard; however, acquisition of necessary space appears infeasible



WB Silver Eagle Rd and Norwood Ave (FS)

Priority: 5

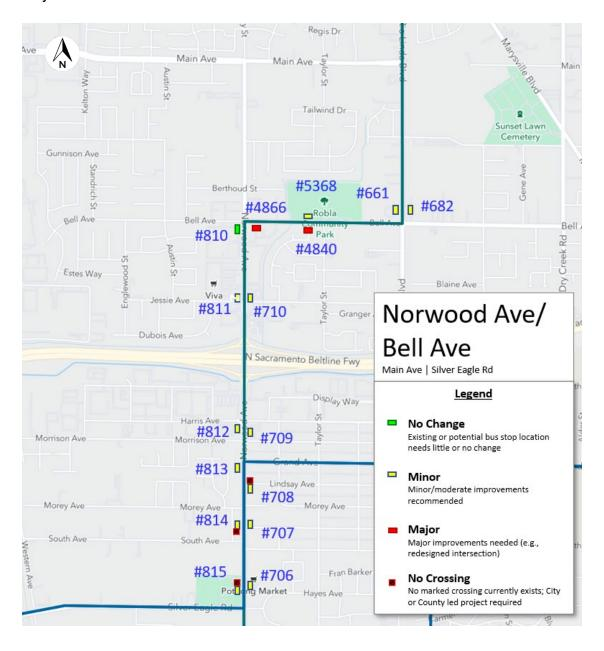
Stop ID: 701
3 on, 1 off

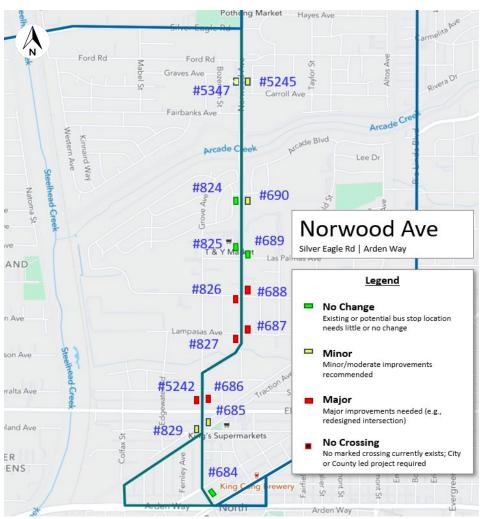
Secure ROW at 3525 Norwood Ave (APN #250-0130-055)
Construct 4' by 16' pad behind existing bench and relocate bench to pad



# Corridor #25 Norwood Ave, Bell Ave Silver Eagle Rd to Rio Linda Blvd

Jurisdiction: City of Sacramento





Corridor Length:

3 miles

### Number of Stops:

5 - No Changes Needed

18 - Minor/Moderate Changes Recommended

8 - Major Changes Needed - Not Currently Feasible

3 – crossings needed

#### **Total Cost:**

\$350,500	Design, project approvals
\$534,000	Construction
\$884,500	Total


Corridor Priority Score: 5.1

SB Rio Linda Blvd & Bell Ave (NS)

Priority: 4

Stop ID: 661
6 on, 0 off

Secure ROW at 4405 Rio Linda Blvd (APN 237-0070-013) Construct 4 x 16' concrete pad behind existing sidewalk




NB Rio Linda Blvd & Bell Ave (FS)

Priority: 5

Stop ID: 682
0 on, 10 off

Secure ROW at 4405 Rio Linda Blvd (APN 237-0070-013) Construct new 4 x 64' concrete sidewalk. Construct 4 x 16' concrete pad behind sidewalk




WB Bell Ave & Rio Linda Blvd (FS)

Priority: NA

Stop ID: 4863
1 on, 0 off

Remove stop



4 on, 1 off

WB Bell Ave & Taylor St (FS)

Stop ID: 5368

Relocate stop approx. 120 feet west

Secure ROW at 619 Bell Ave (APN 237-0070-016)

Construct 6 x 16' concrete pad in front of existing sidewalk

Demolish and rebuild sidewalk adjacent to new front door pad at curb height

Demolish and rebuild adjacent sidewalk panels as ramps no more than 1:12 from curb height to sidewalk height

Construct 8 x 6' rear door pad as ramp from curb height to sidewalk height Install new sign and pole with no parking sign



EB Bell Ave & Taylor St (NS)

Priority: NA

Stop ID: 4840
1 on, 2 off

8-foot sidewalk or landing needed, per standard; however, acquisition of necessary space appears infeasible



EB Bell Ave & Norwood Ave (FS)

Priority: NA

Stop ID: 4866
2 on, 16 off

8-foot sidewalk or landing needed, per standard; however, acquisition of necessary space appears infeasible




SB Norwood Ave & Jessie Ave (NS)

Priority: 6

Stop ID: 811 26 on, 4 off

Secure ROW at 4221 Norwood Ave (APN 237-0100-040) Construct 4 x 16' concrete pad behind sidewalk Install new 8' transit shelter and bench



NB Norwood Ave & Jessie Ave (FS)

Priority: 5

Stop ID: 710
6 on, 30 off

Secure ROW at 4200 Norwood Ave (APN 237-0100-037)


Construct 4 x 16' concrete pad behind sidewalk

Replace 3 x 100' rolled curb/gutter w/ new vertical curb/gutter

Repave 16 x 100' area adjacent to new curb/gutter

Rebuild 4 x 100' level sidewalk

Reinstall existing bench on new pad




SB Norwood Ave & Harris Ave (FS)

Priority: 2

Stop ID: 812
12 on, 6 off

Remove existing payphone




NB Norwood Ave & Morrison Ave (FS)

Priority: 4

Stop ID: 709 9 on, 7 off

Secure ROW at 400 Harris Ave (APN 250-0061-024)
Construct 4 x 16' concrete pad behind sidewalk with retaining walls

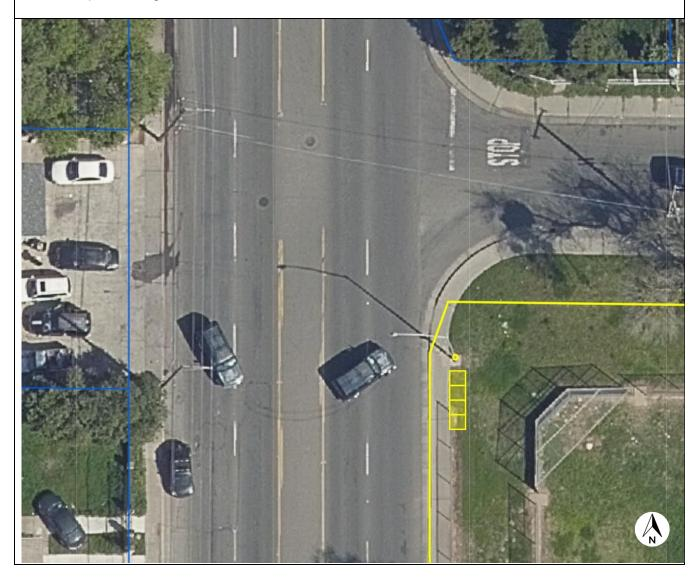


NB Norwood Ave & Lindsay Ave (FS)

Priority: 8

Stop ID: 708
25 on, 23 off

Relocate stop approx. 120 feet south
Secure ROW at 3700 Vern St (APN 250-0084-001)
Construct 4 x 16' concrete pad behind sidewalk
Install new 8' transit shelter and bench
Install new pole and sign



SB Norwood Ave & Grand Ave (FS)

Priority: 9

Stop ID: 813
23 on, 37 off

Relocate stop approx. 180 feet north
Construct 4 x 16' concrete pad behind sidewalk
Install new 8' transit shelter and bench
Install new pole and sign

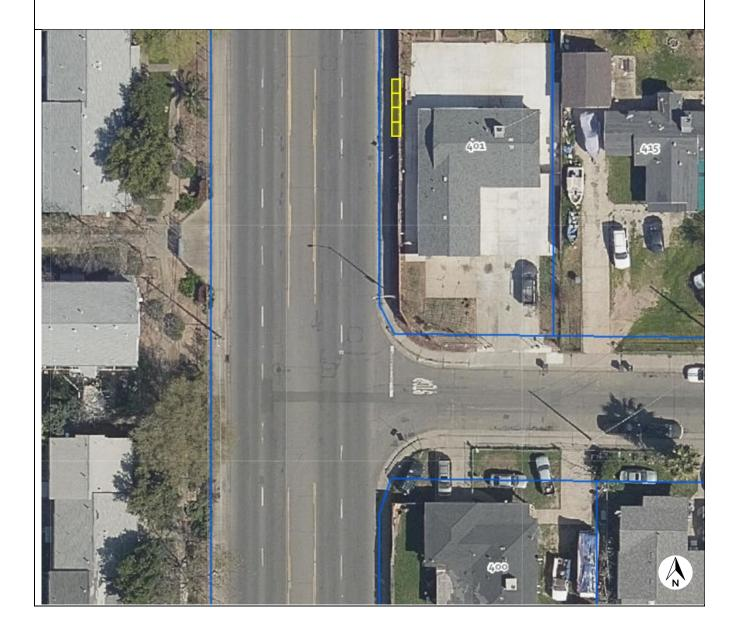


NB Norwood Ave & Kesner Ave (FS)

Priority: 3

Stop ID: 707
9 on, 8 off

Secure ROW at 401 Kesner Ave (APN 250-0101-009)
Construct 2 x 16' concrete pad behind sidewalk with retaining walls



SB Norwood Ave & Kesner Ave (NS)

Priority: 4

Stop ID: 814
7 on, 2 off

Relocate stop approx. 200 feet north Install new sign and pole Install new crossing and two curb cuts




NB Norwood Ave & Hayes Ave (FS)

Priority: 6

Stop ID: 706
18 on, 22 off

Secure ROW at 411 Hayes Ave (APN 250-0140-035)
Construct 4 x 16' concrete pad behind sidewalk with retaining curbs Install new 8' transit shelter and bench



SB Norwood Ave & Silver Eagle Rd (FS)

Priority: 6

Stop ID: 815 24 on, 20 off

Secure ROW at 3525 Norwood Ave (APN 250-0130-056)
Construct 4 x 16' concrete pad behind sidewalk with retaining walls
Install new 8' transit shelter and bench
Install new crossing and two curb cuts



SB Norwood Ave & Ford Rd (MB)

Priority: 5

Stop ID: 5347
3 on, 3 off

Construct 4 x 32' concrete pad behind sidewalk with retaining walls Reinstall transit bench



NB Norwood Ave & Carroll Ave (FS)

Priority: 4

Stop ID: 5245
2 on, 4 off

Secure ROW at (APN 250-0220-094)
Construct 4 x 16' concrete pad behind sidewalk with retaining walls
Reinstall transit bench



NB Norwood Ave & Lindley Dr (NS)

Priority: 5

Stop ID: 690
1 on, 3 off

Construct a 4 x 16' concrete pad behind sidewalk with retaining walls



NB Norwood Ave & Eleanor Ave (FS)

Priority: NA

Stop ID: 688 0 on, 3 off

8-foot sidewalk or landing needed, per standard; however, acquisition of necessary space appears infeasible Vertical curb and/or sidewalk needed, per standard; however, ridership may not be sufficient to justify cost



SB Norwood Ave & Eleanor Ave (FS)

Priority: NA

Stop ID: 826 3 on, 2 off

8-foot sidewalk or landing needed, per standard; however, acquisition of necessary space appears infeasible Vertical curb and/or sidewalk needed, per standard; however, ridership may not be sufficient to justify cost



NB Norwood Ave & Lampasas Ave (FS)

Priority: NA

Stop ID: 687 7 on, 3 off

8-foot sidewalk or landing needed, per standard; however, acquisition of necessary space appears infeasible Vertical curb and/or sidewalk needed, per standard; however, ridership may not be sufficient to justify cost



SB Norwood Ave & Lampasas Ave (FS)

Priority: NA

Stop ID: 827 1 on, 0 off

8-foot sidewalk or landing needed, per standard; however, acquisition of necessary space appears infeasible Vertical curb and/or sidewalk needed, per standard; however, ridership may not be sufficient to justify cost



SB Grove Ave & El Camino Ave (NS)

Priority: NA

Stop ID: 5242
0 on, 5 off

8-foot sidewalk or landing needed, per standard; however, acquisition of necessary space appears infeasible Vertical curb and/or sidewalk needed, per standard; however, ridership may not be sufficient to justify cost




NB Grove Ave & El Camino Ave (FS)

Priority: NA

Stop ID: 686
0 on, 0 off

Relocate stop approx. 100 feet south

8-foot sidewalk or landing needed, per standard; however, acquisition of necessary space appears infeasible Vertical curb and/or sidewalk needed, per standard; however, ridership may not be sufficient to justify cost



NB Grove Ave & Traction Ave (FS)

Priority: 5

Stop ID: 685
12 on, 6 off

Secure ROW at (APN 275-0020-002)
Construct a 4 x 16' concrete pad behind sidewalk
Reinstall existing transit bench
Install pedestrian scale lighting



SB Grove Ave & Traction Ave (FS)

Priority: 5

Stop ID: 829
0 on, 3 off

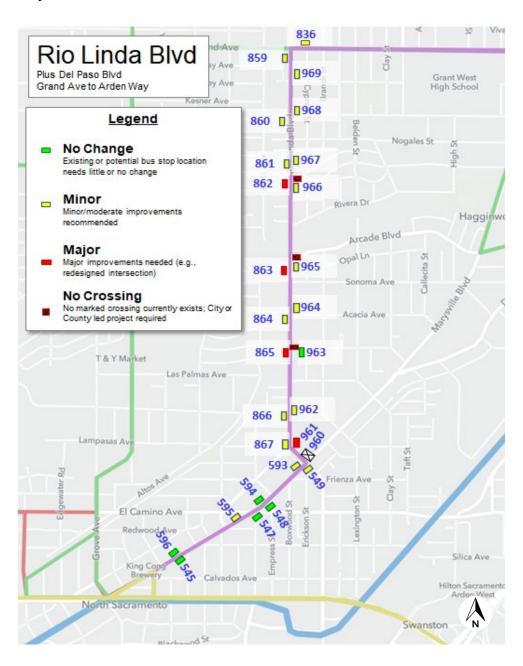
Secure ROW at (APN 275-0020-001)
Construct a 4 x 16' concrete pad behind sidewalk
Reinstall existing transit bench
Install pedestrian scale lighting



# Corridor #26 Rio Linda, Del Paso Blvd

Grand Ave to Grove Ave

Jurisdiction: City of Sacramento



Corridor Length:

1.5 miles

# Number of Stops:

8 – no changes

18 – minor/moderate improvements

1 - Major Changes Needed - Not Currently Feasible

2 – crossings needed

#### Total Cost:

\$345,500	Design, project approvals
\$487,000	Construction
\$832,500	Total

Notes:

Corridor Priority Score: 5.8

# SB Rio Linda Blvd & Grand Ave (FS)

Priority: 4

Stop ID: 859 31 on, 7 off

Install trash can

Acquire ROW at 3731 Rio Linda Blvd (APN 251-0092-003)

Extend existing pad by 6-8' to allow access around existing utility pole



# SB RIO LINDA BLVD & SOUTH AVE (FS)

Priority: 4

Stop ID: 860 4 on, 2 off

Secure ROW at 3545 Rio Linda Blvd (APN 251-0151-006) Construct new 4 x 16' concrete pad behind sidewalk Build new pole



#### SB RIO LINDA BLVD & SILVANO ST (FS)

Priority: 7

Stop ID: 861 9 on, 4 off

Relocate stop approx. 350' north to commercial property at Nogales St & Rio Linda Blvd Secure ROW at 3449 RIO LINDA BLVD (APN 251-0158-006)
Construct new 4 x 8' bench pad behind sidewalk

Instal new pole7

Install bench



#### SB RIO LINDA BLVD & FORD RD (NS)

Priority: 6

Stop ID: 862 7 on, 4 off

Relocate stop approx. 80' north to avoid conflicts with telephone pole

Secure ROW at 3371 RIO LINDA BLVD (APN 251-0241-006)

Construct new 4 x 16' concrete pad behind sidewalk

Install new pole

Reinstall fence behind pad

Consider new crossing at Carmelita Ave. and Rio Linda Blvd. or relocating bus stop (out of scope)



#### **SB RIO LINDA BLVD & ARCADE BLVD**

Priority: 5

Stop ID: 863 9 on, 9 off

Construct new 4 x 16' concrete pad behind sidewalk

Build new pole

Install electrical hookup

Install lighting (if feasible)

Consider new crossing approximately 75' north of bus stop or relocating bus stop (out of scope)



#### SB RIO LINDA BLVD & ACACIA AVE (FS)

Priority: 7

Stop ID: 864 10 on, 19 off

Relocate stop approx. 200' south to far side of intersection Secure ROW at 3021 RIO LINDA BLVD (APN 265-0071-007) Construct new 4 x 16' concrete pad behind sidewalk Build new pole Install bench Install electrical hookup Install pedestrian lighting



#### SB RIO LINDA BLVD & ALAMOS AVE (FS)

Priority: 4

Stop ID: 865 3 on, 6 off

Secure ROW at 2900 Rio Linda Blvd (APN 265-0111-010) Construct new 4 x 16' concrete pad behind sidewalk Build new pole

Consider new crossing or relocating bus stop (out of scope)



SB RIO LINDA BLVD & ELEANOR AVE (FS)

**Priority: 8** 

Stop ID: 866 23 on, 27 off

Relocate stop approximately 125 feet south to apartment building landscaping Secure ROW at 2671 RIO LINDA BLVD (APN 265-0241-029)

Construct new 4 x 16' concrete pad behind sidewalk

Install 16' shelter

Install electrical hookup




SB DEL PASO BLVD & LAMPASAS AVE (FS)

Priority: 6

Stop ID: 593
8 on, 12 off

Pave over planter (approx. 6 x 16')
Install bench



NB DEL PASO BLVD & BOXWOOD ST

Priority: 7

Stop ID: 549 7 on, 3 off

Relocate stop approximately 130 feet southwest

Install new bench

Install new pole and bus stop sign

Remove approximately 100 feet of street parking (i.e., four spaces)



WB LAMPASAS AVE & DEL PASO BLVD (FS)

Priority: n/a

Stop ID: 960 8 on, 11 off

Close stop and combine with Stop #961 Rio Linda Blvd & Lampasas Ave at new location halfway between



#### **NB RIO LINDA BLVD & LAMPASAS AVE**

Priority: 7

Stop ID: 961 10 on, 4 off

Relocate existing bus stop approximately 100 feet southeast to vacant planter

Secure ROW at 2600 RIO LINDA BLVD (APN 265-0242-027)

Construct new 4 x 20' concrete pad behind sidewalk

Install new pole and Bus Stop sign

Rebuild approximately 4 x 60' sidewalk

Replace approximate 60 feet of rolled curb with reinforced vertical curb

Repave approximately 20 x 60 feet of roadway from gutter to center line

Restripe approximately 60 feet of roadway



### NB RIO LINDA BLVD & ELEANOR AVE (FS)

**Priority: 6** 

Stop ID: 962 19 on, 18 off

Relocate bus stop approximately 100 feet north, in front of multi-family housing

Secure ROW and rebuild fence as needed to add 6 x 20 concrete pad behind sidewalk

Remove approximately 50 feet of street parking (i.e., two spaces) between driveways and in front of 2726 Rio Linda Blvd

Install bench with armrests and new pole with Bus Stop sign



**RIO LINDA BLVD & ACACIA AVE (FS)** 

Priority: 7

Stop ID: 964 10 on, 10 off

Relocate stop approximately 40' north
Construct new 4 x 16' concrete pad behind existing sidewalk in public ROW
Install new pole and Bus Stop sign



#### NB RIO LINDA BLVD & ARCADE BLVD (NS)

Priority: 7

Stop ID 965 4 on, 9 off

Relocate stop approximately 100 feet north closer to Stop sign Confirm area behind sidewalk is public ROW or seek ROW from property owner Construct new 6 x 16' concrete pad behind sidewalk Rebuild approximately 28 feet of timber fencing

Install new pole and bus stop sign



NB RIO LINDA BLVD & CARMELITA ST (NS)

Priority: 4

Stop ID: 966 6 on, 10 off

Secure ROW at 920 LOS ROBLES BLVD (APN 251-0243-022) Construct new 4 x 16' concrete pad behind sidewalk Install new pole



#### **NB RIO LINDA BLVD & SILVANO ST (FS)**

Priority: 4

Stop ID: 967 4 on, 8 off

Relocate pole approximately 40 feet north, closer to the near-side of Nogales St Secure ROW behind existing sidewalk at 900 Nogales St (APN 251-0157-020) Construct new 4 x 16' concrete pad behind sidewalk Install new pole



#### NB RIO LINDA BLVD & SOUTH AVE (FS)

Priority: 4

Stop ID: 968 1 on, 6 off

Secure ROW at 3602 RIO LINDA BLVD (APN 251-0132-014) Move bus stop approximately 20 feet south to Church parcel Construct new 6 x 16' concrete pad behind sidewalk Install new pole and sign



**NB RIO LINDA BLVD & ROANOKE AVE (FS)** 

Priority: 6

Stop ID: 969 2 on, 16 off

Secure ROW at 3700 Rio Linda Blvd (APN 251-0093-030) Relocate stop approx. 130' south to vacant plot

Construct new 4 x 16' concrete pad behind sidewalk

Build new pole & install sign with stop ID



## **EB GRAND AVE & CYPRESS ST (NS)**

**Priority: 8** 

Stop ID: 836 27 on, 33 off

Secure ROW at 920 Grand Ave (Del Paso Library)

Construct new 6 x 24' concrete pad behind sidewalk west of existing private path Install 12-foot bus shelter, including electrical power and lighting

Relocate existing bench to new concrete pad



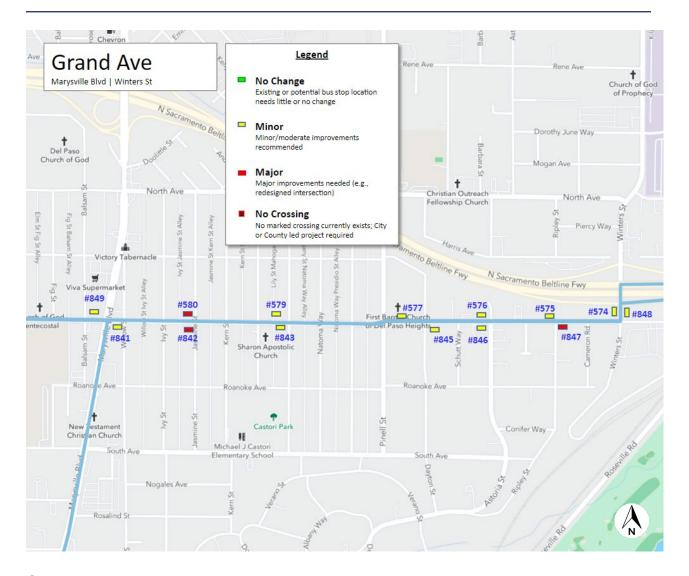
# Corridor #27 Grand Ave

Norwood Ave to Winters St

### Jurisdiction:

City of Sacramento





# Corridor Length:

2.45 miles

## Number of Stops:

- 0 No Changes Needed
- 16 Minor/Moderate Changes Recommended
- 10 Major Changes Needed Not Currently Feasible
- 0 crossings needed

#### **Total Cost:**

\$853,000	Design, project approvals
\$1,566,000	Construction
\$2,419,000	Total


Corridor Priority: 4.0

WB Grand Ave & Taylor St (FS)

Priority: NA

Stop ID: 856
6 on, 8 off

Vertical curb and/or sidewalk needed, per standard; however, ridership may not be sufficient to justify cost 8-foot sidewalk or landing needed, per standard; however, acquisition of necessary space appears infeasible



EB Grand Ave & Taylor St (MB)

Priority: NA

Stop ID: 834 3 on, 3 off

Vertical curb and/or sidewalk needed, per standard; however, ridership may not be sufficient to justify cost 8-foot sidewalk or landing needed, per standard; however, acquisition of necessary space appears infeasible



WB Grand Ave & Altos Ave (MB)

Priority: NA

Stop ID: 855 0 on, 0 off

Stop can be removed. Existing ridership is minimal. Prior stop at Grand Ave and Rose St is 400 feet east. Next stop on westbound Grand Ave at Taylor St is 1200 feet west. Dinstance between stops if Stop 855 was removed would be 1,600 feet, which is reasonable.



EB Grand Ave & Altos Ave (MB)

Priority: NA

Stop ID: 835
4 on, 16 off

Vertical curb and/or sidewalk needed, per standard; however, ridership may not be sufficient to justify cost



Priority: 4

Stop ID: 854

19 on, 12 off

WB Grand Ave & Rose St (NS)

Secure ROW at 811 Grand Ave (APN 251-0051-024) Construct 4 x 16' concrete pad behind existing sidewalk

Reinstall existing bench on new concrete pad.

Install electrical connection

Install new ped-scale lighting



WB Grand Ave & Cypress St (NS)

Priority: 4

Stop ID: 836
27 on, 33 off

Install 8' shelter and digital sign Install electrical connection Install new ped-scale lighting.



Priority: 3

Stop ID: 853

NA on, NA off

WB Grand Ave & Branch St (FS)

Relocate stop approx. 200' east

Secure ROW at 921 Grand Ave (APN 251-0052-013)

Construct 4 x 16' concrete pad behind existing sidewalk

Install electrical connection

Install new ped-scale lighting



WB Grand Ave & Belden St (FS)

Priority: NA

Stop ID: 852 15 on, 8 off

Vertical curb and/or sidewalk needed, per standard; however, ridership may not be sufficient to justify cost 8-foot sidewalk or landing needed, per standard; however, acquisition of necessary space appears infeasible



EB Grand Ave & Belden St (FS)

Priority: NA

Stop ID: 838 12 on, 19 off

Vertical curb and/or sidewalk needed, per standard; however, ridership may not be sufficient to justify cost 8-foot sidewalk or landing needed, per standard; however, acquisition of necessary space appears infeasible



WB Grand Ave & Clay St (FS)

Priority: 3

Stop ID: 851
50 on, 20 off

Secure ROW at 3805 Clay St (APN 251-0071-025)

Construct 4 x 16' concrete pad behind existing sidewalk

Rebuild 5 x 100' level sidewalk w/ vertical curb and reinforced gutter

Repave 23 x 100' of roadway from gutter to first lane line

Install electrical connection

Install new ped-scale lighting

Install new 12' shelter and bench

Install digital sign



### EB Grand Ave & Dry Creek Rd (FS)

Priority: 4

Stop ID: 839 14 on, 64 off

Secure ROW at 3805 Clay St (APN 251-0071-025)

Construct 4 x 16' concrete pad behind existing sidewalk

Rebuild 5 x 100' level sidewalk w/ vertical curb and reinforced gutter

Repave 21 x 100' of roadway from gutter to first lane line

Install electrical connection

Install new ped-scale lighting



EB Grand Ave & Elm St (MB)

Priority: 4

Stop ID: 840
40 on, 35 off

Secure ROW at 1390 GRAND AVE (APN 251-0112-002)

Construct 4 x 16' concrete pad behind existing sidewalk

Construct 8' shelter on pad

Remove sign and bench

Install electrical connection

Install new bench and new ped-scale lighting

Install digital sign

Replace 100' of rolled curb and gutter w/ vertical curb and reinforced gutter

Rebuild 5.5 x 100' of level sidewalk



WB Grand Ave & Elm St (NS)

Priority: 6

Stop ID: 850
73 on, 40 off

Secure ROW at 1505 GRAND AVE (APN 251-0082-016)

Construct 4 x 16' concrete pad behind existing sidewalk

Construct 8' shelter

Install electrical connection

Install new bench and new ped-scale lighting

Install digital sign



WB Grand Ave & Marysville Blvd (MB)

Priority: 4

Stop ID: 849
73 on, 32 off

Construct 12' shelter
Remove bench and sign
Install electrical connection
Install new bench and new ped-scale lighting
Install digital sign
Install new sign



EB Grand Ave & Marysville Blvd (MB)

Priority: 4

Stop ID: 841
17 on, 26 off

Secure ROW at 3750 MARYSVILLE BLVD (APN 251-0123-001)

Construct 4 x 16' concrete pad behind existing sidewalk

Relocate bench onto pad



WB Grand Ave & Jasmine St (MB)

Priority: NA

Stop ID: 580 4 on, 4 off

Vertical curb and/or sidewalk needed, per standard; however, ridership may not be sufficient to justify cost 8-foot sidewalk or landing needed, per standard; however, acquisition of necessary space appears infeasible



EB Grand Ave & Jasmine St (NS)

Priority: NA

Stop ID: 842 2 on, 4 off

Vertical curb and/or sidewalk needed, per standard; however, ridership may not be sufficient to justify cost 8-foot sidewalk or landing needed, per standard; however, acquisition of necessary space appears infeasible



EB Grand Ave & Mahogany St (MB)

Priority: 3

Stop ID: 843 7 on, 10 off

Secure ROW at 1858 GRAND AVE (APN 252-0122-026)

Construct 3 x 6' concrete pad behind existing sidewalk

Replace 30' of rolled curb and gutter w/ vertical curb and reinforced gutter

Rebuild 5 x 30' of level sidewalk

Install No Parking sign & 30' of No Parking



WB Grand Ave & Mahogany St (MB)

Priority: 3

Stop ID: 579
6 on, 8 off

Secure ROW at 1873 GRAND AVE (APN 252-0071-011)

Rebuild fence

Construct 3 x 6' concrete pad behind existing sidewalk

Replace 40' of rolled curb and gutter w/ vertical curb and reinforced gutter

Rebuild 5 x 40' of level sidewalk

Install No Parking sign & 40' of No Parking



WB Grand Ave & Dayton St (NS)

Priority: 6

Stop ID: 577 25 on, 6 off

Move stop 150' west

Secure ROW at 2001 GRAND AVE (APN 252-0081-011)

Remove landscaping

Construct 4 x 16' concrete pad behind existing sidewalk

Construct 8' shelter

Install electrical connection

Install new bench and new ped-scale lighting

Install digital sign

Install No Parking sign

Replace 40' of rolled curb and gutter w/ vertical curb and reinforced gutter

Rebuild 6 x 40' of level sidewalk



EB Grand Ave & Dayton St (FS)

Priority: 3

Stop ID: 845
6 on, 26 off

Secure ROW at 3740 DAYTON ST (APN 252-0133-001)

Rebuild fence

Construct 3 x 6' concrete pad behind existing sidewalk

Replace 50' of rolled curb and gutter w/ vertical curb and reinforced gutter

Rebuild 5 x 50' of level sidewalk

Install No Parking sign & 50' of No Parking



Stop ID: 846 EB Grand Ave & Astoria St (MB) Priority: 4 5 on, 4 off

Secure ROW at 2136 GRAND AVE (APN 252-0134-003)

Construct 4 x 16' concrete pad behind existing sidewalk with curb behind Install No Parking sign & 100' of No Parking



### EB Grand Ave & Astoria St (FS)

Priority: 4

Stop ID: 576 9 on, 4 off

Secure ROW at 2145 GRAND AVE (APN 252-0082-038)

Construct 4 x 16' concrete pad behind existing sidewalk

Relocate bench onto pad

Replace 25' of rolled curb and gutter w/ vertical curb and reinforced gutter

Rebuild 4 x 25' of level sidewalk

Install No Parking sign & 40' of No Parking



### WB Grand Ave & Ripley St (EB)

Priority: 4

Stop ID: 575 1 on, 1 off

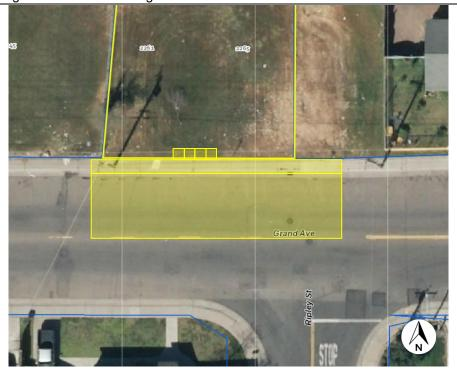
Secure ROW at 2261 GRAND AVE (APN 252-0092-045)

Construct 4 x 16' concrete pad behind existing sidewalk

Replace 100' of rolled curb and gutter w/ vertical curb and reinforced gutter

Rebuild 4 x 100' of level sidewalk

Install No Parking sign & 100' of No Parking



EB Grand Ave & Ripley St (FS)

**Priority: NA** 

Stop ID: 847 1 on, 3 off

Vertical curb and/or sidewalk needed, per standard; however, ridership may not be sufficient to justify cost 8-foot sidewalk or landing needed, per standard; however, acquisition of necessary space appears infeasible



NB Winters St & Grand Ave (NS)

Priority: 5

Stop ID: 848
2 on, 3 off

Construct 4 x 16' concrete pad behind existing sidewalk



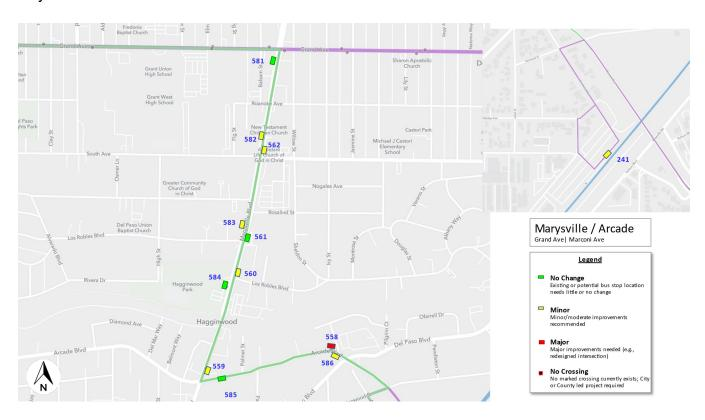
Stop ID: 574 3 on, 4 off Priority: 4 SB Winters St & Grand Ave (MB) Secure ROW at GRAND AVE (APN 252-0092-037) Construct 4 x 16' concrete pad behind existing sidewalk

# Corridor #28 Marysville Blvd, Arcade Blvd

Grand Ave to Marconi Ave

Jurisdiction:

City of Sacramento



# Corridor Length:

1.7 miles

### Number of Stops:

- 4 No Changes Needed
- 6 Minor/Moderate Changes Recommended
- 1 Major Changes Needed Not Currently Feasible
- 0 crossings needed

### **Total Cost:**

\$221,500	Design, project approvals
\$362,000	Construction
\$583,500	Total

Corridor Priority Score: 2.0

SB Marysville Blvd & South Ave (MB)

Priority: 2

Stop ID: 582
3 on, 4 off

Secure ROW at 3617 MARYSVILLE BLVD (APN 251-0125-010) Rebuild fence

Construct 2 x 8' concrete pad behind existing sidewalk with concrete curb behind



NB Marysville Blvd & South Ave (FS)

Priority: 2

Stop ID: 562
1 on, 7 off

Secure ROW at 1601 SOUTH AVE (APN 251-0124-012)

Remove landscaping

Construct 4 x 8' concrete pad behind existing sidewalk



SB Marysville Blvd & Los Robles Blvd (MB)

Priority: 2

Stop ID: 583
6 on, 4 off

Move stop 30' north

Secure ROW at 3417 MARYSVILLE BLVD (APN 251-0221-009)

Construct 4 x 16' concrete pad behind existing sidewalk

Relocate sign and bench onto pad



NB Marysville Blvd & Los Robles Blvd 1 (FS)

Priority: 2

Stop ID: 560
4 on, 3 off

Secure ROW at 3310 MARYSVILLE RD (APN 251-0230-063)

Construct 4 x 16' concrete pad behind existing sidewalk

Remove landscaping

Replace 40' of rolled curb and gutter w/ vertical curb and reinforced gutter

Rebuild 4 x 40' of level sidewalk.




NB Marysville Blvd & Arcade Blvd (FS)

Priority: 2

Stop ID: 559
17 on, 8 off

Remove landscaping

Construct 4 x 12' concrete pad behind existing sidewalk



WB Arcade Blvd & Diggs Park Dr (FS)

Priority: NA

Stop ID: 558
8 on, 4 off

Secure ROW at 1705 ARCADE BLVD (APN 252-0301-029)

Remove landscaping

Construct 4 x 8' concrete pad behind existing sidewalk



EB Arcade Blvd & Del Paso Blvd (MB)

Priority: 2

Stop ID: 586
1 on, 3 off

Secure ROW at 3187 DEL PASO BLVD (APN 265-0060-014)

Rebuild fence

Construct 4 x 8' concrete pad behind existing sidewalk

Replace 30' of rolled curb and gutter w/ vertical curb and reinforced gutter

Rebuild 4 x 30' of level sidewalk



Install three 12' shelters
Install electrical connection
Install digital sign

Stop ID: 241 501 on, 509 off

Priority: 2 Stop ID: 241 501 on, 509 off

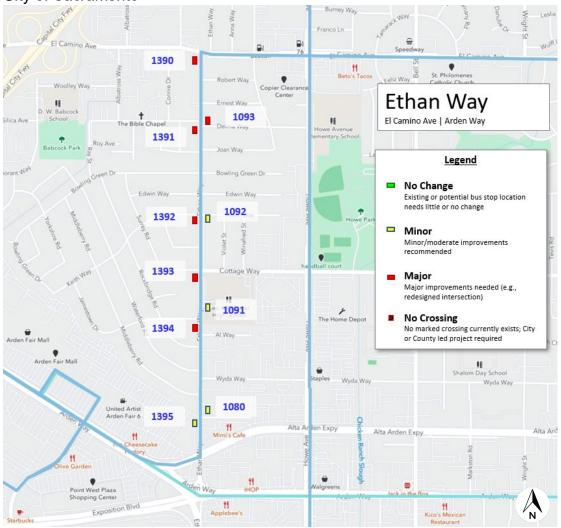
Install electrical connection
Install benches and pedestrian scale lighting
Install digital sign

### Corridor #29 Ethan Way

El Camino Ave to Alta Arden Expressway

### Jurisdiction:

City of Sacramento



Corridor Length:

1 mile

# Number of Stops:

- 0 No Changes Needed
- 4 Minor/Moderate Changes Recommended
- 6 Major Changes Needed Not Currently Feasible
- 0 crossings needed

# Total Cost:

\$264,500	Design, project approvals
\$490,000	Construction
\$754,500	Total

Corridor Priority Score: 3.0

### SB Ethan Way & El Camino Ave (FS)

**Priority: NA** 

Stop ID: 1390 7 on, 14 off

8-foot sidewalk or landing needed, per standard; however, acquisition of necessary space appears infeasible Vertical curb and/or sidewalk needed, per standard.



NB Ethan Way & Delma Way (FS)

Priority: NA

Stop ID: 1093
12 on, 13 off

8-foot sidewalk or landing needed, per standard; however, acquisition of necessary space appears infeasible Vertical curb and/or sidewalk needed, per standard



SB Ethan Way & Silica Ave (FS)

Priority: NA

Stop ID: 1391
5 on, 9 off

8-foot sidewalk or landing needed, per standard; however, acquisition of necessary space appears infeasible Vertical curb and/or sidewalk needed, per standard



Stop ID: 1093

6 on, 8 off

NB Ethan Way & Keith Way (NS) Priority: 4

Relocate stop approx. 150 feet south

Construct 10' by 20' concrete pad with vertical curb and curb cuts

Repave 9 x 20' of roadway from gutter to first lane line

Restripe 20' of roadway that is being repaved

Install new bench

Install pedestrian scale lighting

Add electrical hookup

Install new pole



SB Ethan Way & Keith Way (FS)

Priority: NA

Stop ID: 1392
3 on, 7 off

Vertical curb and/or sidewalk needed, per standard.

8-foot sidewalk or landing needed, per standard; however, acquisition of necessary space appears infeasible



SB Ethan Way & Surrey Rd (FS)

Priority: NA

Stop ID: 1393
2 on, 6 off

8-foot sidewalk or landing needed, per standard; however, acquisition of necessary space appears infeasible Vertical curb and/or sidewalk needed, per standard



Stop ID: 1091

11 on, 17 off

NB Ethan Way & Cottage Way (FS) Priority: 2

Secure ROW at 2020 Ethan Way (APN: 278-0171-002)

Construct 4' by 16' shelter pad (reduce to 2' by 8' if necessary)

Replace 100' of rolled curb and gutter w/ vertical curb and reinforced gutter

Rebuild 4' x 100' sidewalk

Repave 15' x 100'of roadway from gutter to first lane line

Restripe 100' of roadway that is being repaved

Rebuild curb cut at pedestrian crossing

Install pedestrian scale lighting

Add electrical hookup

Install new bench



SB Ethan Way & Jamestown Dr. (FS)

Priority: NA

Stop ID: 1394
8 on, 8 off

8-foot sidewalk or landing needed, per standard; however, acquisition of necessary space appears infeasible Vertical curb and/or sidewalk needed, per standard



SB Ethan Way & Middlebury Rd. (FS)

Priority: 4

Stop ID: 1395 34 on, 27 off

Secure ROW at 1701 Alta Arden Expy (APN: 277-0160-076)
Construct 4' by 16' concrete pad behind sidewalk
Install pedestrian scale lighting
Add electrical hookup



25 on, 30 off

Stop ID: 1090 Priority: 2 NB Ethan Way & Alta Arden Express Way (FS)

Secure ROW at 2001 Alta Arden Expy (APN: 278-0223-033)

Construct 4' by 16' concrete pad behind sidewalk

Replace 100' of rolled curb and gutter w/ vertical curb and reinforced gutter

Rebuild 6' x 100' sidewalk

Repave 14' x 100' of roadway from gutter to first lane line

Restripe 100' of roadway that is being repaved

Install new 16' shelter

Add electrical hookup

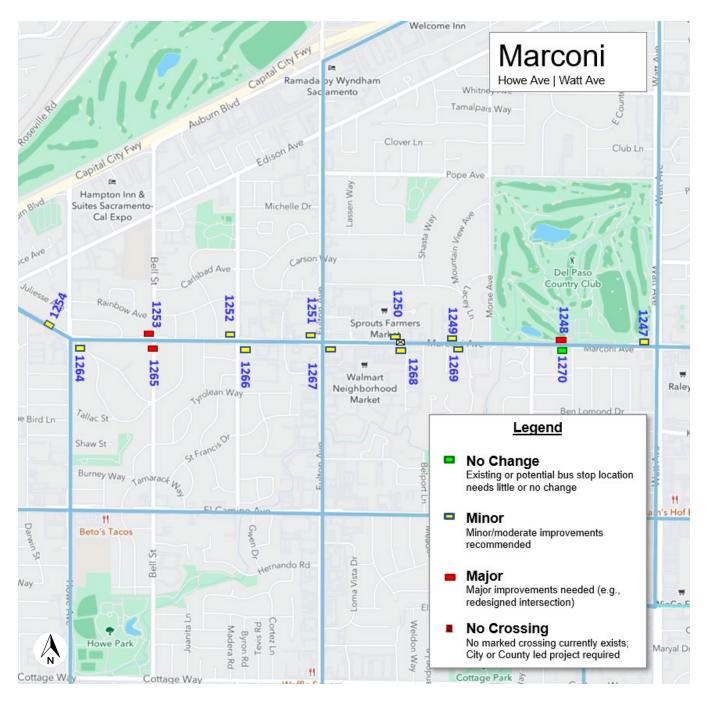


### Corridor #30 Marconi Ave

Howe Ave to Watt Ave

Jurisdiction:

Sacramento County



Corridor Length:

1.75 miles

## Number of Stops:

- 1 No Changes Needed
- 11 Minor/Moderate Changes Recommended
- 3 Major Changes Needed Not Currently Feasible
- 1 crossings needed

#### **Total Cost:**

\$624,000	Design, project approvals
\$1,143,000	Construction
\$1,767,000	Total

Notes:

Corridor Priority Score: 6.0

EB Marconi Ave & Pyramid Way (NS)

Priority: 6

Stop ID: 1264
17 on, 4 off

Relocate stop approx. 400' west Secure ROW at 2200 Marconi Ave (APN 266-0233-002) Construct new 4 x 16' concrete pad behind sidewalk Build new pole



WB Marconi Ave & Howe Ave (FS)

Priority: 4

Stop ID: 1254
14 on, 95 off

Move stop approx. 50' east


Secure ROW at 2149 MARCONI AVE (APN: 266-0170-047)

Construct new 2 x 16' concrete pad behind sidewalk

Install shelter

Install electrical hookup

Build new pole



WB Marconi Ave & Bell St (FS)

Priority: NA

Stop ID: 1253
8 on, 11 off

Vertical curb needed, per standard

8-foot sidewalk or landing needed, per standard; however, acquisition of necessary space appears infeasible



EB Marconi Ave & Bell St (FS)

Priority: NA

Stop ID: 1265
9 on, 4 off

Vertical curb needed, per standard 8-foot sidewalk or landing needed, per standard



WB Marconi Ave & Wright St (NS)

Priority: 6

Stop ID: 1252
24 on, 11 off

Secure ROW at 2401 Marconi Ave (APN: 268-0140-006)

Install 4 x 16' concrete pad behind existing s/w

Install shelter

Install electrical hookup

Rebuild 4 x 90' sidewalk

Replace 90' of rolled curb with reinforced vertical curb

Repave approximately 15 x 90' of roadway from gutter to first lane line

Restripe approximately 90' of roadway including bike lane



EB Marconi Ave & Wright St (FS)

Priority: 4

Stop ID: 1266
14 on, 29 off

Relocate stop approx. 55' east

Secure ROW at 2426 Marconi Ave (APN: 268-0108-036)

Construct new 4 x 16' concrete pad behind existing sidewalk

Build new pole

Rebuild 6.5 x 100' sidewalk

Replace 100' of rolled curb with reinforced vertical curb

Repave approximately 15' x 100' of roadway from gutter to first lane line

Restripe approximately 100' of roadway



WB Marconi Ave & Fulton Ave (FS)

Priority: 7

Stop ID: 1251 28 on, 59 off

Secure ROW at 2547 Marconi Ave (APN: 268-0140-023)

Install 4 x 24' concrete pad behind existing s/w

Install shelter

Install electrical hookup


Install trash can

Rebuild 8 x 70' sidewalk

Replace 70' of rolled curb with reinforced vertical curb

Repave approximately 20 x 70' of roadway from gutter to first lane line

Restripe approximately 70' of roadway including bike lane



#### EB Marconi Ave & Fulton Ave (FS)

Priority: 7

Stop ID: 1267 50 on, 32 off

Secure ROW at 2636 Marconi Ave (APN: 268-0210-099)
Construct new 4 x 16' concrete pad behind existing sidewalk
Build new pole
Install 16' shelter
Install electrical hookup
Install digital sign



# WB Marconi Ave & Calderwood Ln (FS) Priority: 8 Stop ID: 1250 18 on, 29 off

Relocate stop approx. 100' west Install new pole Relocate bench Install electrical hookup Install pedestrian-scale lighting



Stop ID: 1268

EB Marconi Ave & Corabel Ln (NS) Priority: 7

22 on, 10 off

Secure ROW at 2820 Marconi Ave (APN: 268-0210-093) Construct new 4 x 16' concrete pad behind existing sidewalk

Install electrical hookup

Install 12' shelter

Rebuild 7 x 90' sidewalk

Replace 90' of rolled curb with reinforced vertical curb

Repave approximately 12' x 90' of roadway from gutter to first lane line

Restripe approximately 90' of roadway

Consider new crossing Corabel Ln or relocating stop (out of scope)



EB Marconi Ave & Santa Paula Ct (FS) Priority: 4

Stop ID: 1269 8 on, 6 off

Secure ROW at 2950 Marconi Ave (APN: 268-0210-093)

Construct new 4 x 16' concrete pad behind existing sidewalk

Build new pole

Rebuild 4 x 120' sidewalk

Replace 120' of rolled curb with reinforced vertical curb

Repave approximately 16' x 120' of roadway from gutter to first lane line

Restripe approximately 120' of roadway including bike lane



WB Marconi Ave & Lacy Ln (MB)

Priority: 4

Stop ID: 1249
6 on, 11 off

Secure ROW at 2941 Marconi Ave (APN: 268-0104-034)

Install 4 x 8' bench pad behind existing s/w


Install bench

Rebuild 6 x 90' sidewalk (existing sidewalk is 4' wide and has utility poles blocking clear path of travel)

Replace 90' of rolled curb with reinforced vertical curb

Repave approximately 14 x 90' of roadway from gutter to first lane line

Restripe approximately 90' of roadway




WB Marconi Ave & Ashbourne Dr (FS)

Priority: NA

Stop ID: 1248
0 on, 1 off

Vertical curb and/or sidewalk needed, per standard

8-foot sidewalk or landing needed, per standard; however, acquisition of necessary space appears infeasible



WB Marconi Ave & Watt Ave (FS)

Priority: 9

Stop ID: 1247
37 on, 71 off

Relocate stop approx. 100' to the east

Secure ROW at 3447 Marconi Ave (APN: 268-0050-010) Construct new 4 x 16' concrete pad behind existing sidewalk

Install electrical hookup

Install 16' shelter

Install trash can

Install pedestrian lighting

