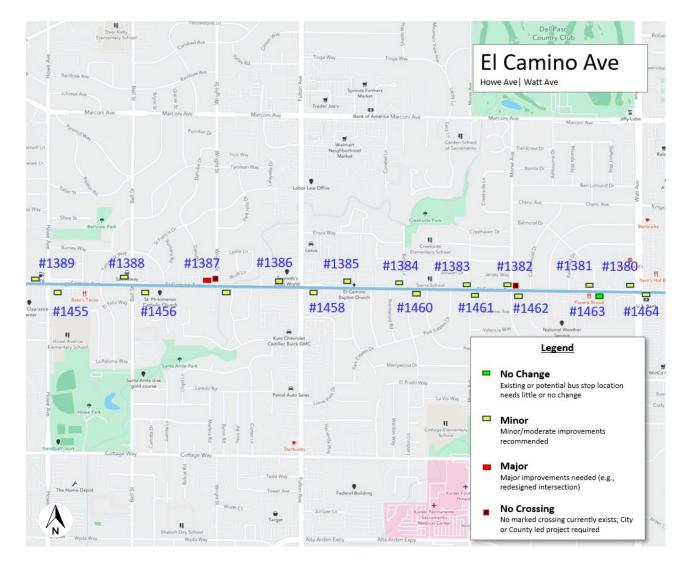
Corridor #31 El Camino Ave Howe Ave to Watt Ave

Jurisdiction: Sacramento County



Corridor Length: 1.75 miles

Number of Stops:

- 1 No Changes Needed
- 16 Minor/Moderate Changes Recommended
- 2 Major Changes Needed Not Currently Feasible
- 2 crossings needed

Total Cost:

\$318,500	Design, project approvals
\$502,000	Construction
\$820,500	Total


Corridor Priority Score: 4.6

WB EI Camino Ave & Howe Ave (FS)	Priority: 5	Stop ID: 1389 16 on, 43 off
Secure ROW at 2159 EL CAMINO AVE (APN 266-0394-033) Construct 4 x 16' concrete pad behind sidewalk Rebuild fencing Install new bench		,
	2199	
	-	
	11	

EB EI Camino Ave & Howe Ave (MB)	Priority: 7	Stop ID: 1455 51 on, 25 off
Secure ROW at 2214 EL CAMINO AVE (APN 278-0020-007) Construct 4 x 16' concrete pad behind sidewalk Install new 12' transit shelter and bench Install new digital sign Install new trash receptacle	· · · · · · · · · · · · · · · · · · ·	
	DA POINT	


WB El Camino Ave & Bell St (FS)	Priority: 4	Stop ID: 1388 6 on, 15 off
Secure ROW at 2281 El Camino Ave (APN 266-0404-003) Construct 4 x 16' concrete pad behind sidewalk Reinstall existing bench		
	and it is	





EB El Camino Ave & Gwen Dr (FS)	Priority: 5	Stop ID: 1457 2 on, 2 off
Relocate stop approx 400' west Reinstall existing sign and pole Consider new crossing or relocating bus stop (out of scope)		
	-	
		K

WB EI Camino Ave & Fulton Ave (FS)	Priority: 6	Stop ID: 1386 44 on, 45 off
Secure ROW at 2509 Fulton Ave (APN 268-0331-038) Construct 4 x 20' concrete pad behind sidewalk with concrete cur Install 12' transit shelter and bench Install new trash receptacle Install new digital sign	bs	
	Y	A




WB EI Camino Ave & Parkwood Dr (NS)	Priority: 4	Stop ID: 1385 2 on, 5 off
Secure ROW at 2725 EL CAMINO AVE (APN 268-0280-066) Construct 4 x 8' concrete pad behind sidewalk		
	and the second states in the	
1,	P . A.A.	a les les
	•	
	ATT I	
P 7.	- Ale Mar	
	A CARA	
	12 and The man	1
The second secon		and the second second
		AND .
· · ·	- +49	
	3-2-	
1. The		
and the second states and the		
	de de	
		y alter
		A

WB El Camino Ave & Belport Ln (FS)	Priority: 6	Stop ID: 1384 7 on, 11 off
Relocate bus stop approx. 300 feet east Secure ROW at 2831 El Camino Ave (APN 268-0280-036) Construct 4 x 8' concrete pad		
2831		
2428	2/19	

EB EI Camino Ave & Meadowbrook Rd (FS)	Priority: 3	Stop ID: 1460 14 on, 7 off
Secure ROW at 2442 Meadowbrook Rd (APN 279-0022-001) Construct 4 x 8' concrete pad behind sidewalk Rebuild fencing Install pedestrian scale lighting		
	#IK	17 ·
STOP		

WB EI Camino Ave & Morse Ave (FS)	Priority: 3	Stop ID: 1383 1 on, 3 off
Install pedestrian scale lighting		
	STOP	



WB EI Camino Ave & Morse Ave (FS)	Priority: 5	Stop ID: 1383 5 on, 4 off
Secure ROW at 3131 El Camino Ave (APN 268-0352-023) Construct 4 x 8' concrete pad behind sidewalk and retaining walls Install pedestrian scale lighting Consider new crossing or relocating bus stop (out of scope)		
	dolls	
(L)		



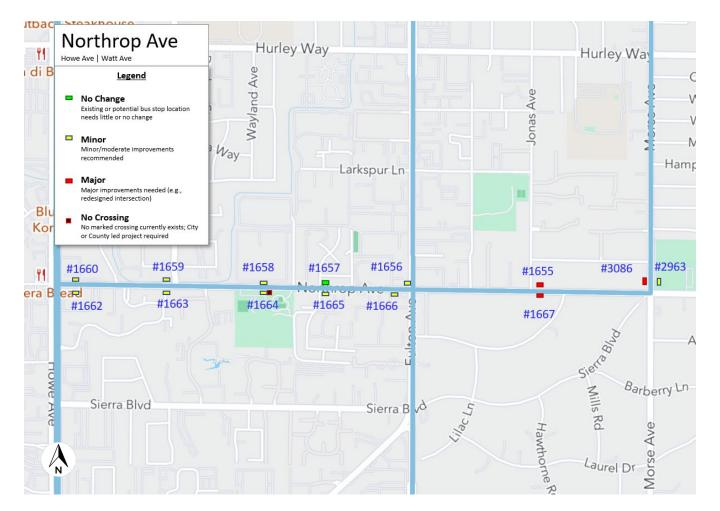
WB EI Camino Ave & Yorktown Ave (FS)	Priority: 4	Stop ID: 1381 8 on, 2 off
Secure ROW at 3347 El Camino Ave (APN 268-0363-003) Construct 4 x 16' concrete pad behind sidewalk Rebuild 7 x 100' level sidewalk Replace 2 x 100' of rolled curb and gutter w/ vertical curb and reinfo Repave 14 x 100' of roadway from gutter to first lane line Reinstall existing bench	orced gutter	
		den
		•

WB EI Camino Ave & Watt Ave (FS)	Priority: 4	Stop ID: 1380 80 on, 114 off
Install new 16' transit shelter and bench Install digital sign		
	000	



Corridor #32 Northrop Ave Howe Ave to Morse Ave

Jurisdiction: Sacramento County



Corridor Length: 1.75 miles

Number of Stops:

- 1 No Changes Needed
- 10 Minor/Moderate Changes Recommended
- 3 Major Changes Needed Not Currently Feasible
- 1 crossings needed

Total Cost:

\$740,000	Design, project approvals
\$1,432,000	Construction
\$2,172,000	Total

Corridor Priority Score: 2.30

EB Northrop Ave & Howe Ave (FS)	Priority: 2	Stop ID: 1662 18 on, 47 off
Secure ROW at 800 Howe Ave (APN 294-0010-012) Construct 4 x 16' concrete pad behind existing sidewalk Replace 3 x 100' rolled curb/gutter w/ new vertical curb/gutter Repave 16 x 100' area adjacent to new curb/gutter Rebuild 5 x 100' level sidewalk Install new 8' shelter and electrical connection		
•	¢	
	-	(where
	10 200	Service The

WB Northrop Ave & Howe Ave (FS)	Priority: 2	Stop ID: 1660 28 on, 13 off
Replace existing bench with new 8' shelter and electrical connection Replace 3 x 100' rolled curb/gutter w/ new vertical curb/gutter Repave 13 x 100' area adjacent to new curb/gutter Rebuild 4 x 16' concrete pad in front of sidewalk	n	
	× 19/9/	
		K

WB Northrop Ave & Bell St (FS)	Priority: 2	Stop ID: 1659 23 on, 11 off
Install new 8' transit shelter and electrical connection Extend concrete curb 3 x 100'		
		21/b i
the second state of the second second	Contraction of the	Jan-
B all in Haller		<u>B</u>
		<u>a</u>
	(/// s	
		A N

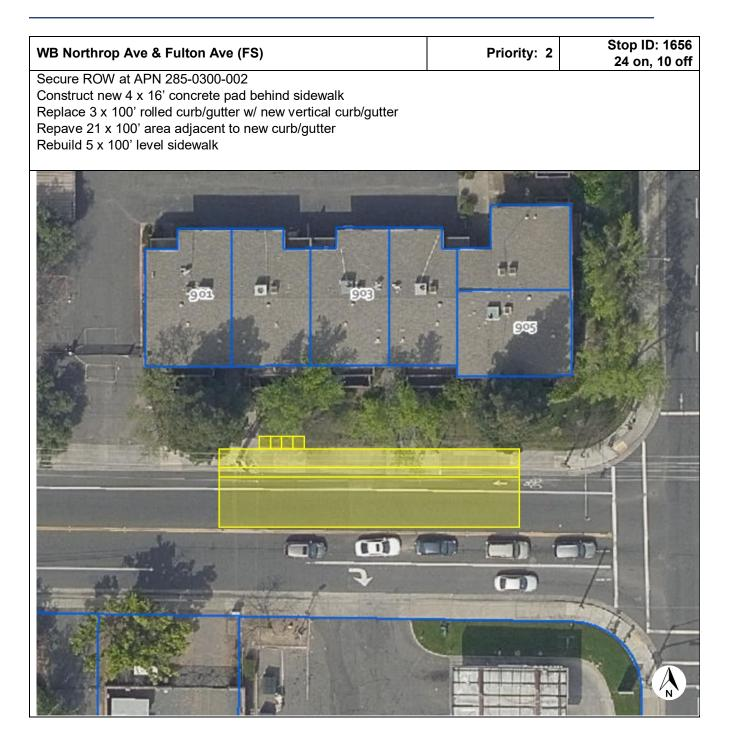
EB Northrop Ave & Bell St (NS)	Priority: 3	Stop ID: 1663 14 on, 20 off
Secure ROW at APN 294-0220-003 Construct new 4 x 16' concrete pad behind sidewalk Replace 3 x 100' rolled curb/gutter w/ new vertical curb/gutter Repave 20 x 100' area adjacent to new curb/gutter Rebuild 5 x 100' level sidewalk Consider new crossing or relocating bus stop (out of scope)	· · · · · ·	
	1 dolls 1.65	
		AND REPARTS

EB Northrop Ave & Park (MB)	Priority: 2	Stop ID: 1664 8 on, 27 off
Secure ROW at APN 294-0010-008 Construct new 4 x 16' concrete pad behind sidewalk Install new bench		
1		
	-	

WB Northrop Ave & Dornajo Way (FS)	Priority: 4	Stop ID: 1658 22 on, 4 off
Secure ROW at 2345 Northrop Ave (APN 285-0210-041) Construct new 4 x 16' concrete pad behind sidewalk Install new 8' transit shelter and bench Replace 3 x 100' rolled curb/gutter w/ new vertical curb/gutter Repave 20 x 100' area adjacent to new curb/gutter Rebuild 5 x 100' level sidewalk Install new sign on shelter Consider new crossing or relocating bus stop (out of scope)		
		Image: Contract of the second seco

EB Northrop Ave & Carro Dr (FS)	Priority: 1	Stop ID: 1665 6 on, 8 off
Secure ROW at APN 294-0022-049 Construct new 4 x 16' concrete pad behind sidewalk Replace 3 x 70' rolled curb/gutter w/ new vertical curb/gutter Repave 20 x 70' area adjacent to new curb/gutter Rebuild 5 x 70' level sidewalk Consider new crossing or relocating bus stop (out of scope)	<u> </u>	,
2417 2421	2	425
		<u>an</u> (m)
		No of the

EB Northrop Ave & Fulton Ave (FS)	Priority: 3	Stop ID: 1666 18 on, 32 off
Secure ROW at 2534 Northrop Ave (APN 294-0022-026) Construct new 4 x 16' concrete pad behind sidewalk Replace 3 x 90' rolled curb/gutter w/ new vertical curb/gutter Repave 21 x 90' area adjacent to new curb/gutter Rebuild 5 x 90' level sidewalk Install pedestrian scale light pole		
	Marker ave	





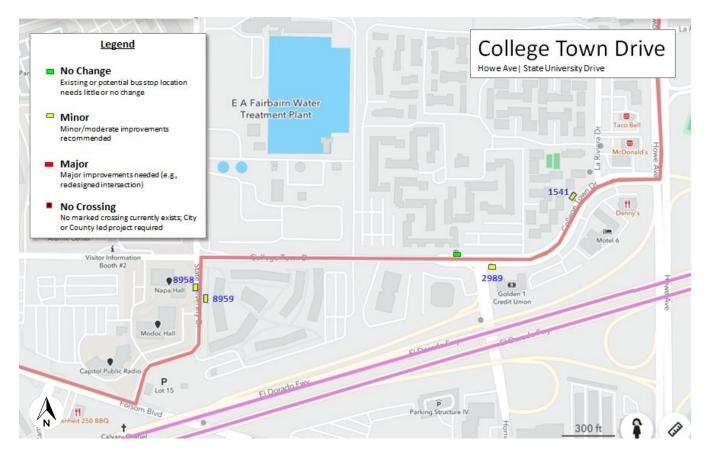


SB Morse Ave & Northrop Ave (NS)	Priority: NA	Stop ID: 1654 3 on, 3 off
Vertical curb and/or sidewalk needed, per standard; however, ride	rship may not be sufficient	to justify cost
	- Internet	
	Z101	S.
602 (02)		8
	1 1 1 1 1 1 1 1 1 1 1 1 1 1 1 1 1 1 1 1	5
		1
	0	
	1//	
and the second of the		2
Alle March 1 - 1		-
		1
	AND DESCRIPTION	
BAR ARE AND A LODE		
	States and Property	
the part of the second second		ar.
	N	

NB Morse Ave & Northrop Ave (FS)	Priority: 2	Stop ID: 1669 4 on, 4 off
Secure ROW at 900 Fulton Ave (APN 286-0300-015) Construct new 4 x 16' concrete pad behind sidewalk Replace 3 x 90' rolled curb/gutter w/ new vertical curb/gutter Repave 17 x 90' area adjacent to new curb/gutter Rebuild 4 x 90' level sidewalk	<u> </u>	4 011, 4 011
Ave Morse Ave		
		S Contraction of the second se

Corridor #33 College Town Dr Folsom Blvd to Howe Ave

Jurisdiction: City of Sacramento



Corridor Length:

0.6 mile

Number of Stops:


- 1 No Changes Needed
- 4 Minor/Moderate Changes Recommended
- 0 Major Changes Needed Not Currently Feasible
- 0 crossings needed

Total Cost:

\$117,000	Design, project approvals
\$152,000	Construction
\$269,000	Total

Corridor Priority Score: 5.8

WB College Town Dr & La Riviera Dr	Priority: 5	Stop ID: 1541 12 on, 13 off
Secure ROW 7767 La Riviera Dr, (APN 079-0010-039) Construct additional 4 x 16' pad behind sidewalk and install new bench		
Contraction of the second seco	College College	Formula

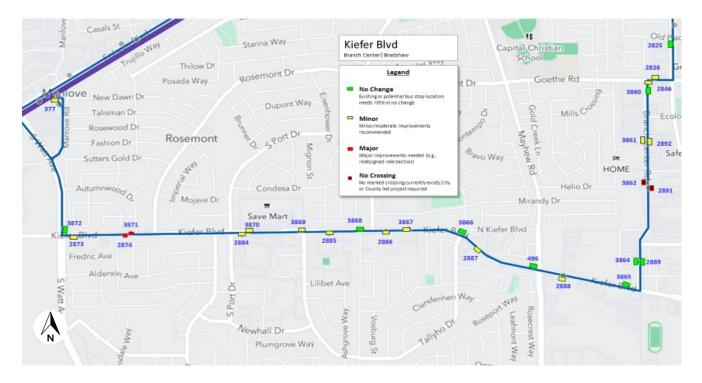


	Priority: 6	Stop ID: 8958 2 on, 37 off
Secure ROW at 3000 State University Dr, APN (079-0221-009) Construct 4 x 16' pad; construct two 8 x 16' pads to connect to sidewalk behind p Construct 2 x 32' curb/gutter Install new 8' shelter and electrical connection	bad	

NB State University Drive East & College Town Dr (NS)	Priority: 6	Stop ID: 8959 28 on, 4 off
Secure ROW at 3001 State University Dr, APN (079-0200-001)		
Construct 16 x 20' shelter pad with $2 \times 16'$ curb/gutter in front of sidewalk		
Install new 8' shelter and electrical connection		
Stafe University Dr State University Dr State University Or State		

Corridor #34 Kiefer Blvd, Bradshaw Rd Watt Ave to Old Placerville Rd

Jurisdiction: Sacramento County



Corridor Length: 3.3 miles

Number of Stops:

9 - No Changes Needed

14 - Minor/Moderate Changes Recommended

2 – Major Changes Needed – Not Currently Feasible

2 - crossings needed

Total Cost:

\$822,500	Design, project approvals
\$1,553,000	Construction
\$2,375,500	Total

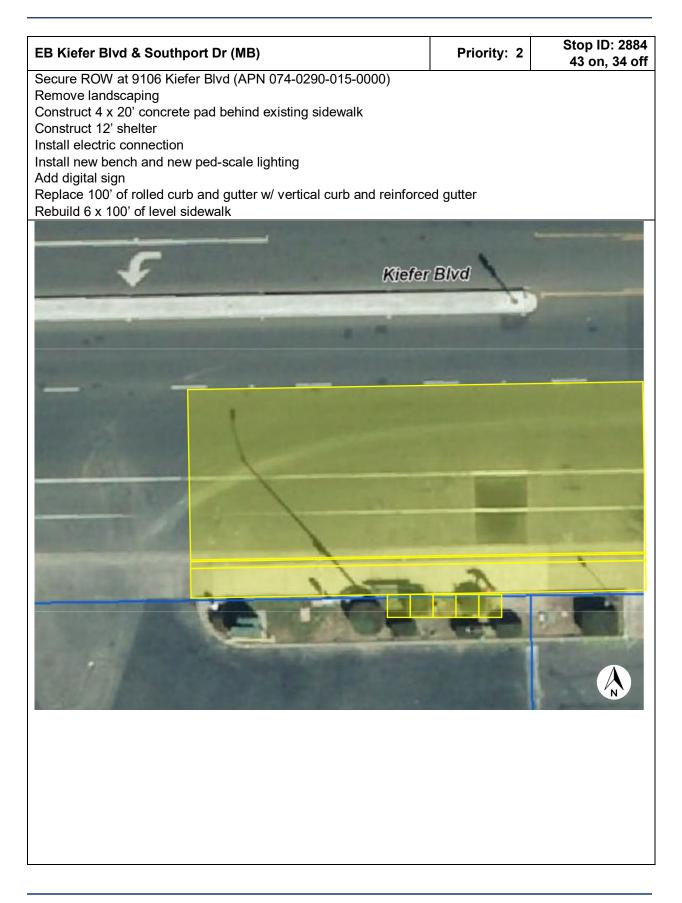
Corridor Priority Score: 2.5

SB Watt/Manlove Lrs & Bay 2	Priority: 1	Stop ID: 377 236 on, 234 off
Add digital sign		
9		
National ave Lit Station	A A A A A A A A A A A A A A A A A A A	
	K	

EB South Watt Ave & Kiefer Blvd (FS)	Priority: 1	Stop ID: 2873 3 on, 3 off
Relocate stop 50' west Secure ROW at 8906 Kiefer Blvd (APN 074-0031-026-0000) Construct 2 x 6' concrete pad behind existing sidewalk Relocate sign Replace 50' of rolled curb and gutter w/ vertical curb and reinforced gutter Rebuild 5 x 50' of level sidewalk Install no parking sign and 50' of red curb	er	
Thear the parking sign and set of ted outs		

ter	

WB Kiefer Blvd & Autumnwood Dr (NS)	Priority: NA	Stop ID: 3871 2 on, 5 off
Relocate stop 150' east Remove landscaping Build 8 x 100' of level sidewalk, with access for utilities and curb cur Install sign	t at crosswalk	
Install sign		



WB Kiefer Blvd & Southport (MB)	Priority: 2	Stop ID: 3870 23 on, 17 off
Secure ROW at 9111 Kiefer Blvd (APN 060-0240-011-0000)		
Construct 8' shelter		
Relocate/remove sign and bench		
Install electric connection Install new bench and new ped-scale lighting		
Replace 70' of rolled curb and gutter w/ vertical curb and reinforced	lautter	
State of the second state of the		
Kjefer Blvd		

Kiefer Blvd & Tallyho Dr (WB)	Priority: 4	Stop ID: 3869 31 on, 26 off
Relocate stop 40' west Secure ROW at 9113 Kiefer Blvd (APN 060-0240-044-0000) Construct 4 x 12' concrete pad behind existing sidewalk Relocate/remove sign and bench Remove landscaping Install electrical connection		
Install new bench and new ped-scale lighting Add digital sign Replace 100' of rolled curb and gutter w/ vertical curb and reinforce	d gutter	
Rebuild 6 x 100' of level sidewalk		
Kiefer B	lvd	
		Tallyho Dr

Kiefer Blvd & Tallyho Dr (EB)	Priority: 4	Stop ID: 2885 35 on, 21 off
Secure ROW at 9222 Kiefer Blvd (APN 074-0063-003-0000) Construct 4 x 16' concrete pad behind existing sidewalk Construct 8' shelter Relocate/remove sign and bench Install electric connection Install new bench and new ped-scale lighting Add digital sign		
Scottsboro Dr	iefer Blvd	

Kiefer Blvd & Huntsman Dr (EB)	Priority: 4	Stop ID: 2886 18 on, 27 off
Secure ROW at 9350 Kiefer Blvd (APN 074-0020-028-0000) Construct 4 x 16' concrete pad behind existing sidewalk Install new 12' shelter and electrical connection		
Ag unterstand	9307	
	Kiefer Blvd	


DID: 3867		Priority: NA	VB Kiefer Blvd & Alderly Ct (MB)
feet west.	r Blvd is 900 fe		top can be removed. Existing ridership is minimal. Prior lext stop on westbound Kiefer Blvd is 800 feet west. Dis e 1,700 feet, which is reasonable.
		932) 932) 933 933 933 933 933	
		N	

Kiefer Blvd & Tallyho Dr (EB)	Priority: 4	Stop ID: 2887 31 on, 13 off
Secure ROW at 9416 Kiefer Blvd #4 (APN 074-0020-043-	-0000)	
Remove landscaping Construct 4 x 16' concrete pad behind existing sidewalk		
Construct 4 x 10 concrete pad benind existing sidewark		
Relocate/remove sign and bench		
Install new bench		
Add digital sign Replace 100' of rolled curb and gutter w/ vertical curb and	d reinforced gutter	
Rebuild 6 x 100' of level sidewalk		

Branch Ctr & Preservation Way (SB)	Priority: 2	Stop ID: 3862 0 on, 0 off
Secure ROW at 4000 Branch Center Rd (APN 060-0011-031-0000) Construct 4 x 16' concrete pad behind existing sidewalk Construct 8' shelter Relocate/remove sign and bench		
Install electric connection Install new bench and new ped-scale lighting		
Build 100' of level sidewalk with vertical curb and reinforced gutter		

Branch Ctr & Preservation Way (NB)	Priority: 2	Stop ID: 3862 1 on, 0 off
Secure ROW at 4000 Branch Center Rd (APN 060-0011-031-0000)	
Construct 2 x 8' concrete pad behind existing sidewalk		
Relocate sign Build 100' of vertical curb and reinforced gutter		
Consider new crossing (out of scope)		
Install yield to pedestrian signs		

Branch Ctr & Preservation Way (SB)	Priority: 2	Stop ID: 3861 0 on, 0 off
Secure ROW at 3700 BRANCH CENTER RD Kiefer Blvd (APN 060-0 Remove landscaping Construct 4 x 8' concrete pad behind existing sidewalk Relocate/remove sign and bench	0011-014-0000)	
relocate/relificie sign and bench		

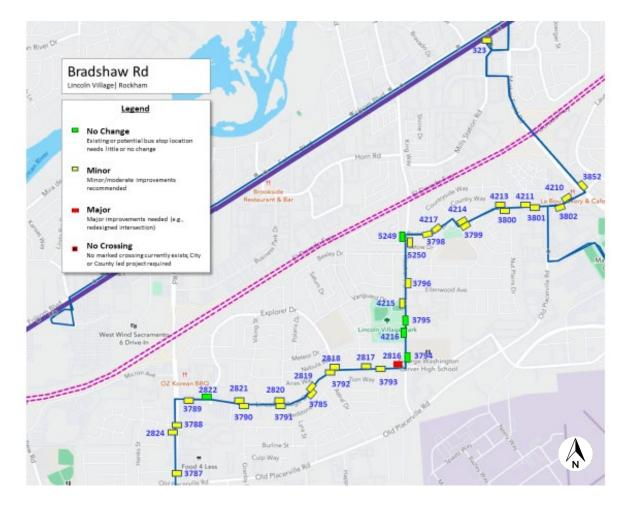


EB Goethe Rd & Branch Ctr Rd (FS)	Priority: NA	Stop ID: 2846 0 on, 1 off
Stop can be removed. Existing ridership is minimal. Prior stop at Brand Next stop on northbound Bradshaw Rd is 1300 feet north. Distance be would be 1,400 feet, which is reasonable.		s 150 feet south.

Goethe Rd & Bradshaw Rd (WB)	Priority: 1	Stop ID: 2826 13 on, 3 off
Secure ROW at 3646 BRADSHAW RD (APN 068-0380-048-0000) Remove landscaping Construct 4 x 16' concrete pad behind existing sidewalk Relocate/remove sign and bench Install electrical connection		
Install new bench and new ped-scale lighting		
Goethe Rd	Contraction of the second seco	

Corridor #35 Lincoln Village Dr, Routier Rd, Rockingham Dr Bradshaw Rd to Mather Field Rd

Jurisdiction: City of Rancho Cordova



Corridor Length: 3.74 miles

Number of Stops:

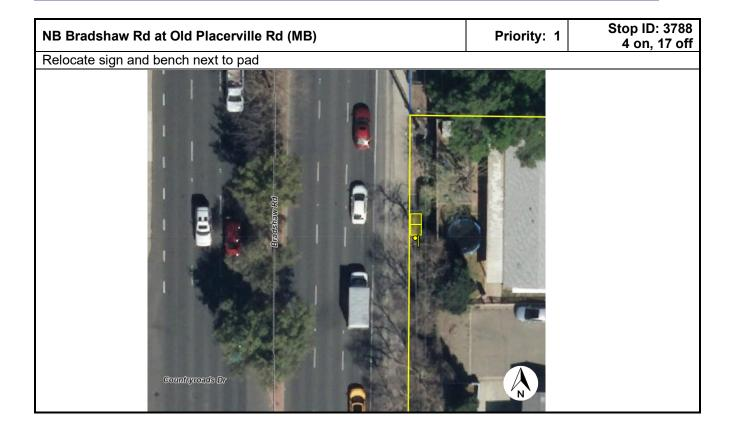
- 5 No Changes Needed
- 29 Minor/Moderate Changes Recommended
- 1 Major Changes Needed Not Currently Feasible
- 0 crossings needed

Total Cost: TBD

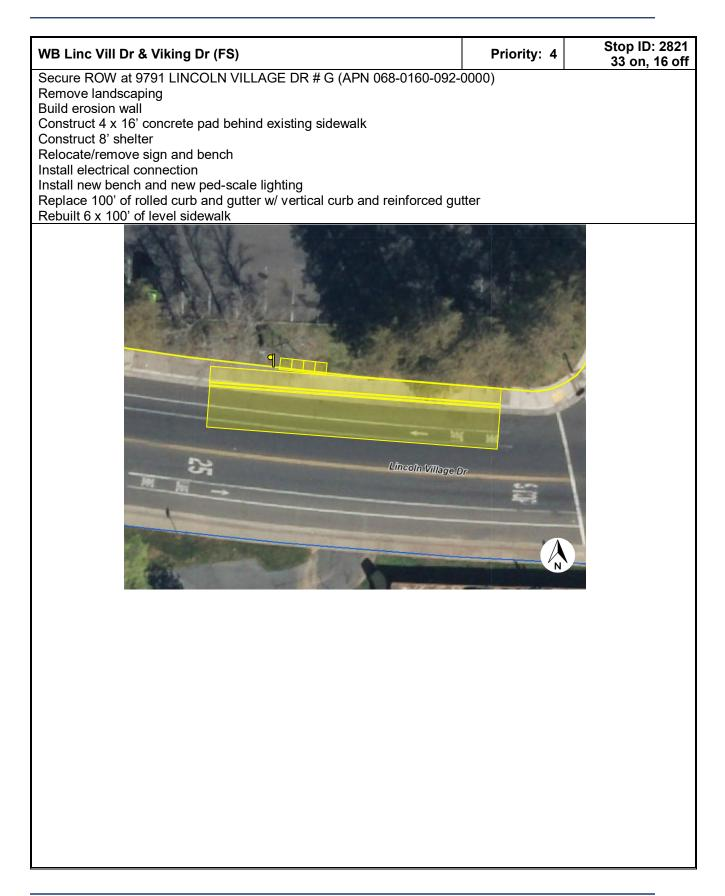
Priority Score: 1.5

NB Bradshaw Rd & Old Placer Rd (MB)	Priority: 2	Stop ID: 3787 27 on, 41 off
Construct 8' shelter		
Remove bench		
Install electrical connection		
Install new bench and new ped-scale lighting		

SB Bradshaw Rd at Old Placerville Rd (FS)	Priority: 1	Stop ID: 2824 10 on, 9 off
Secure ROW at 3427 DUZEL ROCK PL (APN 068-0310-074)	· ·	i.
Remove concrete wall		
Construct 4 x 6' concrete pad behind existing sidewalk		
Replace 70' of rolled curb and gutter w/ vertical curb and reinforced gutt	er	
Rebuild 5 x 70' of level sidewalk		
Cuntryroads Dr Harvey Jazze		



EB Linc Vill Dr & Explorer Dr (MB)	Priority: 2	Stop ID: 3789 15 on, 12 off
Secure ROW at 9738 LINCOLN VILLAGE DR (APN 068-0050-005-0000 Remove landscaping Construct 4 x 8' concrete pad behind existing sidewalk Relocate/remove sign and bench Install electrical connection Install new bench and new ped-scale lighting Replace 100' of rolled curb and gutter w/ vertical curb and reinforced gut		
Rebuild 5 x 100' of level sidewalk		



EB Linc Vill Dr & Draco Dr (MB)	Priority: 2	Stop ID: 3790 17 on, 28 off
Secure ROW at 9838 LINCOLN VILLAGE DR (APN 068-0060-011-0000)	
Remove landscaping		
Construct 4 x 12' concrete pad behind existing sidewalk Install electrical connection		
Install new bench and new ped-scale lighting		
Replace 100' of rolled curb and gutter w/ vertical curb and reinforced gut	ter	
Rebuild 4 x 100' of level sidewalk		

WB Linc Vill Dr & Virgo St (FS)	Priority: 1	Stop ID: 2820 12 on, 6 off
Secure ROW at 3432 VIRGO ST (APN 068-0083-002-0000) Construct 4 x 6' concrete pad behind existing sidewalk Add No Parking Sign Replace 80' of rolled curb and gutter w/ vertical curb and reinforced gutt Rebuild 4 x 80' of level sidewalk	er	

EB Linc Vill Dr & Redstone Dr (FS)	Priority: 1	Stop ID: 3791 9 on, 16 off
Secure ROW at 9900 LINCOLN VILLAGE DR (APN 068-0091-039-0000 Construct 2 x 6' concrete pad behind existing sidewalk Install new pole approximately 40' from corner and relocate existing bus Install new pole approximately 65' from corner and install new No Parkin Relocate sign, add No Parking Sign Replace 100' of rolled curb and gutter w/ vertical curb and reinforced gu Rebuild 4 x 100' of level sidewalk	stop sign ng sign	
	Virgo St	
Redstone Dr		

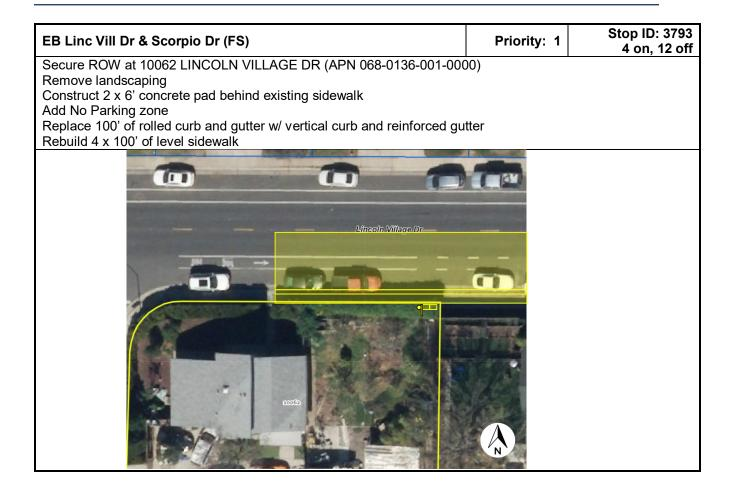
EB Linc Vill Dr & Aries Way (MB)	Priority: 1	Stop ID: 3785 2 on, 2 off
Secure ROW at 9948 LINCOLN VILLAGE DR (APN 068-0091-013-000	0)	
Construct 2 x 6' concrete pad behind existing sidewalk		
Relocate sign, add no parking sign Replace 40' of rolled curb and gutter w/ vertical curb and reinforced gutter	or	
Rebuild 4 x 40' of level curb		
Rebuild 4 x 40 of level curb		

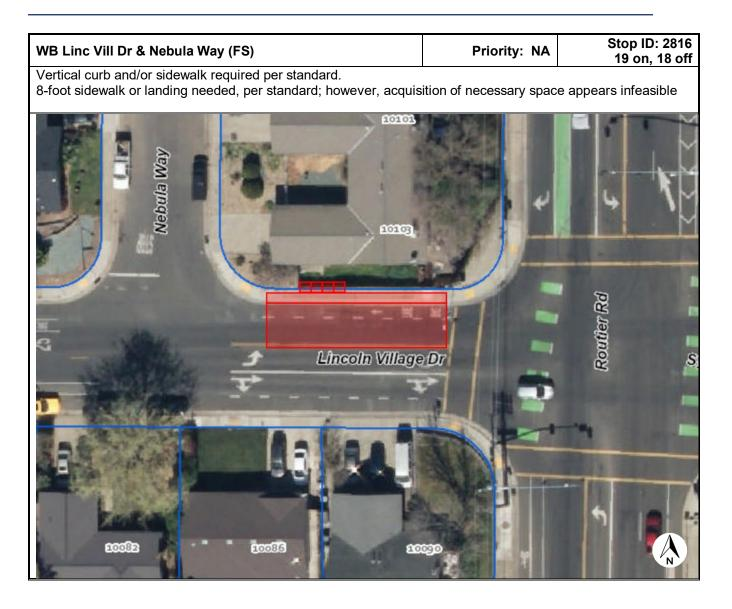
WB Linc Village Dr & Aries Way (MB)	Priority: 1	Stop ID: 2819 1 on, 2 off
Secure ROW at 9957 Lincoln Village Drive (APN 068-0084-009-0000) Remove landscaping Construct 2 x 6' concrete pad behind existing sidewalk Replace 25' of rolled curb and gutter w/ vertical curb and reinforced gutt Rebuild 4 x 25' of level curb	er	

EB Linc Vill Dr & Astral Dr (MB)	Priority: 1	Stop ID: 3792 5 on, 37 off
Secure ROW at 3501 Astral Drive (APN 068-0075-001-0000)		
Construct 2 x 6' concrete pad behind existing sidewalk		
Add No Parking sign		
Replace 80' of rolled curb and gutter w/ vertical curb and reinforced gutter	er	
Rebuild 4 x 80' of level curb		
thrach tallage or		
IEET (

WB Linc Vill Dr & Explorer Dr (FS)	Priority: 1	Stop ID: 2818 31 on, 6 off
Secure ROW at 9989 LINCOLN VILLAGE DR (APN 068-0072-020-0000 Construct 4 x 12' concrete pad behind existing sidewalk Construct 8' shelter Relocate/remove sign and bench Add No Parking sign Add digital sign Install new bench and new ped-scale lighting Replace 100' of rolled curb and gutter w/ vertical curb and reinforced gu		
Rebuild 4 x 100' of level sidewalk		

WB Linc Vill Dr & Atomic Ct (FS)	Priority: 1	Stop ID: 2817 6 on, 0 off
Secure ROW at 10039 ATOMIC CT (APN 068-0135-029-0000)		
Construct 4 x 16' concrete pad behind existing sidewalk		
Relocate sign, add No Parking sign Replace 90' of rolled curb and gutter w/ vertical curb and reinforced gutt	er	
Rebuild 4 \times 90' of level sidewalk		
Rebuild 4 X 90' of level sidewalk	Atomic ci	
	N	





SB Routier Rd & Vanguard Dr (FS)	Priority: 4	Stop ID: 4215 32 on, 9 off
Secure ROW at 10065 VANGUARD DR (APN 068-0091-039-0000) Construct 4 x 16' concrete pad behind existing sidewalk Construct 12' shelter		
Install bench and pedestrian scale lighting Install digital sign		

NB Routier Rd & Ellenwood Ave (NS)	Priority: 2	Stop ID: 3796 5 on, 26 off
Relocate stop 200' south Secure ROW at 3401 ROUTIER RD (APN 077-0200-017)		
Construct 4 x 16' concrete pad behind existing sidewalk Replace 50' of rolled curb and gutter w/ vertical curb and reinforced gutt	or	
Rebuild 6 x 50' of level sidewalk		
Install bench on pad		

NB Routier Rd & Rockingham Dr (MB)	Priority: 1	Stop ID: 5250 6 on, 35 off
Secure ROW at 3307 ROUTIER RD (APN 077-0191-012-0000) Construct 4 x 6' concrete pad behind existing sidewalk Add No Parking sign Replace 100' of rolled curb and gutter w/ vertical curb and reinforced gu Rebuild 4 x 100' of level sidewalk	tter	,

EB Rockingham Dr & Gould Way (NS)	Priority: 1	Stop ID: 3798 10 on, 5 off
Secure ROW at 3300 GOULD WAY (APN 077-0191-030-0000)		
Construct 2 x 6' concrete pad behind existing sidewalk Relocate sign and add No Parking sign		
Replace 100' of rolled curb and gutter w/ vertical curb and reinforced gu	tter	
Rebuild 4 x 100' of level sidewalk		
Rebuild 4 x 100 of level sidewalk		
	N	

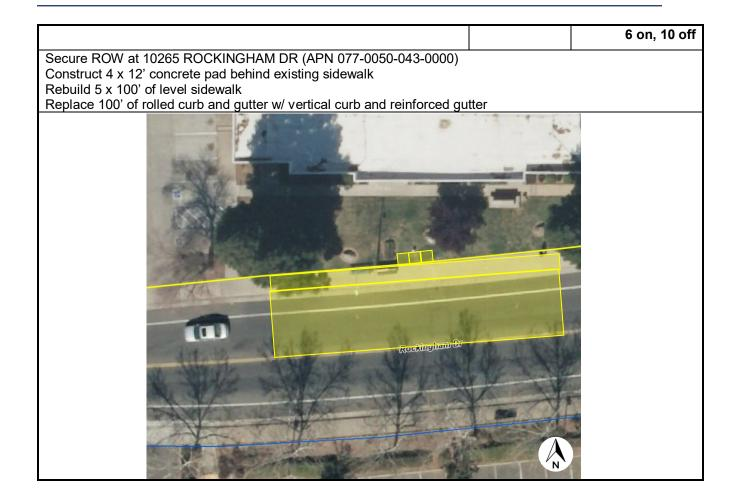
WB Rockingham Dr & Gould Way (NS)	Priority: 1	Stop ID: 4217 6 on, 8 off
Secure ROW at 3289 GOULD WAY (APN 077-0250-062-0000)	·	
Construct 2 x 6' concrete pad behind existing sidewalk Add No Parking sign		
Replace 100' of rolled curb and gutter w/ vertical curb and reinforced gu	tter	
Rebuild 4 x 100' of level sidewalk		

WB Rockingham Dr & Glenmoor Dr (NS)	Priority: 1	Stop ID: 4214 13 on, 4 off
Secure ROW at 3241 SMITHLEE DR (APN 077-0310-022-0000) Construct 4 x 8' concrete pad behind existing sidewalk Replace 100' of rolled curb and gutter w/ vertical curb and reinforced gu Rebuild 4 x 100' of level sidewalk	tter	
Rebuild 4 x 100' of level sidewalk	Roctifiction Dr	
	A	

EB Rockingham Dr & Glenmoor Dr (MB)	Priority: 1	Stop ID: 3799 5 on, 15 off
Secure ROW at 10194 ROCKINGHAM DR (APN 077-0310-023-0000) Construct 2 x 6' concrete pad behind existing sidewalk		
Add No Parking sign		
Replace 100' of rolled curb and gutter w/ vertical curb and reinforced gu	tter	
Rebuild 4 x 100' of level sidewalk		

WB Rockingham Dr & Country Way (NS)	Priority: 1	Stop ID: 4213 4 on, 5 off
Secure ROW at 10249 COUNTRY WAY (APN 077-0270-048-0000) Construct 4 x 6' concrete pad behind existing sidewalk Add No Parking sign Replace 100' of rolled curb and gutter w/ vertical curb and reinforced gu	tter	
Rebuild 4 x 100' of level sidewalk	am Dr	

EB Rockingham Dr & Nut Plains Dr (NS)	Priority: 1	Stop ID: 3800 6 on, 8 off
Secure ROW at 3300 NUT PLAINS DR (APN 077-0270-005-0000) Construct 2 x 6' concrete pad behind existing sidewalk Add No Parking sign Replace 100' of rolled curb and gutter w/ vertical curb and reinforced gu Rebuild 4 x 100' of level sidewalk	tter	
Replace 100' of rolled curb and gutter w/ vertical curb and reinforced gutebuild 4 x 100' of level sidewalk	tter	
WB Rockingham Dr & Countryside Way (MB)	Priority: 2	Stop ID: 4211



EB Rockingham Dr & Old Placerville Rd (MB)	Priority: 2	Stop ID: 3801 2 on, 2 off
Secure ROW at 10294 ROCKINGHAM DR (APN 077-0050-046-0000) Construct 4 x 12' concrete pad behind existing sidewalk		
2500		
Rockingham D	r	

EB Rockingham Dr & Mather Field Rd (MB)	Priority: 2	Stop ID: 3802 3 on, 4 off
Secure ROW at 10376 ROCKINGHAM DR (APN 077-0400-002-0000) Construct 4 x 12' concrete pad behind existing sidewalk		
Construct 4 x 12' concrete pad behind existing sidewalk	n Dr	

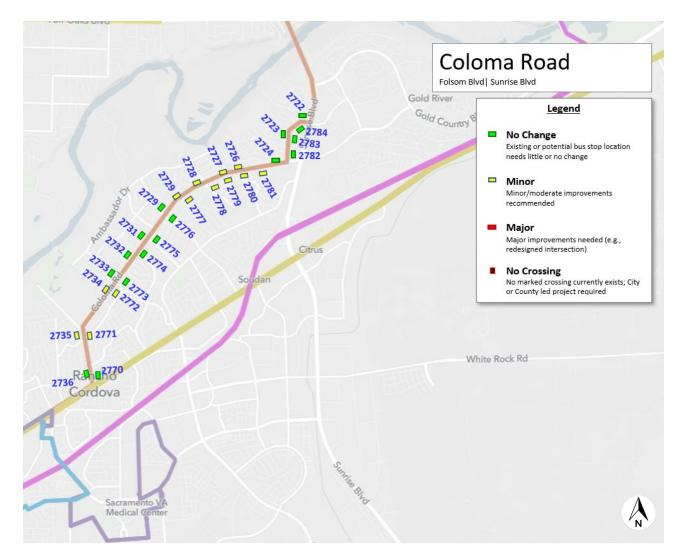
WB Rockingham Dr & Mather Field Rd (MB)	Priority: 2	Stop ID: 4210 15 on, 51 off
Secure ROW at 10361 ROCKINGHAM DR # 400 (APN 077-0040-052-0 Construct 4 x 16' concrete pad behind existing sidewalk Install bench	000)	
Replace 100' of rolled curb and gutter w/ vertical curb and reinforced gu	ter	
Teplace for on folied carb and gater with ended carb and reinfolded gater with the second sec		
	N	

•	Stop ID: 3852 55 on, 18 off

WB Mather Lrs & Bay 3	Priority: 1	Stop ID: 323 161 on, 200 off
Add digital sign		
P P P P P P P P P P P P P P P P P P P		

Corridor #36 Coloma Rd Folsom Blvd to Sunrise Blvd

Jurisdiction: Rancho Cordova



Corridor Length: 3 miles

Number of Stops: 16 – No Changes Needed 13 – Minor/Moderate Changes Recommended 0 – Major Changes Needed – Not Currently Feasible 0 – crossings needed

Total Cost:

\$480,000	Design, project approvals
\$831,000	Construction
\$1,311,000	Total

Corridor Priority Score: 3.8

EB Coloma Rd & Vehicle Dr (MB)	Priority: 2	Stop ID: 2781 2 on, 22 off
Secure ROW at 11020 COLOMA RD (APN 058-0261-002) Construct 4 x 16' pad behind existing s/w Rebuild 4 x 100' sidewalk Replace 100' of rolled curb with reinforced vertical curb Repave 10 x 100' of roadway from gutter to first lane line. Install new pole and relocate existing bus stop sign to new pole		
	home Rd	Color
Coloma Rd Coloma Rd	Coloma Rd	
Suntise Meede Apening	ws ats	

EB Coloma Rd & Bridlewood Dr (FS)	Priority: 4	Stop ID: 2780 3 on, 11 off
Secure ROW at (APN 058-0350-001) Relocate stop 100' east Construct 4' x 16' concrete pad behind existing s/w Rebuild 4' x 100' sidewalk Replace 100' of rolled curb with reinforced vertical curb Repave 10' x 100' of roadway from gutter to first lane line. Install new pole and relocate existing bus stop sign to new pole		
	F	Coloma Rd
		Contraction of the second seco

WB Coloma Rd & Truckee River Dr (FS)	Priority: 2	Stop ID: 2726 12 on, 1 off
Replace sidewalk with new 8' x 80' sidewalk Replace rolled curb with vertical curb total length 80' Replace storm drain Repave roadway 18' x 100' Install new pole and relocate existing bus stop sign to new pole		
		Thuckee River Dr
Coloma Rd		
		Sundaja

WB Coloma Rd & Benita Dr (FS)	Priority: 3	Stop ID: 2727 14 on, 4 off
Install new pole 60 feet west of existing bus stop sign Relocate existing bus stop sign to new pole Construct 2 x 16' pad behind s/w at new pole Install new bench	11	
	Bennta Dr	
the second secon	Coloma	IRd
	Co.	
		ARTHON SO SALED IN

EB Coloma Rd & Hermosa Ct (MB)	Priority: 2	Stop ID: 2779 5 on, 5 off
Secure ROW at 10894 COLOMA RD (APN 058-0241-031) Install 4 x 12' concrete pad behind existing s/w Install new bench Install new pole and relocate existing bus stop sign to new pole	L L	
	T	
	Coloma Rd	
		- Ed
	0	
	Heimos	Ct IRAN

EB Coloma Rd & El Manto Dr (FS)	Priority: 4	Stop ID: 2778 6 on, 25 off
Secure ROW at 10864 COLOMA RD (APN 058-0241-022) Relocate stop approx. 60' to east to utilize natural shade Construct 4 x 12' concrete pad behind existing s/w Construct new non-retaining curb around perimeter of pad (4 x 12 Install new pole and relocate existing bus stop sign to new pole	2 x 4 = 20')	
E Coloma Re		
		AN

WB Coloma Rd & El Manto Dr (FS)	Priority: 4	Stop ID: 2728 22 on, 7 off
Secure ROW at 10835 COLOMA RD (APN 056-0212-0130-001) Construct 4 x 16' concrete pad behind existing s/w Rebuild 20'x4'x4' of existing fence around new pad Install 12' shelter and electrical connection		
	Coloma Rd	
	CEEPE	
	TEN-	ALE AN

EB Coloma Rd & Benita Dr (MB)	Priority: 2	Stop ID: 2777 13 on, 29 off
Secure ROW at 2201 BENITA DR (APN 058-0052-001) Construct new 4 x 16' concrete pad behind existing s/w Rebuild 20'x4'x4' of existing fence around new pad Install bench		
Coloma Rd		

WB Coloma Rd & Benita Dr 1 (MB)	Priority: 6	Stop ID: 2729 25 on, 5 off
Secure ROW at 10721 COLOMA RD (APN 056-0260-001) Relocate stop approx. 90' east Construct new 4 x 16' concrete pad behind existing s/w Install new 12' shelter and electrical connection		
		CO

EB Coloma Rd & Ananda Ln (MB)	Priority: 7	Stop ID: 2772 41 on, 35 off
Secure ROW at 10444 COLOMA RD (APN 057-0020-024) Install new pole and bus stop sign Construct 4x20' concrete pad behind existing s/w Install 12' shelter and electrical connection		
Compet		

WB Coloma Rd & Chase Dr (MB)	Priority: 5	Stop ID: 2734 35 on, 49 off
Secure ROW at 10439 COLOMA RD (APN 056-0230-009) Relocate rear 16' fence section back 4' Construct additional 4 x 16' concrete existing pad Construct new non-retaining curb around perimeter of pad (4 x 12 Install new 12' shelter and electrical connection Install new digital sign	2 x 4 = 20')	
	Colonado	
	C // Lesse	

WB Coloma Rd & Dolcetto Dr (NS)	Priority: 4	Stop ID: 2735 23 on, 4 off
Construct sidewalk extension 2 x 120' Install new 12' shelter and electrical connection Install sign pole and new bus stop sign (currently missing)		
	Dolecol	

EB Coloma Rd & Dolcetto Dr (MB)	Priority: 5	Stop ID: 2771 14 on, 20 off
Secure ROW at 10350 COLOMA RD (APN 057-0020-031) Construct new 4 x 12' pad behind existing s/w Install bench Install new sign pole and add bus stop sign to new pole		

Corridor #37 Kilgore Rd Folsom Blvd to International Dr

Jurisdiction: City of Rancho Cordova



Corridor Length: 1.4 miles

Number of Stops:


- 4 no changes
- 3 Minor/Moderate Changes Recommended
- 0 Major Changes Needed Not Currently Feasible
- 0 crossings needed

Total Cost:

\$68,500	Design, project approvals
\$65,000	Construction
\$133,500	Total

Corridor Priority Score: 4.00

Kilgore Rd & Sun Center	Dr (NB)	Priority: 4	Stop ID: New
Secure ROW at 2945 Kilg Construct new 6 x 16' con Construct 28' retaining cur Install new pole and Bus S		of driveway	
Kilgore Rd			



Kilgore Rd & Trade Center (NB)	Priority: 4	Stop ID: New
Secure ROW at 2807 Kilgore Rd (APN 072-0223-001)		
Construct new 4 x 16' concrete pad behind existing sidewalk		
Install new pole and Bus Stop sign 100' from crosswalk		
	And in case of the local division of the loc	
	A BULL PROPERTY	
	22	A DESCRIPTION OF
		A A A
A A A A A A A A A A A A A A A A A A A	Chief - Light C	and the second
		and the second
		and the second
× //		The Print of the
		and a state
		and the second
		100 - 5 - 6 - 6 - 6 - 6 - 6 - 6 - 6 - 6 - 6
		and the second
ATTEORE PER		States 1 The
Tep.		Participant'
111111111111111111111111111111111111111		
		and the second
		and the second
		5
		-
	1 12	RA ascente
	and the second	5

Corridor #38 5th Street, Vallejo Way Broadway to Riverside Blvd

Jurisdiction: City of Sacramento

Corridor Length: 1.0 miles



SacRT does not currently operate service on 5th Street, south of Broadway, however, there is a recognized demand for transit service to this area, both for residents and to Health Professions High School. Although currently served by SmaRT Ride microtransit, it is a pilot program, without permanent funding. The closest fixed-route service is on Broadway. Route 11 buses stop on Broadway at 5th Street, approximately 0.5 miles from the high school, and provide service south to Land Park and Sacramento City College and north to Downtown Sacramento and Natomas. Route 51 buses to Downtown Sacramento stop on 8th Street (0.7 miles) and buses to South Sacramento stop at 10th Street (0.8 miles). Many residents reside south of the high school and have to walk an additional 0.1 to 0.2 miles to catch a fixed-route bus.

Despite the demand for transit on 5th Street, the area is difficult to serve, and impossible to serve efficiently, due to lack of any operable through east/west streets. Vallejo Way is a through street, from 5th Street to Riverside Blvd, and offers the most logical option for a bus route; however, Vallejo Way is narrow, with speed bumps, and is residential in character, posing compatibility issues with regular full-size bus service operating throughout the day.

Vallejo Way at 10th Street, Facing West



The intersection of Vallejo Way and Riverside Blvd would also likely need major alterations. For example, unprotected left turns from northbound Riverside onto westbound Vallejo Way could be difficult for a full-size bus during hours of busy traffic. Right turns from eastbound Vallejo Way onto southbound Riverside Blvd may also have insufficient turn radius.

Major alterations to Vallejo Way and the intersection of Vallejo Way and Riverside Blvd would require not only extensive design costs, but would need significant community involvement and acceptance.

Without an operable east/west corridor, fixed-route bus service on 5th Street, south of Broadway, would necessarily be a dead-end or spur, i.e., it would not be a through route. SacRT standards and industry norms are to avoid spurs or dead-ends, due to the inherent inefficiency of such designs. Best case scenario, a spur or dead-end could be the terminal or end point of a route; however, the 5th Street area is not necessarily a natural or logical end point for any SacRT bus routes. Moreover, the end point of a bus route should be in an area that is appropriate for a bus to be parked for 10 to 20 minutes, with an operator restroom. These conditions are not in place at the southern end of 5th Street (i.e., near Vallejo Way).

SacRT formerly operated fixed-route bus service in this way with Route 38, however, the route design did not adhere to route design principles and was consequently redesigned to better conform with best practices in route design, as part of SacRT's network redesign project in 2019 (i.e., SacRT Forward).

Although fixed-route bus service on 5th Street, south of Broadway, has several obstacles, the demonstrated demand for transit necessitates an examination of the concrete steps that would be needed, should SacRT choose, in the future, to operate fixed-route bus service on this corridor. At a minimum a bus stop would be needed on northbound 5th Street, far side of McClatchy Way, which would require construction of a concrete pad behind the existing sidewalk.

On southbound 5th Street, several inactive bus stops, which were served by the former Route 38, would also need to be reactivated. Since they were last active, the area has been developed, so sidewalk and parking conditions may have changed and need alteration.

Corridor #39 34th Street Broadway to T Street

Jurisdiction: City of Sacramento



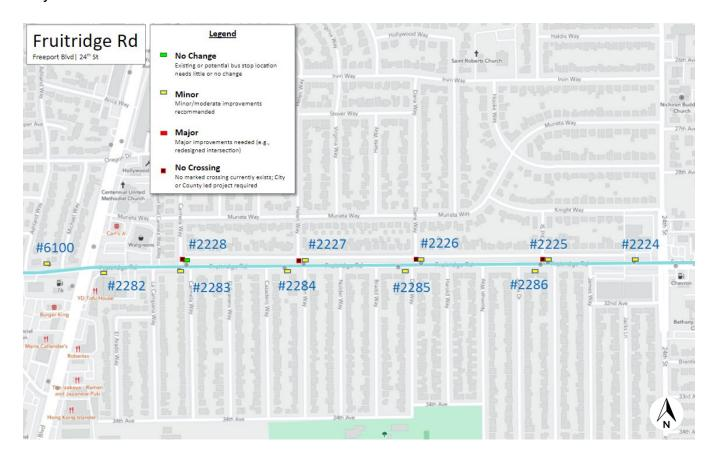
Corridor Length: 0.6 miles

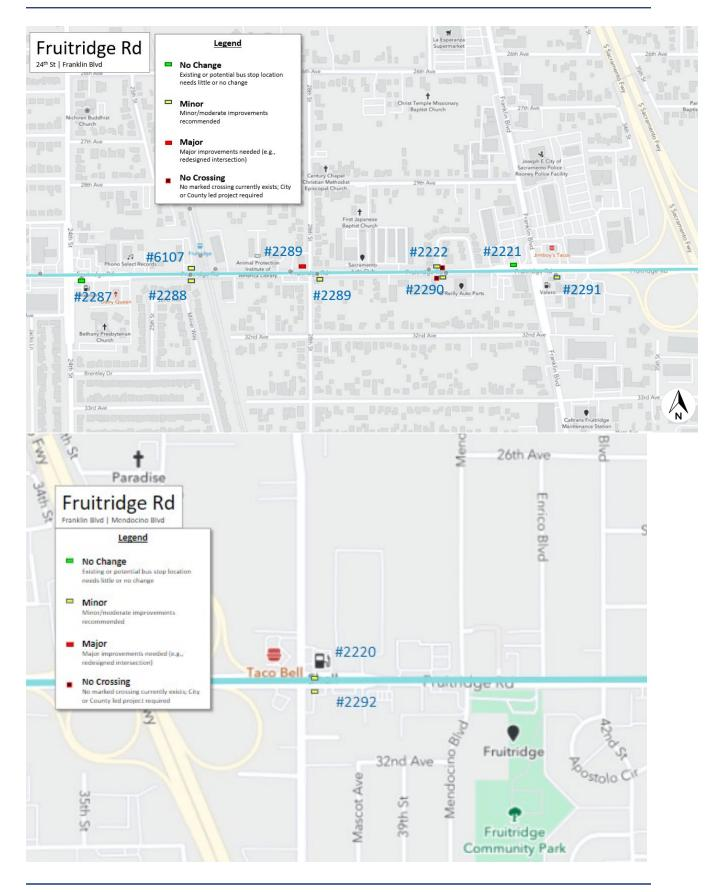
Notes:

The 34th Street corridor was originally included as a focus corridor in the project scoping stage based on community input from the Community Survey. However, this segment is covered by the City of Sacramento's <u>34th Street Rehabilitation Study</u> that includes active transportation and safety improvements, as well as bus stop improvements that SacRT provided input on. In effort to avoid duplication with other jurisdictions, bus stop designs along this corridor have been removed from the Bus Stop Improvement Plan.

Corridor #40 Fruitridge Rd Freeport Blvd to 24th Street

Jurisdiction: City of Sacramento





Corridor Length: 1.75 miles

Number of Stops: 3 – No Changes Needed 18 – Minor/Moderate Changes Recommended 1 – Major Changes Needed – Not Currently Feasible 5 – crossings needed


Total Cost:

\$619,000	Design, project approvals
\$1,168,000	Construction
\$1,787,000	Total


Notes:

Corridor Priority: 3.3

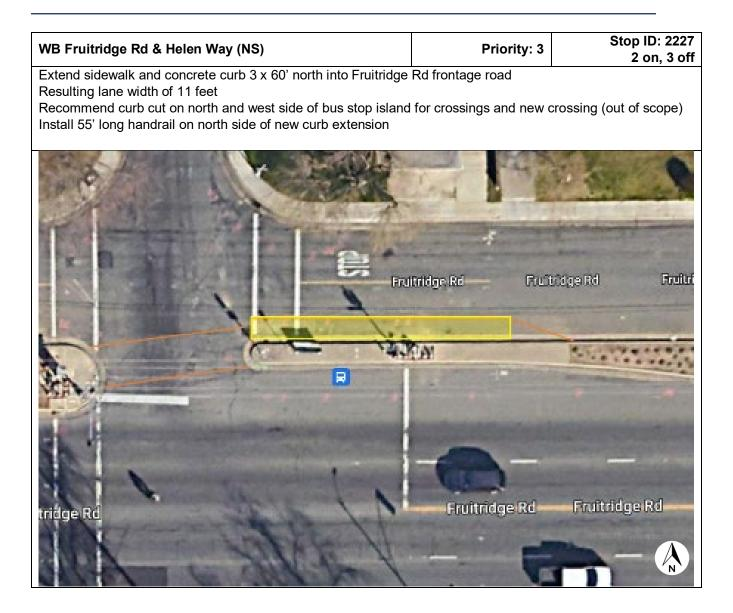
WB Fruitridge Rd & Michael Wy (FS)	Priority: 1	Stop ID: 6100 7 on, 12 off
Secure ROW at 5540 Michael Way (APN 017-0244-012) Construct new 4 x 16' concrete pad behind sidewalk Replace 3 x 55' rolled curb/gutter w/ new vertical curb/gutter Repave 16 x 55' area adjacent to new curb/gutter Rebuild 4 x 55' level sidewalk Install pedestrian scale lighting		
5540	Michael Way	
	Michael Way	
ge Rd Fruitridge Rd Fruitr	ridge Rd	Fruitridge Rd
idge Rd Fruitridge Rd - F	ruitridge Rd	Fruitridge Rd
idge Rd - Fruitridge Rd - F		



EB Fruitridge Rd & Carmela Way (NS)	Priority: 3	Stop ID: 2283 1 on, 1 off
Construct new 4 x 16' concrete pad behind sidewalk Replace 3 x 100' rolled curb/gutter w/ new vertical curb/gutter Repave 17 x 100' area adjacent to new curb/gutter Rebuild 5 x 100' level sidewalk	r	
5532 1921		Talling Street
5601	500	




EB Fruitridge Rd & Helen Way (NS)	Priority: 3	Stop ID: 2284 1 on, 3 off
Construct new 4 x 16' concrete pad behind sidewalk Replace 3 x 100' rolled curb/gutter w/ new vertical curb/gutter Repave 17 x 100' area adjacent to new curb/gutter Rebuild 5 x 100' level sidewalk	L L	
	· /	1
	The second	
	TR	-
and a state of the	A LAN	
		il i
	Carrien.	
	And a stand of the second	N






WB Fruitridge Rd & Dana Way (NS)	Priority: 3	Stop ID: 2226 1 on, 0 off
Extend sidewalk and concrete curb 3 x 60' north into Fruitridge Resulting lane width of 11 feet Recommend curb cut on north and west side of bus stop island Install 55' long handrail on north side of new curb extension	-	crossing (out of scope)
		Lan J
runnige Ed Forbuildge Rd Forbridge Rd Fra	intidge Rid (FileItatid	ge Rd Fruitidge Rd
		2000000
Fruitridge Rd Fruitridge Rd Fruit	ridge Rd Fruitridge	Rd Fruitridge Rd
X		


EB Fruitridge Rd & 23rd St (NS)	Priority: 2	Stop ID: 2286 2 on, 1 off
Secure ROW at 5600 23 rd St (APN 025-0062-001) Construct new 4 x 16' concrete pad behind sidewalk Replace 3 x 60' rolled curb/gutter w/ new vertical curb/gutter Repave 18 x 60' area adjacent to new curb/gutter Rebuild 5 x 60' level sidewalk Recommend a new crossing and 4 curb cuts (out of scope)		
		3
ridge Rd Fruitridge Rd Fruitridge Rd Fruitridge	Rd Fruitridge Rd	Fruitridge Rd F
	tridge Rd Fruitridge Rd	Fruitridge Rd F
d	- North - Nort	A A

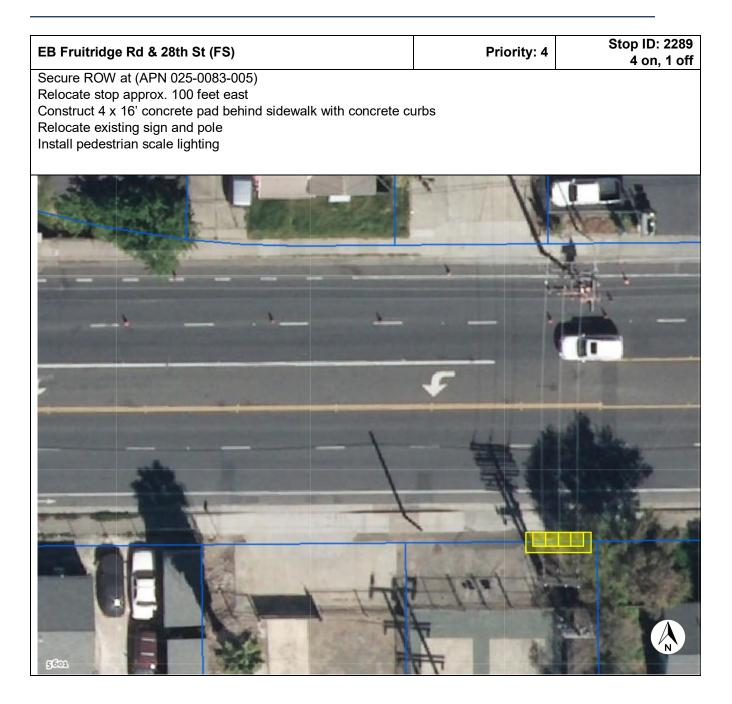




Fruitridge Rd & 28th St	Priority: 8	Stop ID: 2288 101 on, 36 off
Construct new 4 x 32' concrete pad behind sidewalk Install new 16' shelter and electrical connection Install new trash receptacle Install pedestrian scale lighting		
Fruitridge Rd Fruitridge Rd Fruitridge Rd Fruitridge	e Rd Fruitridge Rd	

WB Fruitridge Rd & Fruitridge Lrt (FS)	Priority: 5	Stop ID: 6107 36 on, 106 off
Install new 16' shelter and electrical connection		
		EK
		1
1100 mar	111	
	7	
d Fruitridge Rd Fruitridge Rd Fruitridge Rd Fruit	ridge Rd Fruitridge Rd	
		X- II
	The second	





WB Fruitridge Rd & St Josephs Dr (FS)	Priority: 4	Stop ID: 2222 1 on, 0 off
Secure ROW at 3000 Saint Josephs Dr (APN 019-0221-038) Construct new 4 x 16' concrete pad behind sidewalk Consider new crossing or relocating bus stop (out of scope)	<u> </u>	
	Storepts	
d Fruitridge Rd Fruitridge Rd Fruitrid	St Josephs Dr	ge Rd Fruitridg
Evergreen Memorial Sacramento Inc		

EB Fruitridge Rd & St Josephs Dr (FS)	Priority: 4	Stop ID: 2290 2 on, 2 off
Secure ROW at 3050 Fruitridge Rd (APN 025-0091-007) Construct new 4 x 16' concrete pad behind sidewalk		
	St dosoft S	
d Fruitridge Rd Fruitridge Rd Fruitridge	St Josephs Or De Rd Fruitrid	ge Rd Fruitridg
Evergreen Memorial Sacramento Inc		

WB Fruitridge Rd & Franklin Blvd (FS)	Priority: 3	Stop ID: 2291 12 on, 4 off
Install new bench Install bollards or concrete curb around 4 x 8' bench pad		
	-	
	1	
	7.	
	1	
	Terre Terre	
	ALL ALL	
gân	· 114	
	A Providence	
	· · · · ·	
a line in the		

