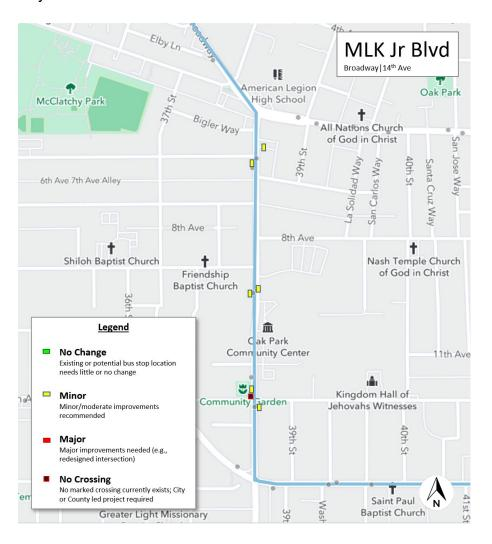
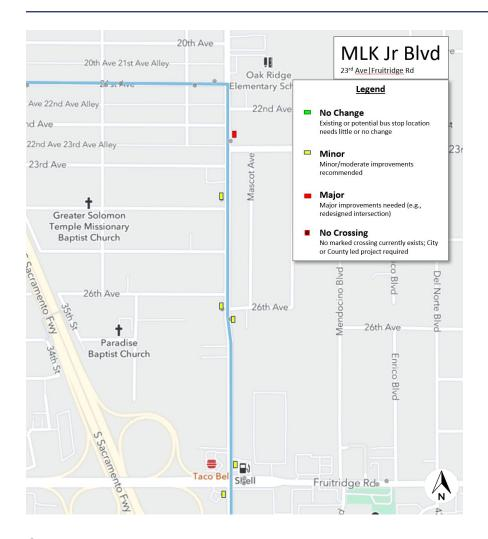
Corridor #41 Martin Luther King Jr Blvd

Broadway to Fruitridge Rd

Jurisdiction: City of Sacramento





Corridor Length:

1.5 miles

Number of Stops:

- 0 No Changes Needed
- 11 Minor/Moderate Changes Recommended
- 1 Major Changes Needed Not Currently Feasible
- 1 crossings needed

Total Cost:

\$184,500	Design, project approvals
\$212,000	Construction
\$396,500	Total

Corridor Priority: 3.3

NB MLK Jr Blvd and Broadway (FS)

Priority: 2

Stop ID: 2612
12 on, 9 off

Secure ROW at 3101 MLK Jr Blvd (APN 014-0171-024) Construct new 4 x 16' concrete pad Install new bench




SB M L King Jr Blvd & 7th Ave (FS)

Priority: 2

Stop ID: 1933
4 on, 8 off

Secure ROW at 3114-3108 MLK Jr Blvd (APN 013-0302-040)
Construct new 4 x 16' concrete pad



NB M L King Jr Blvd & 9th Ave (MB)

Priority: 5

Stop ID: 2611
11 on, 5 off

Secure ROW at 3425 MLK Jr Blvd (APN 014-0202-022) Construct new 4 x 16' concrete pad behind sidewalk Install a new 8' transit shelter and bench



SB M L King Jr Blvd & 9th Ave (MB)

Priority: 4

Stop ID: 1934
10 on, 10 off

Secure ROW at 3425 MLK Jr Blvd (APN 014-0202-022)
Construct new 4 x 16' concrete pad behind sidewalk
Install a new 8' transit shelter and bench

Consider new crossing or relocating bus stop (out of scope)



SB M L King Jr Blvd & 12th Ave (NS)

Priority: 5

Stop ID: 1935
3 on, 4 off

Relocate nearside 12th Ave – appx. 100 feet

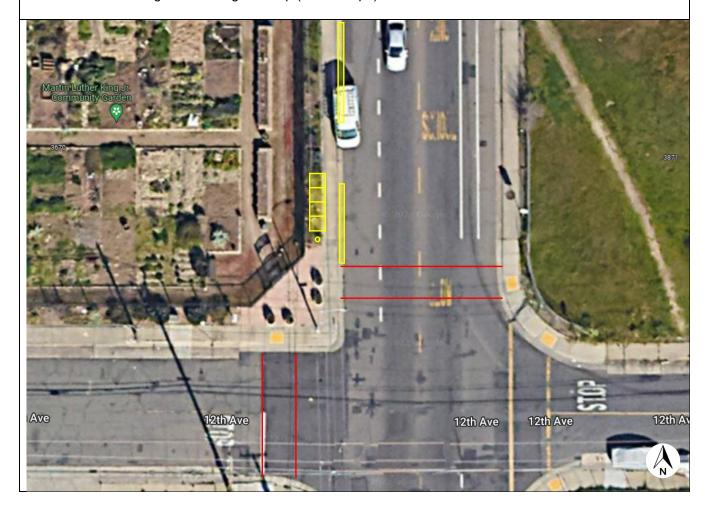
Secure ROW at 3668 MLK Jr. Blvd (APN 013-0403-044)

Construct new 4 x 16' concrete pad behind sidewalk

Replace existing 20' driveway curb cut with new vertical curb/gutter

Replace existing 25' driveway curb cut with new vertical curb/gutter

Consider new crossing or relocating bus stop (out of scope)



NB M L King Jr Blvd & 12th Ave (FS)

Priority: 2

Stop ID: 2610
10 on, 11 off

Secure ROW at 3701 MLK Jr. Blvd (APN 014-0261-025) Construct new 4 x 16' concrete pad behind sidewalk Install new bench

Consider new crossing or relocating bus stop (out of scope)



NB M L King Jr Blvd & 23rd St (FS) Priority: NA

13 on, 13 off

Stop ID: 2609

8-foot sidewalk or landing needed, per standard; however, acquisition of necessary space appears infeasible Consider new crossing or relocating bus stop (out of scope)



 SB M L King Jr Blvd & 24th Ave (FS)
 Priority: 4
 Stop ID: 2585

 5 on, 5 off

Relocate far side 24th Ave Secure ROW at 3823 24th Ave (APN 022-0024-017) Construct new 4 x 16' concrete pad behind sidewalk



NB M L King Jr Blvd & 26th Ave (NS)

Priority: 3

Stop ID: 2608
14 on, 5 off

Secure ROW at 5201 MLK Jr Blvd (APN 022-0300-020)
Construct new 4 x 16' concrete pad behind sidewalk
Install new bench




SB M L King Jr Blvd & 26th Ave (FS)

Priority: 1

Stop ID: 2586
5 on, 9 off

Secure ROW at 5126-5130 MLK Jr Blvd (APN 022-0290-001)
Construct new 4 x 16' concrete pad behind sidewalk
Install new post with sign.



NB M L King Jr Blvd & Fruitridge Rd (FS)

Priority: 4

Stop ID: 2607 14 on, 11 off

Secure ROW at 5551 MLK Jr Blvd (APN 022-0300-004)
Construct new 4 x 16' concrete pad behind sidewalk
Install a new 8' transit shelter and bench

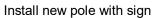



SB M L King Jr Blvd & Fruitridge Rd (FS)

Priority: 4

Stop ID: 2587
17 on, 14 off

Secure ROW at 3846 Fruitridge Rd (APN 026-0300-041)
Construct new 4 x 16' concrete pad behind sidewalk and bollards
Install a new 8' transit shelter and bench

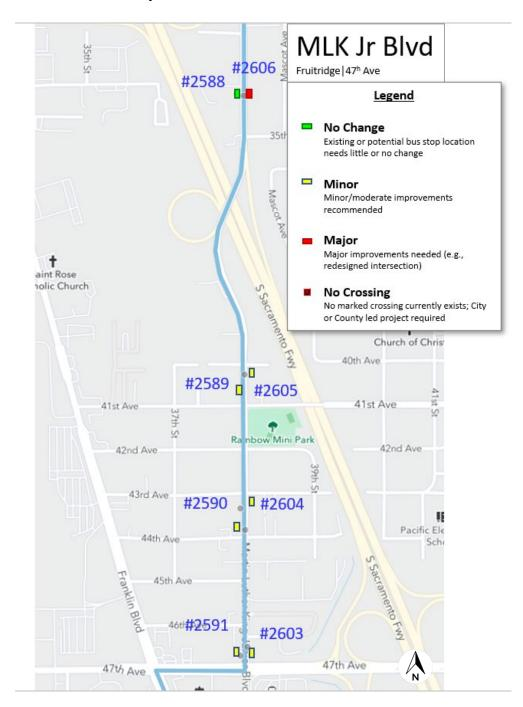




Corridor #42 Martin Luther King Jr Blvd

Fruitridge Rd to 47th Ave

Jurisdiction: Sacramento County



Corridor Length:

1 mile

Number of Stops:

- 1 No Changes Needed
- 6 Minor/Moderate Changes Recommended
- 1 Major Changes Needed Not Currently Feasible
- 0 crossings needed

Total Cost:

\$141,000	Design, project approvals
\$171,000	Construction
\$312,000	Total

Notes:

Corridor Priority: 6.0

NB M L King Jr Blvd & 32nd Ave (MB)

Priority: NA

Stop ID: 2606
2 on, 2 off

Vertical curb needed, per standard; however, ridership may not be sufficient to justify cost



NB M L King Jr Blvd & 41st Ave (FS)

Priority: 8

Stop ID: 2605
21 on, 19 off

Relocate bus stop to far side of intersection Secure ROW at 3821 41st Ave (APN 037-0027-053) Construct new 4' x 16' concrete pad behind sidewalk Install new 8' transit shelter and bench



 SB M L King Jr Blvd & 41st Ave (NS)
 Priority: 5
 Stop ID: 2589 12 on, 25 off

Secure ROW at 3811 41st Ave (APN 037-0011-072) Construct new 4' x 16' concrete pad behind sidewalk Install new pole and sign



NB M L King Jr Blvd & 44th Ave (NS)

Priority: 8

Stop ID: 2604
35 on, 14 off

Relocate stop to near-side to 43rd Ave – appx 200 feet Secure ROW at 6301 MLK Jr Blvd (APN 037-0181-009) Construct new 4' x 16' concrete pad behind sidewalk Install new pole and sign



 SB M L King Jr Blvd & 44th Ave (NS)
 Priority: 5
 Stop ID: 2590 11 on, 28 off

Secure ROW at 3815 44th Ave (APN 037-0173-018) Construct new 4' x 16' concrete pad behind sidewalk Install new bench

Install new pole and sign



SB M L King Jr Blvd & 47th Ave (NS)

Priority: 4

Stop ID: 2591
17 on, 18 off

Secure ROW at 3735 47th Ave (APN 037-0243-029)
Construct 4 x 16' concrete pad behind sidewalk
Replace 9'x34' driveway curb cut with sidewalk and vertical curb
Install new pole and sign
Install new bench



Stop ID: 2603 30 on, 22 off NB M L King Jr Blvd & 47th Ave (FS) Priority: 6

Relocate existing sign and pole.
Construct new 4' x 16' concrete pad behind sidewalk

Rebuild fencing

Install new 8' transit shelter and bench

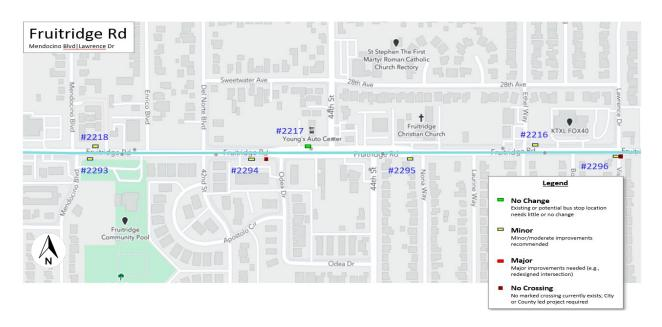


Corridor #43 Fruitridge Rd

Mendocino Blvd to Lawrence Dr

Jurisdiction:

Sacramento County



Corridor Length:

0.5 miles

Number of Stops:

- 1 No Changes Needed
- 6 Minor/Moderate Changes Recommended
- 0 Major Changes Needed Not Currently Feasible
- 2 crossings needed

Total Cost:

\$98,000	Design, project approvals
\$76,000	Construction
\$174,000	Total

Notes:


Corridor Priority: 4.0

WB Fruitridge Rd & Enrico Blvd (FS)

Priority: 4

Stop ID: 2218
10 on, 11 off

Secure ROW at 3999 Fruitridge Rd (APN 022-0232-030) Construct new 4 x 16' concrete pad




EB Fruitridge Rd & Mendocino Blvd (NS)

Priority: 5

Stop ID: 2293 12 on, 8 off

Secure ROW at 4000 Fruitridge Rd (APN 026-0041-027) Construct new 4 x 16' concrete pad Reinstall bench on pad



Stop ID: 2294 EB Fruitridge Rd & 42nd St Priority: 6 7 on, 6 off

Relocate stop approx. 250 feet east Secure ROW at 4250 Fruitridge Rd (APN 026-0281-002)

Construct new 4' x 32' concrete pad

Install new pole and sign

Relocate existing bench

Consider new crossing or relocating bus stop (out of scope)



WB Fruitridge Rd & 44th St (FS)

Install new bench Install pedestrian scale lighting

Fruitridge Rd

EB Fruitridge Rd & 44th St (FS)

Priority: 4

Stop ID: 2295
8 on, 22 off

Secure ROW at 5601 44th St (APN 026-0051-024) Construct new 4' x 16' concrete pad Install new pole and sign





EB Fruitridge Rd & Bonnie Mae Way (NS)


Priority: 3

Stop ID: 2296 3 on, 4 off

Secure ROW at 5600 Bonniemae Way (APN 026-0054-001) Construct new 4' x 16' concrete pad

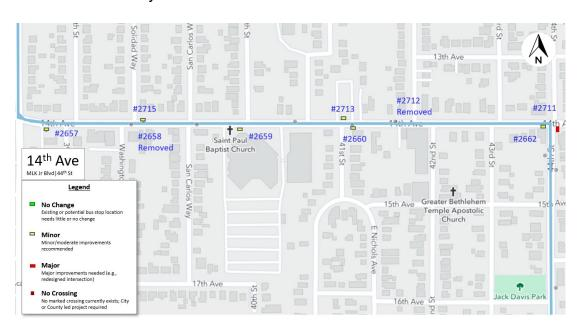
Install new pole and sign

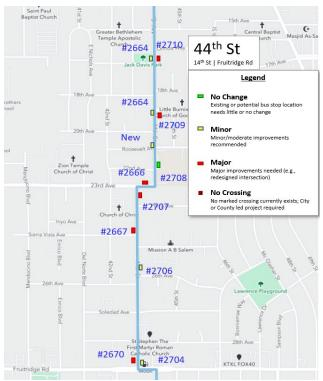
Consider new crossing or relocating bus stop (out of scope)



Corridor #44 14th Ave and 44th St MLK Blvd to Fruitridge Rd

Jurisdiction: Sacramento County







Corridor Length:

2.5 miles

Number of Stops:

- 3 No Changes Needed
- 20 Minor/Moderate Changes Recommended
- 12 Major Changes Needed Not Currently Feasible
- 0 crossings needed

Total Cost:

\$1,103,500	Design, project approvals
\$2,018,000	Construction
\$3,121,500	Total


Corridor Priority: 3.6

EB 14th Ave & 39th St (NS)

Priority: 1

Stop ID: 2657 4 on, 14 off

Secure ROW at 3902 39th St (APN 020-0071-034) Construct new 4 x 16' concrete pad behind sidewalk Install pedestrian scale lighting



WB 14th Ave & La Solidad Way (NS)

Priority: 1

Stop ID: 2715
8 on, 8 off

Secure ROW at 3831 La Solidad Way (APN 014-0263-017)

Construct new 4 x 16' concrete pad behind sidewalk

Replace 3 x 70' rolled curb/gutter w/ new vertical curb/gutter

Repave 17 x 70' area adjacent to new curb/gutter

Rebuild 6 x 70' level sidewalk

Relocate existing pole and sign

Rebuild fencing



EB 14th Ave & Washington Ave (FS)

Priority: NA

Stop ID: 2658
3 on, 2 off

Remove stop



EB 14th Ave & 40th St (NS)

Priority: 4

Stop ID: 2659
7 on, 8 off

Relocate stop to nearside of 40th st, approx. 150' to the east

Secure ROW at 3996 14th Ave (APN 020-0074-019)

Construct new 4 x 16' concrete pad behind sidewalk

Replace 3 x 100' rolled curb/gutter w/ new vertical curb/gutter

Repave 17 x 100' area adjacent to new curb/gutter

Rebuild 5 x 100' level sidewalk

Install new pole and sign

Install new bench



EB 14th Ave & 41st St (FS)

Priority: 4

Stop ID: 2660
7 on, 12 off

Relocate stop approx. 100 feet east

Secure ROW at 4140 14th Ave (APN 020-0083-001)

Construct new 4 x 16' concrete pad behind sidewalk

Replace 3 x 60' rolled curb/gutter w/ new vertical curb/gutter

Repave 17 x 60' area adjacent to new curb/gutter

Rebuild 4 x 60' level sidewalk

Remove existing pole

Relocate existing sign to existing light pole



WB 14th Ave & 42nd St (FS)

Priority: 3

Stop ID: 2712
6 on, 3 off

Relocate stop approx. 250' east

Secure ROW at 4145 14th Ave (APN 014-0272-039)

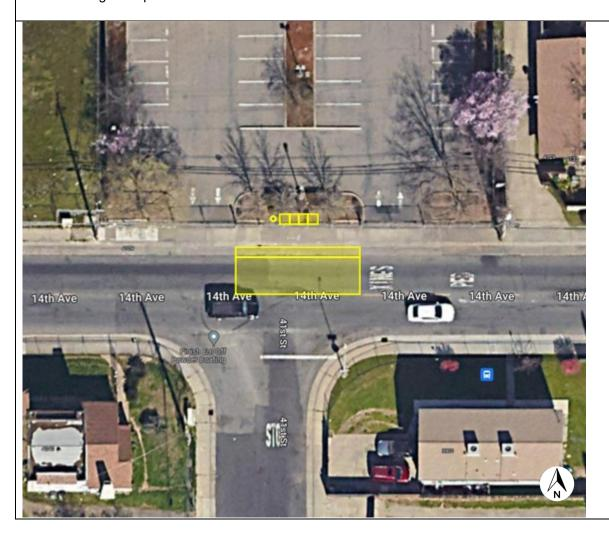
Construct new 4 x 16' concrete pad behind sidewalk

Replace 3 x 44' rolled curb/gutter w/ new vertical curb/gutter

Repave 14 x 44' area adjacent to new curb/gutter

Rebuild 6 x 44' level sidewalk

Install new sign and pole



SB 44th St & 14th Ave (NS)

Priority: 3

Stop ID: 2662
6 on, 11 off

Relocate stop approx. 160 north to 14th Ave

Secure ROW at 4330 14th Ave (APN 020-0087-005)


Construct new 4 x 16' concrete pad behind sidewalk

Replace 3 x 40' rolled curb/gutter w/ new vertical curb/gutter

Repave 17 x 40' area adjacent to new curb/gutter

Rebuild 5 x 40' level sidewalk

Install no parking sign, route sign, and pole



NB 44th St & 14th Ave (NS)

Priority: NA

Stop ID: 12345
5 on, 2 off

Vertical curb and/or sidewalk needed, per standard; however, ridership may not be sufficient to justify cost



SB 44th St & 18th Ave (NS)

Priority: 5


Stop ID: 2664
8 on, 15 off

Relocate stop approx. 350 feet north

Secure ROW at Jackson APN 020-0158-001

Construct new 4 x 16' concrete pad behind sidewalk and retaining walls as appropriate Install bench

Install new sign and pole



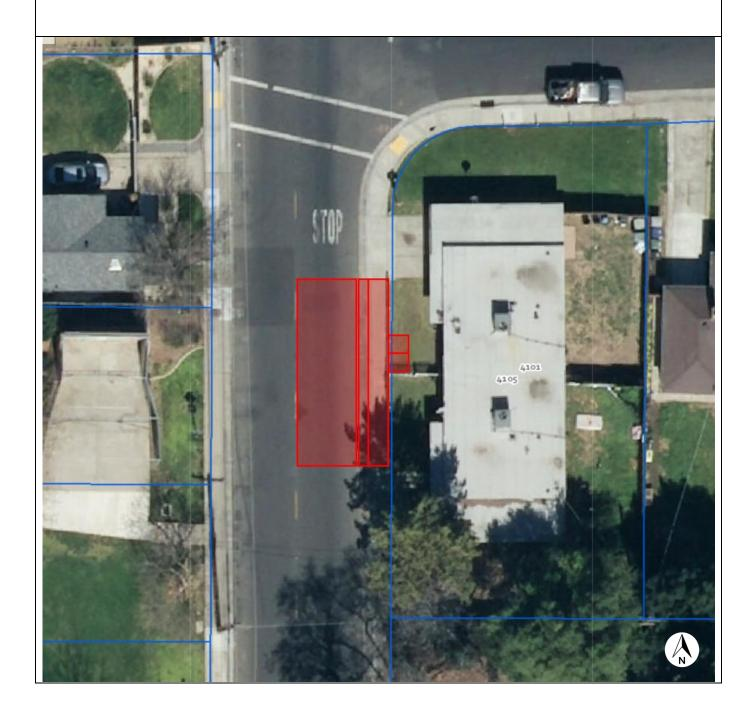
NB 44th St & Orinda Way (NS)

Priority: NA

Stop ID: 2710
5 on, 2 off

Relocate stop approx. 50' north

Vertical curb and/or sidewalk needed, per standard; however, ridership may not be sufficient to justify cost Consider new crossing or relocating bus stop (out of scope)




NB 44th St & 18th Ave (NS)

Priority: NA

Stop ID: 2709
14 on, 4 off

Relocate stop approx. 400' south

Vertical curb and/or sidewalk needed, per standard; however, ridership may not be sufficient to justify cost Consider new crossing or relocating bus stop (out of scope)



SB 44th St & 18th Ave (NS)

Priority: 4

Stop ID: 2664
8 on, 15 off

Relocate stop 200' south to near side of Parker Ave Secure ROW at 4500 44th St (APN 020-0236-016)

Construct new 4 x 16' concrete pad behind sidewalk with concrete curb

Replace 3 x 40' rolled curb/gutter w/ new vertical curb/gutter

Repave 15 x 40 area adjacent to new curb/gutter

Rebuild 6 x 40' level sidewalk

Install a new sign and pole



SB 44th St & Roosevelt Ave (NS)

Priority: 3

Stop ID: 2665
4 on, 9 off

Relocate stop 150' north to the near side of Roosevelt Ave

Secure ROW at 4317 Roosevelt Ave (APN 020-0293-010)

Construct new 4 x 8' concrete pad and appropriate retaining walls behind sidewalk

Install new bench

Install new sign and pole

Replace 3 x 60' rolled curb/gutter w/ new vertical curb/gutter

Repave 17 x 60' area adjacent to new curb/gutter

Rebuild 6 x 60' level sidewalk

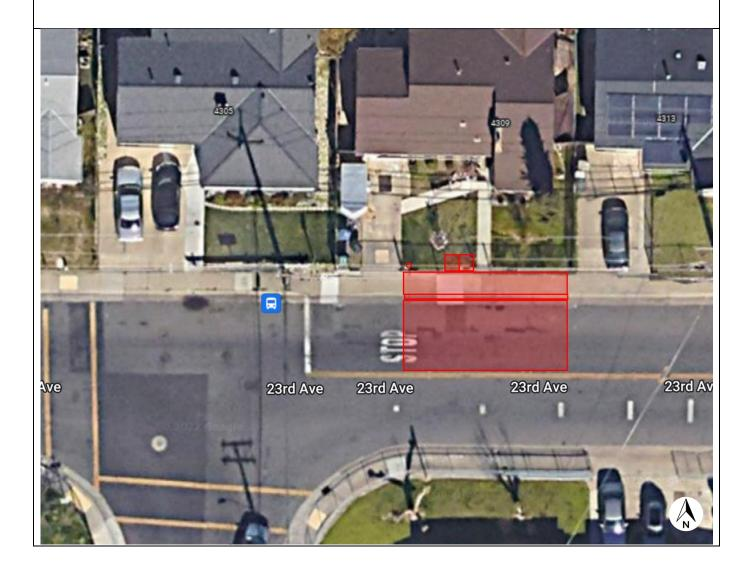


WB 23rd Ave & 44th St (NS)

Priority: NA

Stop ID: 2666
3 on, 13 off

Vertical curb and/or sidewalk needed, per standard; however, ridership may not be sufficient to justify cost Consider new crossing or relocating bus stop (out of scope)

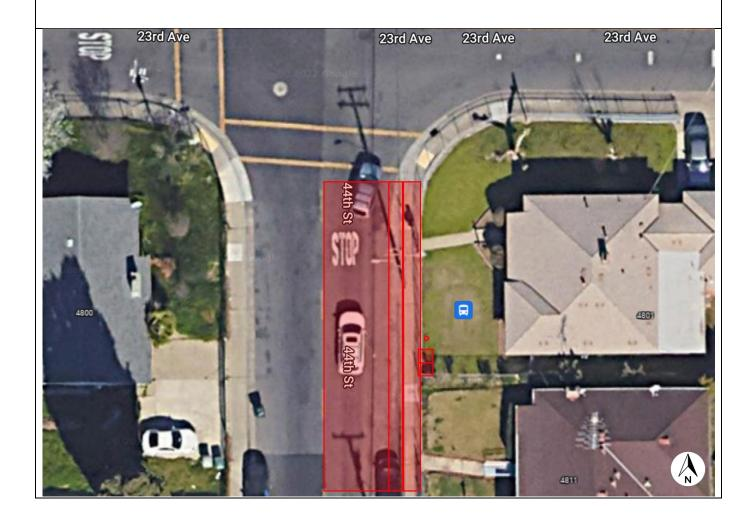


NB 44th St & 23rd Ave (NS)

Priority: NA

Stop ID: 2707
9 on, 9 off

Vertical curb and/or sidewalk needed, per standard; however, ridership may not be sufficient to justify cost Consider new crossing or relocating bus stop (out of scope)



NB 44th St & Sierra Vista Ave (FS)

Priority: 3

Stop ID: 2706 8 on, 3 off

Secure ROW at 5101 44th St (APN 022-0122-001)

Construct new 4 x 16' concrete pad behind sidewalk

Replace 3 x 100' rolled curb/gutter w/ new vertical curb/gutter

Repave 17 x 100' area adjacent to new curb/gutter

Rebuild 4 x 100' level sidewalk

Install new sign and pole



SB 44th St & 25th St (NS)

Priority: NA

Stop ID: 2667
4 on, 9 off

Vertical curb and/or sidewalk needed, per standard; however, ridership may not be sufficient to justify cost Consider new crossing or relocating bus stop (out of scope)



SB 44th St & Fruitridge Rd (MB)

Priority: NA

Stop ID: 2670
7 on, 11 off

Vertical curb and/or sidewalk needed, per standard; however, ridership may not be sufficient to justify cost Consider new crossing or relocating bus stop (out of scope)



Stop ID: 2704

25 on, 12 off

NB 44th St & Fruitridge Rd (FS) Priority: 6

Secure ROW at 4305 Fruitridge Rd (APN 022-0252-026)


Construct new 4 x 16' concrete pad with protective curbs behind sidewalk

Remove existing telephone booth

Install new 8' shelter and electrical connection

Install protective curb around concrete pad

Install new sign and pole




SB 44th St & Fruitridge Rd (FS)

Priority: 4

Stop ID: 2671
6 on, 6 off

Secure ROW at 4320 Fruitridge Rd (APN 026-0041-022) Construct new 4 x 16' concrete pad behind sidewalk



SB 44th St & Iowa Ave (NS)

Priority: 4

Stop ID: 2672
6 on, 4 off

Secure ROW at 4331 Iowa Ave (APN 026-0261-001)

Construct new 4 x 16' concrete pad behind sidewalk

Replace 3 x 100' rolled curb/gutter w/ new vertical curb/gutter

Repave 13 x 100' area adjacent to new curb/gutter

Rebuild 4 x 100' level sidewalk



NB 44th St & Iowa Ave (FS)

Priority: NA

Stop ID: 2703
5 on, 7 off

Vertical curb and/or sidewalk needed, per standard; however, ridership may not be sufficient to justify cost Consider new crossing or relocating bus stop (out of scope)



NB 44th St & 37th Ave (FS)

Priority: 3

Stop ID: 2700
10 on, 4 off

Secure ROW at 4401 37th Ave (APN 026-0141-012)

Construct new 4 x 8' concrete pad behind sidewalk

Replace 3 x 60' rolled curb/gutter w/ new vertical curb/gutter

Repave 13 x 60' area adjacent to new curb/gutter

Rebuild 6 x 60' level sidewalk



SB 44th St & 37th Ave (FS)

Priority: NA

Stop ID: 2675
4 on, 9 off

Vertical curb and/or sidewalk needed, per standard; however, ridership may not be sufficient to justify cost Consider new crossing or relocating bus stop (out of scope)



NB 44th St & 39th Ave (FS)

Priority: 3

Stop ID: 2699
9 on, 4 off

Secure ROW at 4400 39th Ave (APN 037-0042-001)

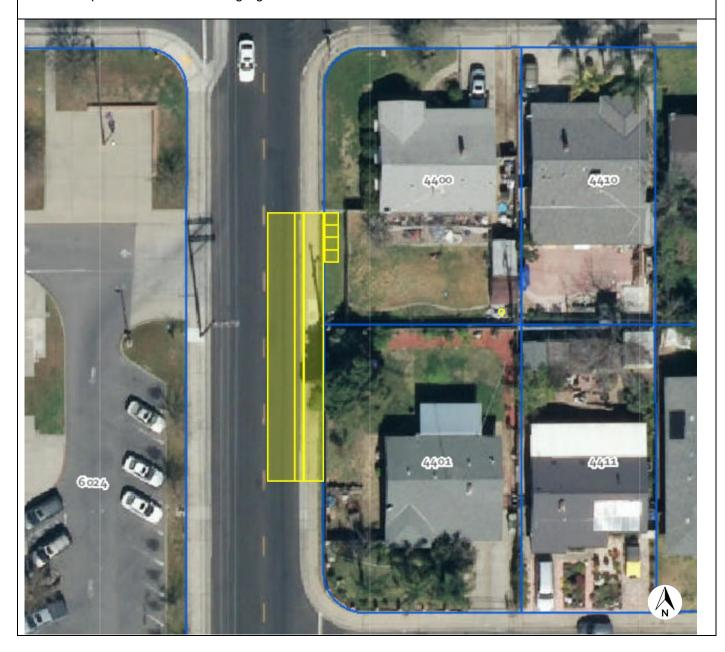
Construct new 4 x 16' concrete pad behind sidewalk

Replace 3 x 100' rolled curb/gutter w/ new vertical curb/gutter

Repave 13 x 100' area adjacent to new curb/gutter

Rebuild 5 x 100' level sidewalk

Install new pole and relocate existing sign



SB 44th St & 39th Ave (MB)

Priority: 4

Stop ID: 2676
5 on, 6 off

Secure ROW at 4304 39th Ave (APN 037-0036-001)

Construct new 4 x 16' concrete pad behind sidewalk

Replace 3 x 100' rolled curb/gutter w/ new vertical curb/gutter

Repave 17 x 100' area adjacent to new curb/gutter

Rebuild 6 x 100' level sidewalk

Relocate existing sign and pole

Install bench



NB 44th St & Lemon Hill Ave (NS)

Priority: 3

Stop ID: 2696
8 on, 6 off

Secure ROW at 4400 Lemon Hill Ave (APN 037-0044-001)

Construct new 4 x 8' concrete pad behind sidewalk

Replace 3 x 100' rolled curb/gutter w/ new vertical curb/gutter

Repave 13 x 100' area adjacent to new curb/gutter

Rebuild 5 x 100' level sidewalk



SB 44th St & 41st Ave (MB) Priority: 4 Stop ID: 2679 8 on, 12 off

Secure ROW at 4324 41st Ave (APN 037-0113-019)

Construct new 4 x 16' concrete pad behind sidewalk

Replace 3 x 75' rolled curb/gutter w/ new vertical curb/gutter

Repave 13 x 75' area adjacent to new curb/gutter

Rebuild 4 x 75' level sidewalk

Install bench

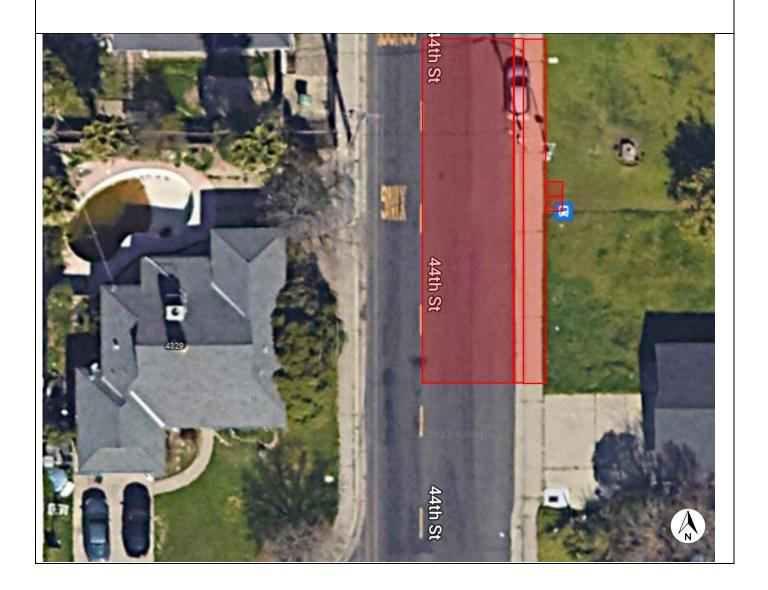


NB 44th St & 44th Ave (MB)

Priority: NA

Stop ID: 2695
3 on, 2 off

Vertical curb and/or sidewalk needed, per standard; however, ridership may not be sufficient to justify cost Consider new crossing or relocating bus stop (out of scope)



SB 44th St & 44th Ave (FS)

Priority: NA

Stop ID: 2680
2 on, 2 off

Vertical curb and/or sidewalk needed, per standard; however, ridership may not be sufficient to justify cost Consider new crossing or relocating bus stop (out of scope)



SB 44th St & 45th Ave (NS)

Priority: NA

Stop ID: 2681
8 on, 13 off

Vertical curb and/or sidewalk needed, per standard; however, ridership may not be sufficient to justify cost Consider new crossing or relocating bus stop (out of scope)



NB 44th St & 47th Ave (FS)

Priority: 6

Stop ID: 2694
14 on, 7 off

Relocate stop approx. 50' south

Secure ROW at 4401 47th Ave (APN 037-0271-020)

Construct new 4 x 16' concrete pad behind sidewalk

Replace 3 x 70' rolled curb/gutter w/ new vertical curb/gutter

Repave 21 x 70' area adjacent to new curb/gutter

Rebuild 7 x 70' level sidewalk

Install bench

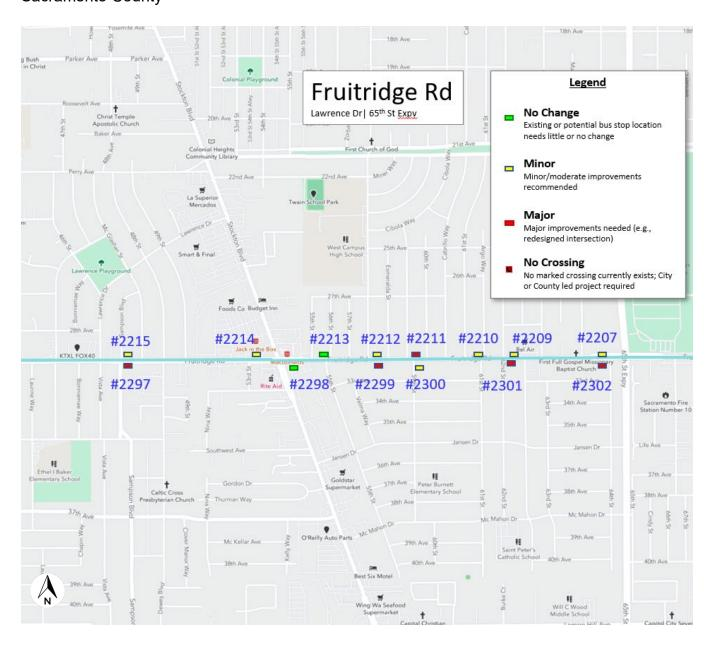
Install new pole and sign

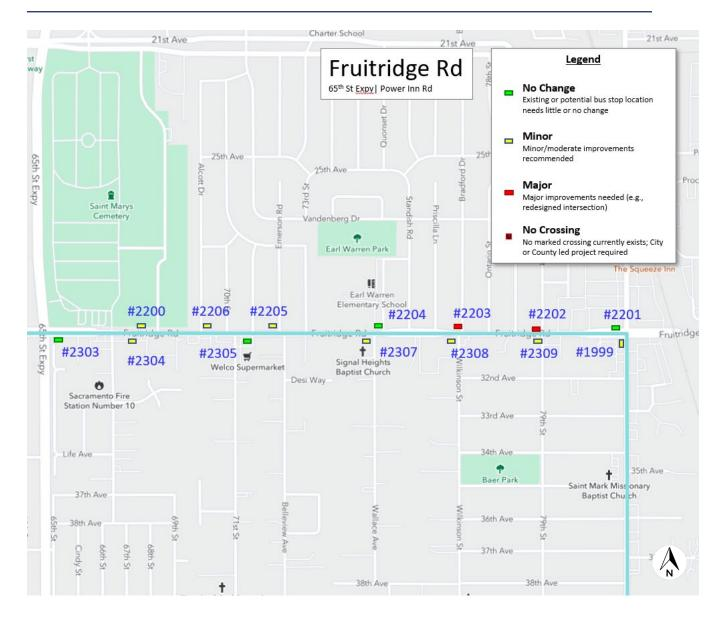


Corridor #45 Fruitridge Rd

Lawrence Dr to Power Inn Rd

Jurisdiction: Sacramento County





Corridor Length:

1.25 miles

Number of Stops:

5 - No Changes Needed

18 - Minor/Moderate Changes Recommended

7 - Major Changes Needed - Not Currently Feasible

0 - crossings needed

Total Cost:

\$670,500	Design, project approvals
\$1,188,000	Construction

\$1,858,500 Total

Notes:

Corridor Priority: 3.8

EB Fruitridge Rd & Sampson Blvd (FS)

Priority: NA Stop ID: 2297 3 on, 9 off

Secure ROW at 4860 Fruitridge Rd (APN 026-0063-032) Construct new 4 x 16' concrete pad behind sidewalk




WB Fruitridge Rd & Mcglashan St (FS)

Priority: 3

Stop ID: 2215 13 on, 5 off

Secure ROW at 5560 McGlashan St (APN 022-0271-030) Construct new 4 x 16' concrete pad behind sidewalk Install bench



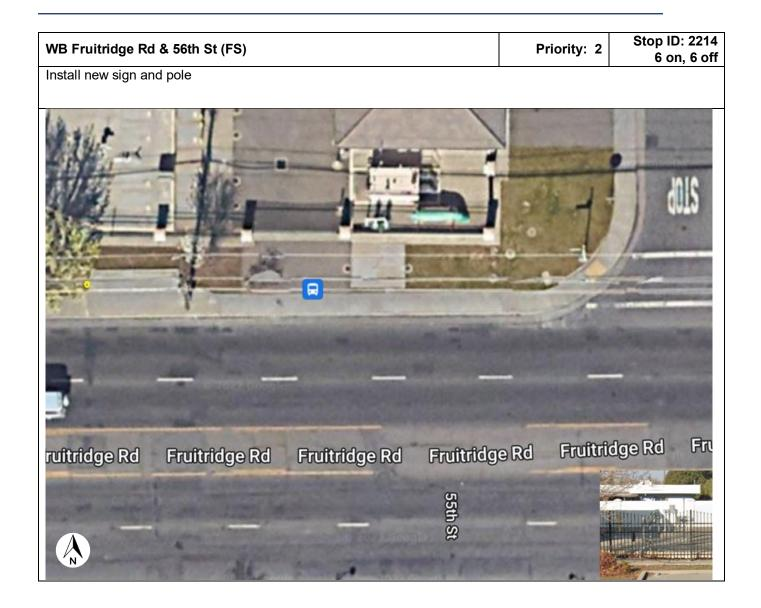
WB Fruitridge Rd & Stockton Blvd (NS)

Priority: 6

Stop ID: 2214 37 on, 22 off

Secure ROW at 5305 Fruitridge Rd (APN 022-0280-017)
Construct new 4 x 48' concrete pad behind sidewalk
Install new 16' shelter and electrical connection
Relocate existing sign and pole






WB Fruitridge Rd & 58th St (NS)

Priority: NA

Stop ID: 2212 3 on, 8 off

Vertical curb and/or sidewalk needed, per standard; however, ridership may not be sufficient to justify cost 8-foot sidewalk or landing needed, per standard; however, acquisition of necessary space appears infeasible




EB Fruitridge Rd & 58th St (FS)

Priority: NA

Stop ID: 2299 12 on, 3 off

Vertical curb and/or sidewalk needed, per standard; however, ridership may not be sufficient to justify cost 8-foot sidewalk or landing needed, per standard; however, acquisition of necessary space appears infeasible



WB Fruitridge Rd & 59th St (FS)

Priority: NA

Stop ID: 2211
7 on, 0 off

Relocate stop approx. 50' east

Vertical curb and/or sidewalk needed, per standard; however, ridership may not be sufficient to justify cost 8-foot sidewalk or landing needed, per standard; however, acquisition of necessary space appears infeasible



EB Fruitridge Rd & 59th St (FS)

Priority: 3

Stop ID: 2300 1 on, 6 off

Secure ROW at 5605 59th St (APN 027-0023-001) Construct new 4 x 16' concrete pad behind sidewalk Replace 3 x 100' rolled curb/gutter w/ new vertical curb/gutter

Repave 16 x 100' area adjacent to new curb/gutter

Rebuild 4 x 100' level sidewalk



WB Fruitridge Rd & Argo Way (FS)

Priority: 3

Stop ID: 2210 2 on, 1 off

Secure ROW at 5506 Argo Way (APN 023-0242-014)

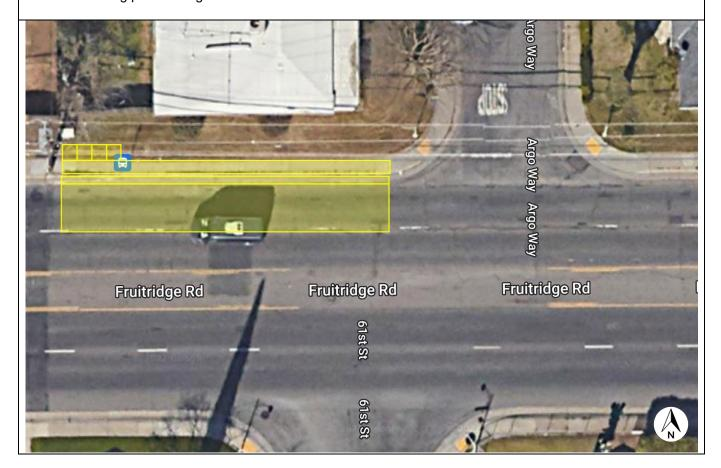
Construct new 4 x 16' concrete pad behind sidewalk with retaining walls

Replace 3 x 100' rolled curb/gutter w/ new vertical curb/gutter

Repave 12 x 100' area adjacent to new curb/gutter

Rebuild 5 x 100' level sidewalk

Relocate existing pole and sign



EB Fruitridge Rd & 62nd St (FS)

Priority: NA

Stop ID: 2301 4 on, 6 off

Vertical curb and/or sidewalk needed, per standard; however, ridership may not be sufficient to justify cost 8-foot sidewalk or landing needed, per standard; however, acquisition of necessary space appears infeasible



WB Fruitridge Rd & 62nd St Priority: 3 Stop ID: 2209 7 on, 3 off


Secure ROW at 6231 Fruitridge Rd (APN 023-0246-009)

Construct new 4 x 16' concrete pad behind sidewalk

Replace 3 x 100' rolled curb/gutter w/ new vertical curb/gutter

Repave 12 x 100' area adjacent to new curb/gutter

Rebuild 5 x 100' level sidewalk



WB Fruitridge Rd & 64th St (NS)

Priority: NA

Stop ID: 2208
1 on, 0 off

Remove stop




EB Fruitridge Rd & 64th St (NS)

Priority: NA

Stop ID: 23023 on, 6 off

Vertical curb and/or sidewalk needed, per standard; however, ridership may not be sufficient to justify cost 8-foot sidewalk or landing needed, per standard; however, acquisition of necessary space appears infeasible



WB Fruitridge Rd & 65th St (FS)

Priority: 6

Stop ID: 2207 24 on, 19 off

Secure ROW at APN 023-0252-018 Construct new 4 x 16' concrete pad behind sidewalk Install 8' shelter and electrical connection



EB Fruitridge Rd & 66th St

Priority: 5

Stop ID: 2304
4 on, 6 off

Construct new 4 x 16' concrete pad in front of sidewalk to curb

Demolish and rebuild sidewalk adjacent to new front door pad at curb height

Demolish and rebuild adjacent sidewalk panels as ramps no more than 1:12 from curb height to sidewalk height




WB Fruitridge Rd & Alcott Dr (MB)

Priority: 4

Stop ID: 2200 4 on, 6 off

Secure ROW at 6700 21st Ave (APN 023-0010-032) Construct new 4 x 16' concrete pad behind sidewalk



WB Fruitridge Rd & 70th St (NS)

Priority: 6

Stop ID: 2206 4 on, 0 off

Relocate stop approx. 100' west

Secure ROW at 6901 Fruitridge Rd (APN 023-0262-015)

Construct new 4 x 16' concrete pad behind sidewalk

Replace 3 x 60' rolled curb/gutter w/ new vertical curb/gutter

Repave 14 x 60' area adjacent to new curb/gutter

Rebuild 5 x 60' level sidewalk

Relocate existing sign and pole



WB Fruitridge Rd & Emerson Rd (FS)

Priority: 3

Stop ID: 2205 10 on, 1 off

Secure ROW at 5550 Emerson Rd (APN 023-0264-014)

Construct new 4 x 16' concrete pad behind sidewalk

Replace 3 x 60' rolled curb/gutter w/ new vertical curb/gutter

Repave 13 x 60' area adjacent to new curb/gutter

Rebuild 4 x 60' concrete sidewalk

Relocate existing sign and pole




Stop ID: 2306 5 on, 1 off Priority: NA EB Fruitridge Rd & Belleview Ave (FS) Remove stop 5605

EB Fruitridge Rd & Wallace Ave (NS)

Priority: 4

Stop ID: 2307
1 on, 3 off

Secure ROW at 7440 Fruitridge Rd (APN 027-0061-004) Construct new 4 x 16' concrete pad behind sidewalk




WB Fruitridge Rd & Lowell St (FS)

Priority: 2

Stop ID: 2204 1 on, 10 off

Replace 3 x 100' rolled curb/gutter w/ new vertical curb/gutter Repave 13 x 100' area adjacent to new curb/gutter Rebuild 5 x 100' level sidewalk



EB Fruitridge Rd & Wilkinson St (NS)

Priority: 3

Stop ID: 2308 4 on, 20 off

Secure ROW at 7600 Fruitridge Rd (APN 027-0062-022)

Construct new 4 x 16' concrete pad behind sidewalk

Replace 3 x 90' rolled curb/gutter w/ new vertical curb/gutter

Repave 14 x 90' area adjacent to new curb/gutter

Rebuild 5 x 90' level sidewalk

Rebuild fencing

Install new bench




WB Fruitridge Rd & Bradford Dr (FS)

Priority: NA

Stop ID: 2203 13 on, 1 off

Vertical curb and/or sidewalk needed, per standard; however, ridership may not be sufficient to justify cost 8-foot sidewalk or landing needed, per standard; however, acquisition of necessary space appears infeasible



WB Fruitridge Rd & 79th St (FS)

Priority: NA

Stop ID: 2202 10 on, 1 off

Vertical curb and/or sidewalk needed, per standard; however, ridership may not be sufficient to justify cost 8-foot sidewalk or landing needed, per standard; however, acquisition of necessary space appears infeasible



EB Fruitridge Rd & 79th St (NS)

Priority: 1

Stop ID: 2309 11 on, 42 off

Secure ROW at 5600 79th St (APN 027-0071-013)

Construct new 4 x 16' concrete pad behind sidewalk

Replace 3 x 100' rolled curb/gutter w/ new vertical curb/gutter

Repave 14 x 100' area adjacent to new curb/gutter

Rebuild 4 x 100' level sidewalk

Install new bench



SB Power Inn Rd & Fruitridge Rd (FS)


Priority: 6

Stop ID: 1999
X on, X off

Secure ROW at 8020 Fruitridge Rd (APN 027-0081-039) Construct new 4 x 16' concrete pad behind sidewalk

Install new pole and sign

Install new 8' transit shelter and electrical connection

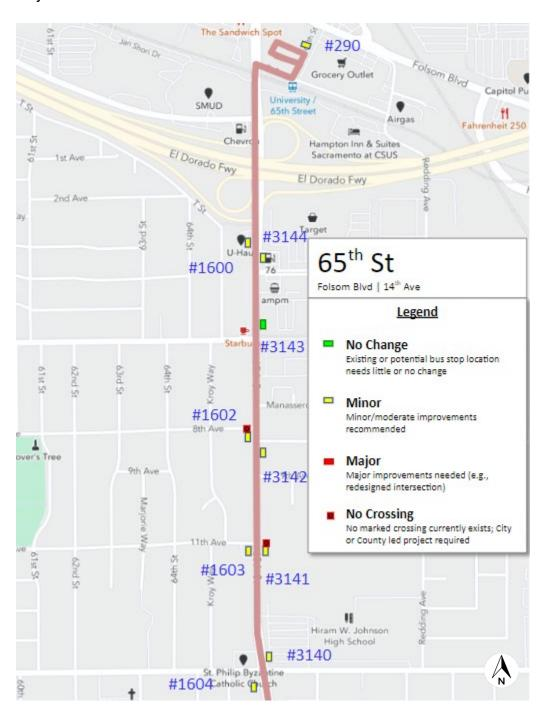


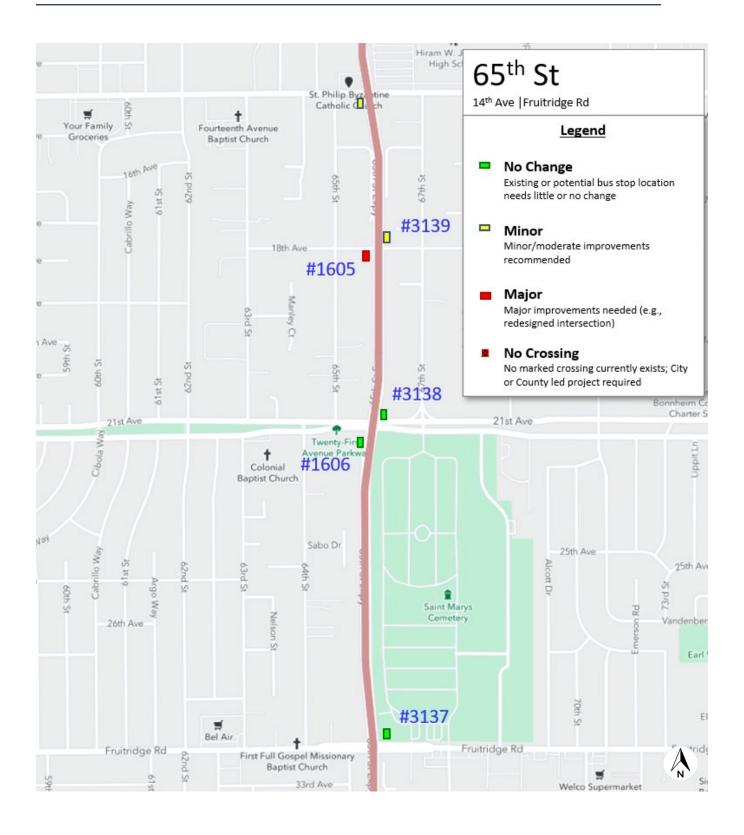
Corridor #46 65th St

Folsom Blvd to Sky Pkwy

Jurisdiction:

City of Sacramento









Corridor Length:

3.75 miles

Number of Stops:

- 6 No Changes Needed
- 19 Minor/Moderate Changes Recommended
- 1 Major Changes Needed Not Currently Feasible
- 2 crossings needed


Total Cost:

\$463,000	Design, project approvals
\$723,000	Construction
\$1,186,000	Total

Corridor Priority: 3.4

WB University/65th Lrt & Bay 4 Priority: 3 Stop ID: 290 381 on, 373 off

Install new 16' shelter and electrical connection Install new digital sign




SB 65th St & 4th Ave (FS)

Priority: 2

Stop ID: 1600
X on, Y off

Secure ROW at 2738 65th St (APN 011-0293-024) Construct 4 x 32' concrete pad behind sidewalk Install pedestrian scale lighting




NB 65th St & 4th Ave (FS)

Priority: 2

Stop ID: 3144
3 on, 17 off

Secure ROW at 2901 65th St (APN 015-0031-043) Construct 4x16 concrete pad behind sidewalk Relocate existing pole and sign Install pedestrian scale lighting



15 on, 2 off

SB 65th St & 8th Ave (FS)

Priority: 1

Stop ID: 1602

Secure ROW at 3300 65th St (APN 015-0166-001)

Construct 4 x 8' concrete pad behind sidewalk

Relocate existing pole and sign

Replace 3 x 60' rolled curb/gutter w/ new vertical curb/gutter

Repave 13 x 60' area adjacent to new curb/gutter


Rebuild 4 x 60' concrete sidewalk

Consider new crossing or relocating bus stop (out of scope)



NB 65th St & San Joaquin St Priority: 1 Stop ID: 3142

Secure ROW at 3335 65th St (APN 015-0172-024) Construct 4x8 concrete pad behind sidewalk



SB 65th St & 11th Ave (FS)

Priority: 2

Stop ID: 1603
15 on, 2 off

Secure ROW at 3602 65th St (APN 015-0239-004)

Construct 4x16 concrete pad behind sidewalk

Install pedestrian scale lighting

Replace 3 x 70' rolled curb/gutter w/ new vertical curb/gutter

Repave 14 x 70' area adjacent to new curb/gutter

Rebuild 6 x 70' level sidewalk



NB 65th St & 11th Ave (FS)

Priority: 1

Stop ID: 3141
1 on, 2 off

Secure ROW at 6879 14th Ave (APN 015-0301-001) Construct 4 x 16' concrete pad behind sidewalk

Recommend new crossing and two new curb cuts (out of scope)




NB 65th St & 14th Ave (FS)

Priority: 1

Stop ID: 3140
57 on, 121 off

Install new trash receptacle Install additional bench Install new digital sign



SB 65th St & 14th Ave (FS)

Priority: 4

Stop ID: 1604
104 on, 38 off

Secure ROW at 6540 14th Ave (APN 021-0074-003)
Construct 4 x 32' concrete pad behind sidewalk
Rebuild fencing

Install new 16' transit shelter and electrical connection Install new trash receptacle



NB 65th St & 18th Ave (FS)

Priority: 2

Stop ID: 3139
1 on, 3 off

Secure ROW at 4270½ 67th St (APN 021-0164-007)
Construct 4x16 concrete pad behind sidewalk
Rebuild fencing
Install pedestrian scale lighting



SB 65th St & 18th Ave (FS)

Priority: NA

Stop ID: 1605
7 on, 2 off

8-foot sidewalk or landing needed, per standard; however, acquisition of necessary space appears infeasible



NB 65th St & 21st Ave (FS)

Priority: 2

Stop ID: 3138
11 on, 7 off

Secure ROW at 4756 67th St (APN 021-0370-001)
Construct 2x16 concrete pad behind sidewalk, in front of fencing Install pedestrian scale lighting



SB 65th St & 21st Ave (FS)

Priority: 2

Stop ID: 1606
5 on, 12 off

Secure ROW at 4831 64th St (APN 023-0062-012) Construct 4x16 concrete pad behind sidewalk Replace bench Rebuild fencing




NB 65th St & Fruitridge Rd (FS)

Priority: 5

Stop ID: 3137
48 on, 13 off

Install a new 12' transit shelter and electrical connection Install new digital sign



SB 65th St & Fruitridge Rd (FS)

Priority: 7

Stop ID: 1607
19 on, 76 off

Construct 2 x 16' concrete pad behind sidewalk Install new 8' transit shelter and electrical connection




NB 65th St & Mcmahon Dr (FS)

Priority: 5

Stop ID: 3136
16 on, 7 off

Construct 4 x 4' concrete pad behind sidewalk Install new bench



SB 65th St & Mcmahon Dr (FS)

Priority: 5

Stop ID: 1608
8 on, 21 off

Construct 2 x 16' concrete pad behind sidewalk Install pedestrian scale lighting



NB 65th St & Lemon Hill Ave (NS)

Priority: 6

Stop ID: 3135
38 on, 15 off

Secure ROW at 6525 Lemon Hill Ave (APN 038-0043-009) Construct 4x16 concrete pad behind sidewalk Install new 8' transit shelter and electrical connection



SB 65th St & Lemon Hill Ave (FS)

Priority: 4

Stop ID: 1609
19 on, 44 off

Secure ROW at 6450 Lemon Hill Ave (APN 038-0101-001)
Construct 4x16 concrete pad behind sidewalk
Install new bench
Rebuild fencing




NB 65th St & Eldercreek Rd (FS)

Priority: 6

Stop ID: 3134
56 on, 14 off

Secure ROW at 6501 Elder Creek Rd (APN 038-0210-062)
Construct a 4 x 20' concrete pad behind sidewalk
Install new 12' transit shelter and electrical connection
Install new trash receptacle
Install new digital sign




SB 65th St & Eldercreek Rd (FS)

Priority: 6


Stop ID: 1610
11 on, 52 off

Secure ROW at 6436 Elder Creek Rd (APN 040-0010-002) Construct 4 x 16' concrete pad behind sidewalk Install pedestrian scale lighting Reinstall existing bench



SB 65th St & 53rd Ave Priority: 2 Stop ID: 1611 2 on, 58 off

Secure ROW at 6833 Stockton Blvd (APN 043-0220-047) Construct 4 x 16 concrete pad behind sidewalk Install new bench




EB 65th St & Stockton Blvd (FS)

Priority: 7

Stop ID: 3132
54 on, 17 off

Secure ROW at 6935 Stockton Blvd (APN 043-0220-038) Construct 4 x 20' concrete pad behind sidewalk Install new 12' transit shelter and electrical connection Install new digital sign

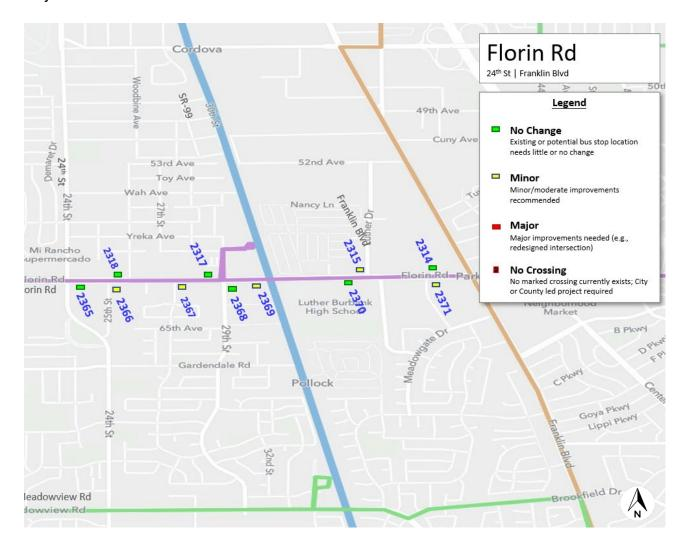


Corridor #47 Florin Rd

24th St to Franklin Blvd

Jurisdiction:

City of Sacramento



Corridor Length:

1.25 miles

Number of Stops:

- 6 No Changes Needed
- 5 Minor/Moderate Changes Recommended
- 0 Major Changes Needed Not Currently Feasible
- 0 crossings needed

Total Cost:

\$124,000	Design, project approvals
\$170,000	Construction
\$294,000	Total


Corridor Priority Score: 4.2

EB Florin Rd & 25th St (FS)

Priority: 5

Stop ID: 2366
24 on, 5 off

Secure ROW at 2460 FLORIN RD (APN 049-0021-012)
Construct new 4 x 16' concrete pad in planter behind existing s/w
Install new 12' shelter and electrical connection
Install original sign onto shelter



EB Florin Rd & Loma Verde Way (FS)

Priority: 2

Stop ID: 2367 2 on, 9 off

Secure ROW at 2720 FLORIN RD (APN 049-0021-048)
Construct new 4 x 16' concrete pad behind existing s/w
Demolish 16' of existing retaining curb
Install bench
Replace 4 x 16 x 4' retaining curb

Reinstall Sign Pole



EB Florin Rd & Sundown Dr (MB)


Priority: 3

Stop ID: 2369
6 on, 1 off

Secure ROW at 3026 FLORIN RD (APN 049-0360-010) Level landscape area behind existing s/w

Construct new 4 x 16' concrete pad behind existing s/w Install new bench

Relocate existing pole and bus stop sign 12' west



WB Florin Rd & W Serenity Dr (MB)

Priority: 9

Stop ID: 2315 23 on, 37 off

Secure ROW at 3465 FLORIN RD (APN 041-0112-026) Construct new 4 x 16' concrete pad behind existing s/w Install new 12' shelter and electrical connection Relocate existing chain link fence behind new shelter Install new pole 30' to the east and reattach existing sign




EB Florin Rd & Munson Way (FS)

Priority: 2

Stop ID: 2371
22 on, 49 off

Install new 12' shelter on existing pad



Corridor #48 Franklin Blvd

47th Ave to Florin Rd

Jurisdiction: Sacramento County



Corridor Length:

1 mile

Number of Stops:


- 7 No Changes Needed
- 4 Minor/Moderate Changes Recommended
- 0 Major Changes Needed Not Currently Feasible
- 0 crossings needed

Total Cost:

\$84,500	Design, project approvals
\$98,000	Construction
\$182,500	Total

Corridor Priority: 5.0

SB Franklin Blvd & 47th Ave (FS)	Priority: 4	Stop ID: 2592 5 on, 2 off
Relocate stop approx 50 feet south		
Secure ROW at 6416 Franklin Blvd (APN 036-0161-034)		
Construct 4 x 16 concrete pad behind sidewalk		



SB Franklin Blvd & Green Tree Dr (NS)

Priority: 4

Stop ID: 2596
0 on, 7 off

Secure ROW at 6960 Franklin Blvd (APN 041-0130-010) Construct 4 x 16 concrete pad behind sidewalk Relocate pole and sign




NB Franklin Blvd & Green Tree Dr (FS)

Priority: 5

Stop ID: 2598
5 on, 0 off

Construct 4 x 16' concrete pad behind sidewalk Install pedestrian scale lighting




NB Franklin Blvd & Florin Rd (FS)

Priority: 7

Stop ID: 2597
80 on, 24 off

Secure ROW at 7151 Franklin Blvd (APN 042-0150-002)
Construct 4 x 24' concrete pad behind sidewalk
Install new 16' shelter and electrical connection
Install new digital sign

Relocate trash can onto pad

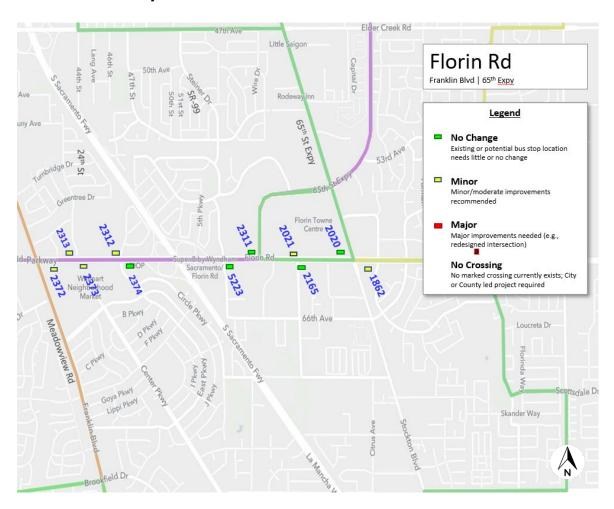


Corridor #49 Florin Rd

Franklin Blvd to Stockton Blvd

Jurisdiction:

Sacramento County



Corridor Length:

1.75 miles

Number of Stops:

- 5 No Changes Needed
- 6 Minor/Moderate Changes Recommended
- 0 Major Changes Needed Not Currently Feasible
- 0 crossings needed

Total Cost:

\$139,000	Design, project approvals
\$236,000	Construction
\$375,000	Total

Corridor Priority Score: 6

EB Florin Rd & Franklin Blvd (FS)

Priority: 6

Stop ID: 2372
61 on, 57 off


Install 12' shelter on existing pad Install existing sign on shelter Install digital sign



WB Florin Rd & Bowling Dr (FS) Prior

Priority: 8 Stop ID: 2313 45 on, 80 off

Remove existing bench
Relocate existing pole 15' west
Construct 4 x 20' concrete pad in existing planter
Install new 16' shelter and electrical connection
Reinstall existing trash receptacle
Install existing bus stop sign on shelter
Install new digital sign



EB Florin Rd & Bowling Dr (FS)

Priority: 7

Stop ID: 2373
61 on, 49 off

Secure ROW at 4420 FLORIN RD (APN 050-0630-017)

Demolish existing retainer curb

Construct new 4 x 20' concrete pad (1' along existing s/w extension and 3' into planter.)

Construct new 3 x 20 x 3' retaining curb

Install 16' shelter and electrical connection

Install trash receptacle

Reinstall existing benches under shelter

Reinstall existing sign to shelter

Install new digital sign




WB Florin Rd & East Pkwy (FS)

Priority: 4

Stop ID: 2312
47 on, 49 off

Install bench under existing shelter Install new digital sign




WB Florin Rd & Florin Mall (FS)

Priority: 5

Stop ID: 2021
4 on, 40 off

Relocate existing bus stop sign and pole 60' west from light pole next to tree



EB Florin Rd & Stockton Blvd (FS)

Priority: 6

Stop ID: 1862
31 on, 12 off

Secure ROW at 6510 FLORIN RD (APN 051-0010-064)

Relocate stop 15' east

Demolish existing retaining curb

Construct 4 x 16' concrete pad behind existing s/w

Install new bench

Reconstruct retaining curb 5 x 20 x 5' around new pad

Relocate existing trash can to existing pad

Install new bus stop sign pole

Reinstall original bus stop sign to pole

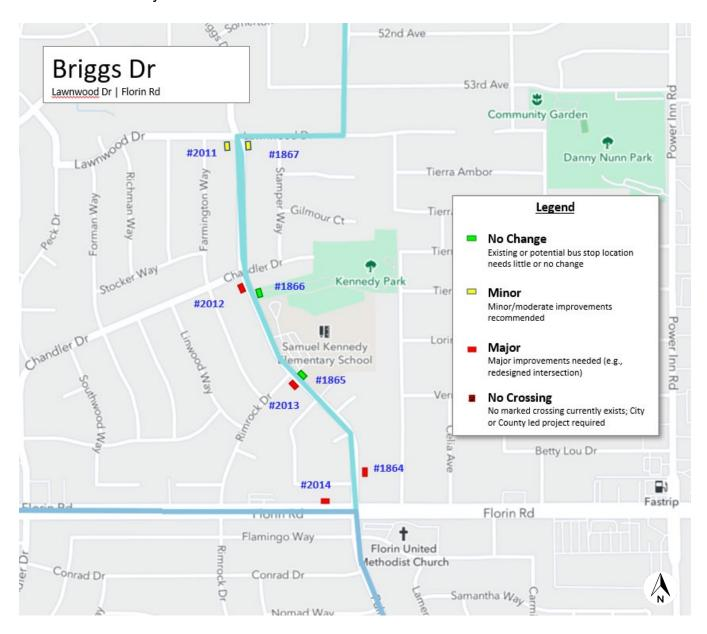


Corridor #50 Briggs Dr

Lawnwood Dr to Florin Rd

Jurisdiction:

Sacramento County



Corridor Length:

0.5 miles

Number of Stops:

- 2 No Changes Needed
- 2 Minor/Moderate Changes Recommended
- 4 Major Changes Needed Not Currently Feasible
- 0 crossings needed

Total Cost:

\$185,000	Design, project approvals
\$337,000	Construction
\$522,000	Total

Corridor Priority Score: 3.0

Notes:

This corridor has many substandard bus stops, which prompted SacRT to include it in this study; however, very few such stops were determined to have feasible ways to improve them, typically due to lack of good locations to build a new stop or make improvements to an existing stop. Red has been used to depict potential improvements to several stops that might be desirable, but that are not likely to be feasible without a comprehensive modernization to the entire corridor.

NB Briggs Dr & Lawnwood Dr (NS)

Priority: 3

Stop ID: 1867 0 on, 3 off

Secure ROW at 7200 Lawnwood Dr (APN 043-0153-012)

Construct 4 x 8' concrete pad behind existing sidewalk
Replace 80' of rolled curb and gutter w/ vertical curb and reinforced gutter

Rebuild 5 x 80' sidewalk

Repave 21 x 80' of roadway from gutter to first lane line

Install pedestrian scale lighting



SB Briggs Dr & Lawnwood Dr (FS)

Priority: 3

Stop ID: 2011
3 on, 2 off

Secure ROW at 7140 Lawnwood Dr (APN 043-0154-010)

Construct 4 x 8' concrete pad behind existing sidewalk

Replace 90' of rolled curb and gutter w/ vertical curb and reinforced gutter

Rebuild 5 x 90' sidewalk

Repave 21 x 90' of roadway from gutter to first lane line

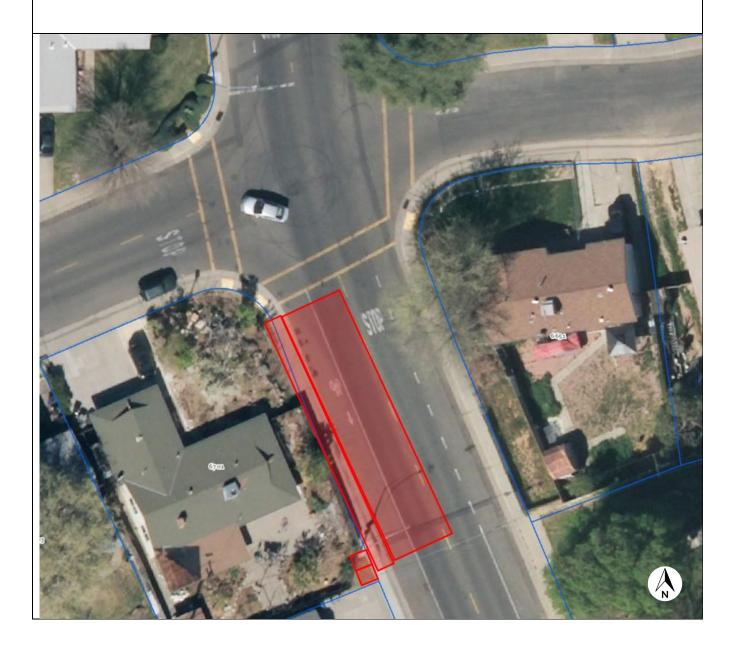
Install pedestrian scale lighting



1 on, 1 off

Stop ID: 2012 SB Briggs Dr & Chandler Dr (FS) Priority: 2

Vertical curb and/or sidewalk needed, per standard; however, ridership may not be sufficient to justify cost 8-foot sidewalk or landing needed, per standard; however, acquisition of necessary space appears infeasible




SB Briggs Dr & Rimrock Dr (FS)

Priority: 2

Stop ID: 2013
2 on, 2 off

Vertical curb and/or sidewalk needed, per standard; however, ridership may not be sufficient to justify cost 8-foot sidewalk or landing needed, per standard; however, acquisition of necessary space appears infeasible




NB Briggs Dr & Florin Rd (FS)

Priority: NA

Stop ID: 1864 4 on, 3 off

Vertical curb and/or sidewalk needed, per standard; however, ridership may not be sufficient to justify cost 8-foot sidewalk or landing needed, per standard; however, acquisition of necessary space appears infeasible



WB Florin Rd & Briggs Dr (FS)

Priority: NA

Stop ID: 2014 11 on, 16 off

Vertical curb and/or sidewalk needed, per standard; however, ridership may not be sufficient to justify cost 8-foot sidewalk or landing needed, per standard; however, acquisition of necessary space appears infeasible

