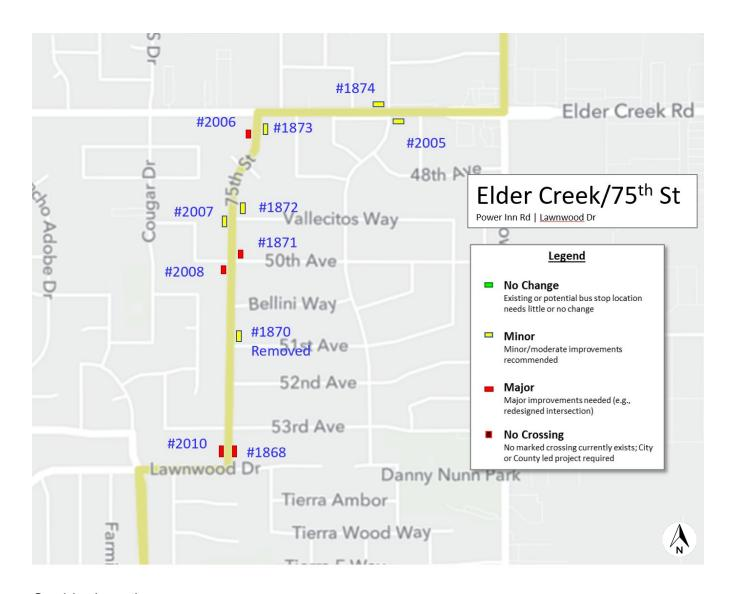
Corridor #51 Elder Creek Rd, 75th St

Power Inn Rd to Lawnwood Dr

Jurisdiction:

City of Sacramento



Corridor Length:

1 miles

Number of Stops:

0 - No Changes Needed

6 - Minor/Moderate Changes Recommended

5 - Major Changes Needed - Not Currently Feasible

0 - crossings needed

Corridor Priority Score: 1.6

Total Cost:

\$420,500	Design, project approvals
\$794,000	Construction
\$1,214,500	Total

Notes:

This corridor has many substandard bus stops, which prompted SacRT to include it in this study; however, very few such stops were determined to have feasible ways to improve them, typically due to lack of good locations to build a new stop or make improvements to an existing stop. Red has been used to depict potential improvements to several stops that might be desirable, but that are not likely to be feasible without a comprehensive modernization to the entire corridor.

2 on, 3 off

Stop ID: 2005 EB Eldercreek Rd & Sun River Dr (FS) Priority: 2

Secure ROW at 6401 Sun River Dr (APN 040-0062-010)

Construct new 4' x 16' concrete pad

Relocate existing pole and sign

Replace 3 x 100' rolled curb/gutter w/ new vertical curb/gutter

Repave 14 x 100' area adjacent to new curb/gutter

Rebuild 5 x 100' level sidewalk



WB Eldercreek Rd & Sun River Dr (FS)

Priority: 2

Stop ID: 1874 3 on, 3 off

Secure ROW at 6336 Sun River Dr (APN 038-0271-009)

Construct new 4' x 16' concrete pad

Relocate existing pole and sign

Replace 3 x 100' rolled curb/gutter w/ new vertical curb/gutter

Repave 14 x 100' area adjacent to new curb/gutter

Rebuild 5 x 100' level sidewalk



SB 75th St & Eldercreek Rd (FS)

Priority: NA

Stop ID: 2006
7 on, 6 off

Vertical curb and/or sidewalk needed, per standard; however, ridership may not be sufficient to justify cost

8-foot sidewalk or landing needed, per standard; however, acquisition of necessary space appears infeasible



NB 75th St & Eldercreek Rd (NS) Priority: 2

Stop ID: 1873 10 on, 6 off

Secure ROW at 6401 75th St APN 040-0052-010)

Construct new 4' x 16' concrete pad

Relocate existing pole and sign

Replace 3 x 100' rolled curb/gutter w/ new vertical curb/gutter

Repave 14 x 100' area adjacent to new curb/gutter

Rebuild 5 x 100' level sidewalk



SB 75th St & Vallecitos Way (NS)

Priority: 1

Stop ID: 2007
0 on, 3 off

Secure ROW at 6444 75TH ST (APN 040-0071-002)

Construct new 4' x 16' concrete pad

Relocate existing pole and sign

Replace 3 x 100' rolled curb/gutter w/ new vertical curb/gutter

Repave 14 x 100' area adjacent to new curb/gutter

Rebuild 5 x 100' level sidewalk



NB 75th St & Vallecitos Way (FS)

Priority: 1

Stop ID: 1872 4 on, 0 off

Secure ROW at 7501 VALLECITOS WAY (APN 040-0073-001)

Construct new 4' x 16' concrete pad

Relocate existing pole and sign

Replace 3 x 100' rolled curb/gutter w/ new vertical curb/gutter

Repave 14 x 100' area adjacent to new curb/gutter

Rebuild 5 x 100' level sidewalk



NB 75th St & 50th Ave (NS)

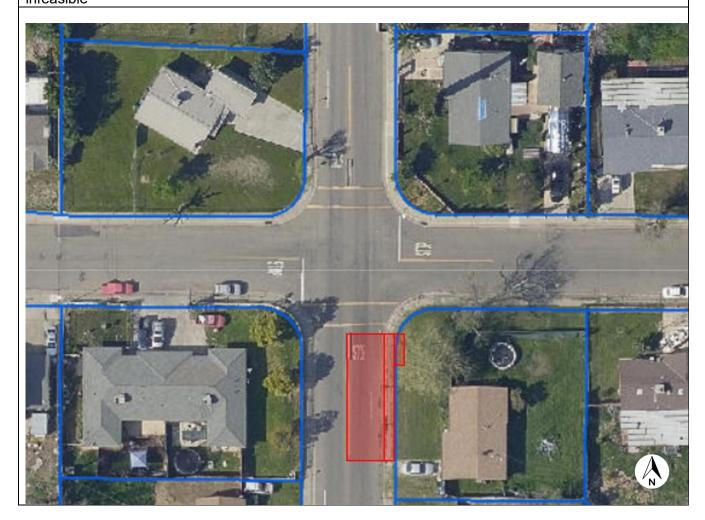
Priority: NA

Stop ID: 1871
3 on, 4 off

Relocate stop approx. 130 feet south to nearside of intersection

Relocate existing sign and pole Vertical curb and/or sidewalk needed, per standard; however, ridership may not be sufficient to justify

8-foot sidewalk or landing needed, per standard; however, acquisition of necessary space appears infeasible



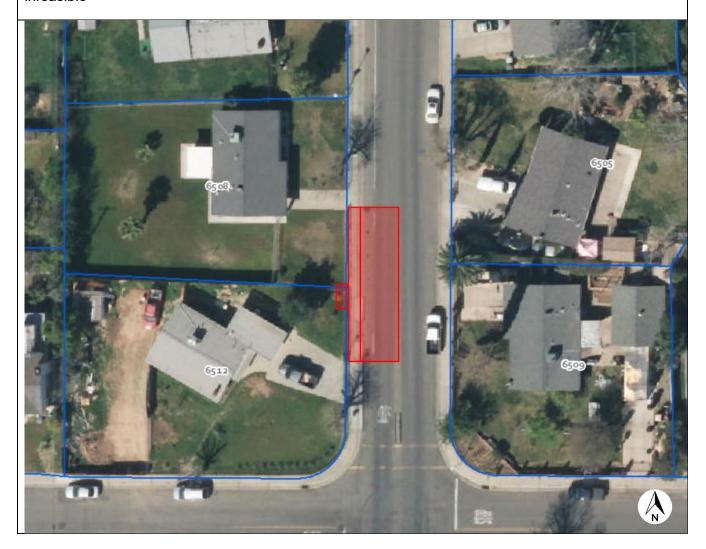
SB 75th St & 50th Ave (NS)

Priority: NA

Stop ID: 2008
1 on, 5 off

Vertical curb and/or sidewalk needed, per standard; however, ridership may not be sufficient to justify cost

8-foot sidewalk or landing needed, per standard; however, acquisition of necessary space appears infeasible



Stop ID: 1870 1 on, 1 off NB 75th St & 51st Ave (FS) Priority: NA Remove stop 51st Ave **51st**

NB 75th St & Lawnwood Dr (FS)

Priority: NA

Stop ID: 1868 3 on, 4 off

Vertical curb and/or sidewalk needed, per standard; however, ridership may not be sufficient to justify cost

8-foot sidewalk or landing needed, per standard; however, acquisition of necessary space appears infeasible



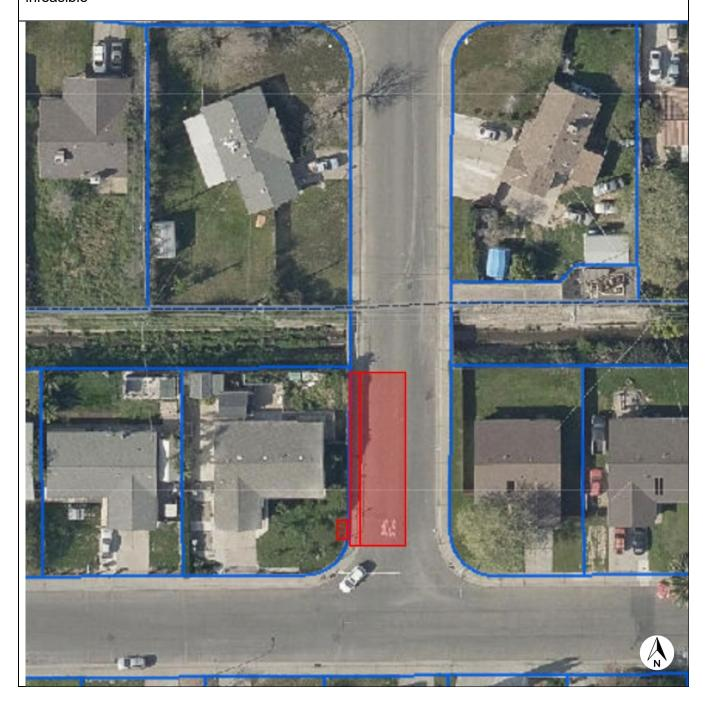
SB 75th St & Lawnwood Dr (NS)

Priority: NA

Stop ID: 2010
3 on, 7 off

Vertical curb and/or sidewalk needed, per standard; however, ridership may not be sufficient to justify cost

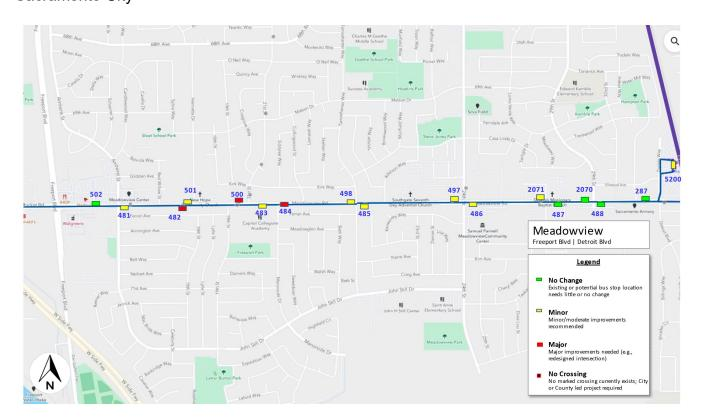
8-foot sidewalk or landing needed, per standard; however, acquisition of necessary space appears infeasible



Corridor #52 Meadowview Rd

Freeport Blvd to Detroit Blvd

Jurisdiction: Sacramento City



Corridor Length:

2.3 miles

Number of Stops:

- 5 No Changes Needed
- 9 Minor/Moderate Changes Recommended
- 3 Major Changes Needed Not Currently Feasible
- 0 crossings needed

Total Cost:

\$460,500	Design, project approvals
\$881,000	Construction
\$1,341,500	Total

Priority: 2.2

EB Meadowview Rd & Amherst St (FS)

Priority: 4

Stop ID: 481
42 on, 23 off

Secure ROW at 7601 AMHERST ST (APN 052-0111-001)

Construct 4 x 16' concrete pad behind existing sidewalk

Construct 8' shelter

Install electrical connection

Install new bench and new ped-scale lighting

Install digital sign



EB Meadowview Rd & Henrietta Dr (MB)

Priority: NA

Stop ID: 482
2 on, 0 off

Secure ROW at 1761 FERRAN AVE (APN 052-0111-019)

Construct 2 x 6' concrete pad behind existing sidewalk

Replace 100' of rolled curb and gutter w/ vertical curb and reinforced gutter

Rebuild 5 x 100' of level sidewalk



WB Meadowview Rd & Henrietta Dr (FS)

Priority: 2

Stop ID: 501
1 on, 6 off

Secure ROW at HENRIETTA DR (APN 048-0081-007)

Construct 4 x 16' concrete pad behind existing sidewalk

Relocate bench onto pad

Replace 100' of rolled curb and gutter w/ vertical curb and reinforced gutter

Rebuild 4 x 100' of level sidewalk



EB Meadowview Rd & 19th St (MB)

Priority: 4

Stop ID: 483
28 on, 12 off

Relocate stop 300' east

Secure ROW at 2118 MEADOWVIEW RD (APN 052-0056-001)

Construct 4 x 16' concrete pad behind existing sidewalk

Install new pole, relocate sign

Relocate bench onto pad

Replace 100' of rolled curb and gutter w/ vertical curb and reinforced gutter

Repave 6 x 100' of level sidewalk



WB Meadowview Rd & 21st St (MB)

Priority: NA

Stop ID: 500
13 on, 48 off

8-foot sidewalk or landing needed, per standard; however, acquisition of necessary space appears infeasible. Vertical curb and/or sidewalk needed, per standard.



EB Meadowview Rd & Manorside Dr (MB)

Priority: NA

Stop ID: 484
14 on, 11 off

8-foot sidewalk or landing needed, per standard; however, acquisition of necessary space appears infeasible. Vertical curb and/or sidewalk needed, per standard.



WB Meadowview Rd & Tamoshanter Way (MB)

Priority: 1

Stop ID: 498
11 on, 27 off

Secure ROW at 2195 MEADOWVIEW RD (APN 048-0198-013)

Construct 2 x 6' concrete pad behind existing sidewalk

Replace 50' of rolled curb and gutter w/ vertical curb and reinforced gutter

Rebuild 4 x 50' of level sidewalk



EB Meadowview Rd & 22nd St (FS)

Priority: 2

Stop ID: 485
21 on, 10 off

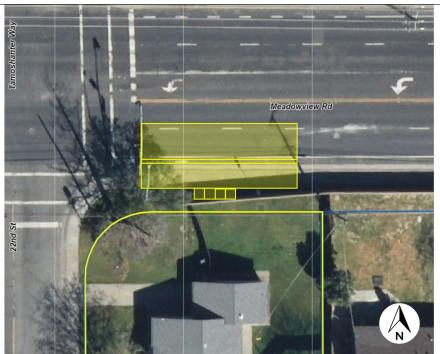
Secure ROW at 2205 BABETTE WAY (APN 052-0034-002)

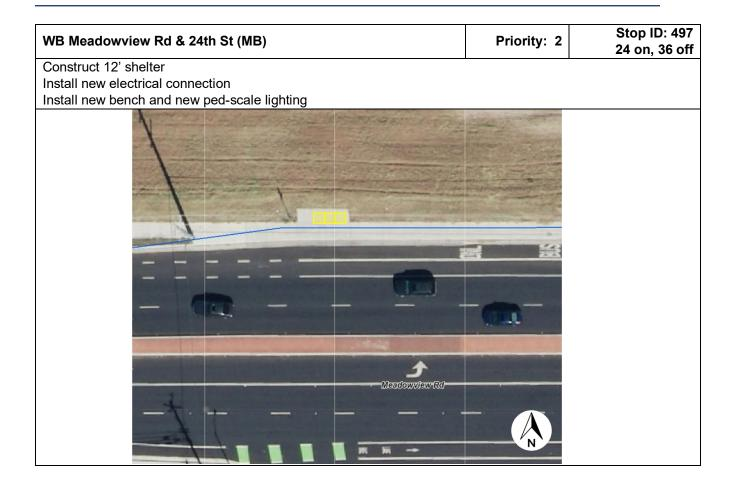
Rebuild concrete wall

Construct 4 x 16' concrete pad behind existing sidewalk

Replace 60' of rolled curb and gutter w/ vertical curb and reinforced gutter

Rebuild 5 x 60' of level sidewalk





EB Meadowview Rd & 24th St (MB)

Priority: 2

Stop ID: 486
35 on, 7 off

Install digital sign
Construct 12' shelter
Remove bench
Install electrical connection

Install new bench and pedestrian scale lighting



4 on, 14 off

Stop ID: 2071 Priority: 2

Relocate stop 65' west

Secure ROW at 2777 MEADOWVIEW RD (APN 049-0250-025)

Construct 4 x 12' concrete pad behind existing sidewalk

WB Meadowview Rd & Coral Gables Ct (MB)

Install new pole, relocate sign

Replace 100' of rolled curb and gutter w/ vertical curb and reinforced gutter

Rebuild 6 x 100' of level sidewalk





NB Meadowview Rd & Meadowview LRT Priority: 1 Stop ID: 5200 220 on, 220 off

Install digital sign



Corridor #53 Franklin Blvd

Florin Rd to Mack Rd

Jurisdiction:

City of Sacramento



Corridor Length:

1.6 miles

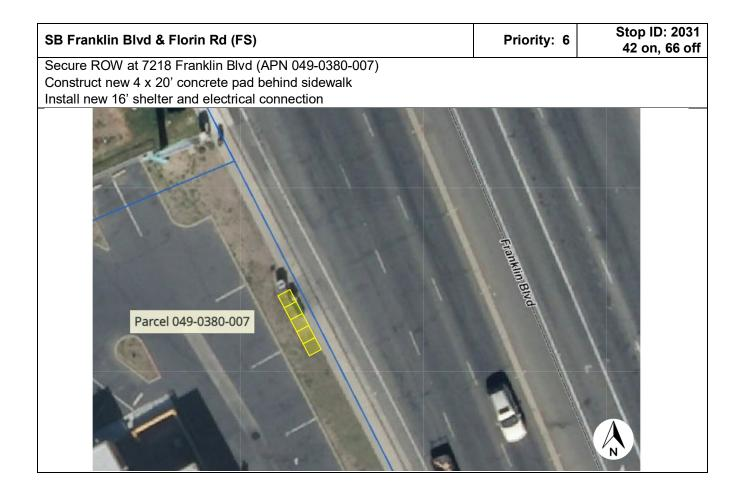
Number of Stops:

- 1 No Changes Needed
- 12 Minor/Moderate Changes Recommended
- 1 Major Changes Needed Not Currently Feasible
- 0 crossings needed

Total Cost:

\$195,500	Design, project approvals
	Construction
\$464,500	Total

Priority: 5.6



NB Franklin Blvd & Meadowgate Dr (FS)

Priority: 5

Stop ID: 2160
9 on, 33 off

Construct new 4 x 6' concrete pad behind sidewalk Relocate pole and sign by 44' to southeast



SB Franklin Blvd & Meadowgate Dr (FS)

Secure ROW at 7290 Franklin Blvd (APN 049-0270-015)
Construct new 4 x 6' concrete pad behind sidewalk

Parcel 049-0270-015


NB Franklin Blvd & A Parkway (NS)

Priority: 4

Stop ID: 2174
19 on, 5 off

Secure ROW at 4400 A Parkway (APN 050-0032-001)
Construct new 4 x 8' concrete pad behind sidewalk

Install sign on existing pole



SB Franklin Blvd & Bouts Parkway (NS)

Priority: 5

Stop ID: 2173
4 on, 15 off

Construct new 4 x 8' concrete pad behind sidewalk Rebuild 16' of aluminum fencing



NB Franklin Blvd & Forest Parkway (FS)

Priority: 7

Stop ID: New NA on, NA off

Construct new 20 x 10' front door concrete pad in planter strip at curb height Construct new 10 x 7' rear door concrete pad in planter strip at curb height Construct new 12 x 7' sidewalk adjacent to new rear door pad at curb height Install new sign and pole



SB Franklin Blvd & Shining Star Dr (FS)

Priority: 6

Stop ID: New NA on, NA off

Secure ROW at 4400 Shining Star Dr (APN 049-0560-001) Construct new 4 x 20' concrete pad behind sidewalk

Install new sign and pole



NB Franklin Blvd & Creeks Edge Way (FS)

Priority: 6

Stop ID: New NA on, NA off

Secure ROW at 7501 Franklin Blvd (APN 050-0020-023) Construct new 4 x 20' concrete pad behind sidewalk Install new sign and pole



SB Franklin Blvd & Creeks Edge Way (FS)

Secure ROW at 6 Creeks Edge Way (APN 049-0100-005)
Construct new 4 x 20' concrete pad behind sidewalk
Install new sign and pol

NB Franklin Blvd & Brookfield Dr (FS)

Priority: 6

Stop ID: 6508
32 on, 9 off

Secure ROW at 7575 Franklin Blvd (APN 050-0020-015) Construct new 4 x 20' concrete pad behind sidewalk Install shelter

Rebuild 28' of aluminum fencing



NB Franklin Blvd & Brookfield Dr (NS)

Priority: NA

Stop ID: 2063 5 on, 6 off

8-foot sidewalk or landing needed, per standard; however, acquisition of necessary space appears infeasible



NB Franklin Blvd & Boyce Dr (NS)

Priority: 5


Stop ID: 2062
6 on, 6 off

Construct new 10 x 20' front door concrete pad in planter strip at curb height

Build new 5 x 5' sidewalk adjacent to new front door pad at curb height

Build new 5 x 8' adjacent sidewalk panels as ramps no more than 1:12 from curb height to sidewalk height Construct 10 x 5' rear door concrete pad at curb height

Relocate existing pole by 6' to northwest and install bus stop sign on the existing pole



SB Franklin Blvd & Boyce Dr (FS)

Priority: 7

Stop ID: New NA on, NA off

Construct 8 x 6' level pad in planter strip at front door

Demolish and rebuild sidewalk adjacent to new front door pad at curb height

Demolish and rebuild adjacent sidewalk panels as ramps no more than 1:12 from curb height to sidewalk height

Construct 8 x 10' rear door pad as ramp from curb height to sidewalk height Install new sign and pole

Remove parking

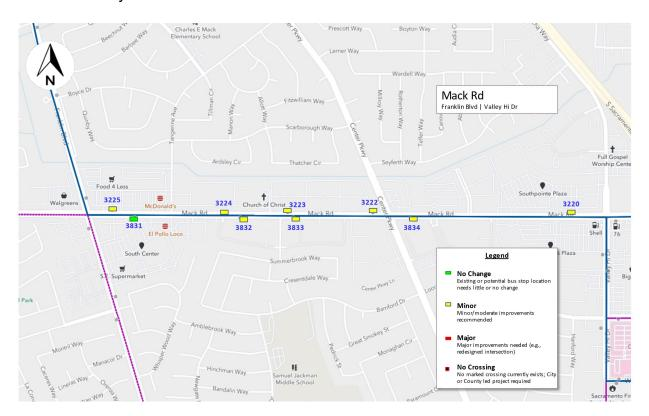


Corridor #54 Mack Rd

Franklin Blvd to Valley Hi Dr

Jurisdiction:

Sacramento County



Corridor Length:

1.25 miles

Number of Stops:

- 1 No Changes Needed
- 8 Minor/Moderate Changes Recommended
- 0 Major Changes Needed Not Currently Feasible
- 0 crossings needed

Total Cost:

\$105,000	Design, project approvals
\$195,000	Construction
\$300,000	Total

Priority: 2.6

WB Mack Rd & Franklin Blvd (MB)

Priority: 4

Stop ID: 3225 45 on, 26 off

Expand 4 x 4' concrete pad Reposition the trash can Add digital sign Install electrical connection



WB Mack Rd & Tangerine Ave (MB)

Priority: 3

Stop ID: 3224
3 on, 3 off

Construct 8 x 8' level concrete pad in planter strip at front door

Demolish and rebuild sidewalk adjacent to new front door pad at curb height

Demolish and rebuild adjacent sidewalk panels as ramps no more than 1:12 from curb height to sidewalk height

Construct 8 x 8' rear door pad as ramp from curb height to sidewalk height



EB Mack Rd & Tangerine Ave (MB)

Priority: 3

Stop ID: 3832 1 on, 7 off

Construct 8 x 8' level concrete pad in planter strip at front door

Demolish and rebuild sidewalk adjacent to new front door pad at curb height

Demolish and rebuild adjacent sidewalk panels as ramps no more than 1:12 from curb height to sidewalk height

Construct 8 x 8' rear door pad as ramp from curb height to sidewalk height



WB Mack Rd & Summersdale Dr (MB)

Priority: 3

Stop ID: 3223
23 on, 19 off

Construct 8 x 8' level concrete pad in planter strip at front door

Demolish and rebuild sidewalk adjacent to new front door pad at curb height

Demolish and rebuild adjacent sidewalk panels as ramps no more than 1:12 from curb height to sidewalk height

Construct 8 x 8' rear door pad as ramp from curb height to sidewalk height Install new bench



EB Mack Rd & Summersdale Dr (MB)

14 on, 24 off

Stop ID: 3833 Priority: 3

Construct 8 x 12' level concrete pad in planter strip at front door

Demolish and rebuild sidewalk adjacent to new front door pad at curb height

Demolish and rebuild adjacent sidewalk panels as ramps no more than 1:12 from curb height to sidewalk height

Construct 8 x 8' rear door pad as ramp from curb height to sidewalk height

Install electrical connection

Install new bench and new ped-scale lighting

Ramp sidewalk to meet curb height





EB Mack Rd & Center Pkwy (MB)

Priority: 3

Stop ID: 3834
29 on, 56 off

Construct 8 x 12' level concrete pad in planter strip at front door


Demolish and rebuild sidewalk adjacent to new front door pad at curb height

Demolish and rebuild adjacent sidewalk panels as ramps no more than 1:12 from curb height to sidewalk height

Construct 8 x 8' rear door pad as ramp from curb height to sidewalk height

Construct 8' shelter and electrical connection

Install new bench and new ped-scale lighting



WB Mack Rd & La Mancha Way (MB)

Add new trashcan
Add new digital sign

Priority: 1

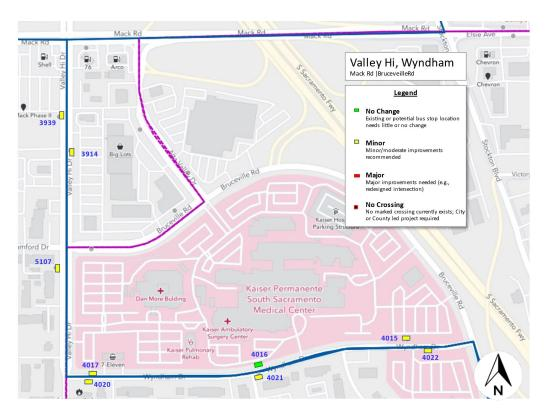
Stop ID: 3220
80 on, 29 off

Corridor #55 Valley Hi Dr, Wyndham Dr

Mack Rd to Bruceville Rd

Jurisdiction:

City of Sacramento



Corridor Length:

0.9 miles

Number of Stops:

- 1 No Changes Needed
- 8 Minor/Moderate Changes Recommended
- 0 Major Changes Needed Not Currently Feasible
- 0 crossings needed

Total Cost:

\$300,000	Design, project approvals
\$515,000	Construction
\$815,000	Total

Priority: 2.0

SB Valley Hi Dr & Mack Rd (MB)

Construct 8' shelter and new electrical connection Install new bench Install digital sign

Priority: 2


Stop ID: 3939
57 on, 147 off

NB Valley Hi Dr & Mack Rd (MB)

Priority: 2

Stop ID: 3914
80 on, 43 off

Construct 12' shelter and new electrical connection Install new bench Install digital sign



SB Valley Hi Dr & Bamford Dr (MB)

Priority: 2

Stop ID: 5107 13 on, 18 off

Secure ROW at 6483 VALLEY HI DR (APN 117-0012-008)

Remove landscaping

Construct 4 x 16' concrete pad behind existing sidewalk

Install bench



EB Wyndham Dr & Valley Hi Dr (MB)

Priority: 2

Stop ID: 4020
10 on, 27 off

Secure ROW at 6550 WYNDHAM DR (APN 117-0170-018)

Construct 2 x 16' concrete pad behind existing sidewalk

Relocate bench onto pad

Add 25' of No Parking paint east of stop

Replace 100' of rolled curb and gutter w/ vertical curb and reinforced gutter

Rebuild 5 x 100' of level sidewalk



WB Wyndham Dr & Valley Hi Dr (MB)

Priority: 2

Stop ID: 4017
14 on, 11 off

Secure ROW at 6600 BRUCEVILLE RD (APN 117-0170-085) Construct 4 x 16' concrete pad behind existing sidewalk

Relocate bench onto pad



EB Wyndham Dr & Lindbrook Way (FS)

Priority: 2

Stop ID: 4021
11 on, 20 off

Secure ROW at 6808 WYNDHAM DR (APN 117-0170-046-0000)
Construct 4 x 16' concrete pad behind existing sidewalk
Add No Parking sign approximately 25' east of existing bus stop sign
Replace 80' of rolled curb and gutter w/ vertical curb and reinforced gutter
Rebuild 4 x 80' of level sidewalk




WB Wyndham Dr & Bruceville Rd (MB)

Priority: 2

Stop ID: 4015
5 on, 7 off

Secure ROW at 6600 BRUCEVILLE RD (APN 117-0170-050) Construct 4 x 8' concrete pad behind existing sidewalk

Construct retaining wall



EB Wyndham Dr & Bruceville Rd (MB)

Priority: 2

Stop ID: 4022
9 on, 7 off

Relocate stop approx. 20' east

Secure ROW at 7300 BRUCEVILLE RD (APN 117-0170-083)

Construct 4 x 8' concrete pad behind existing sidewalk

Construct retaining wall

Install new pole, relocate sign.



Corridor #56

Bruceville Rd, Timberlake Dr

Wyndham Dr to Cosumnes River College Entrance

Jurisdiction:

City of Sacramento



Bruceville-Timberlake
Wyndham | Cosumnes River College

Legend

No Change
Existing or potential bus stop location needs little or no change

Minor
Minor/moderate improvements recommended

Major
Major improvements needed (e.g., redesigned intersection)

No Crossing
No marked crossing currently exists; City or County led project required

Corridor Length:

2 miles

Number of Stops:

- 1- No Changes Needed
- 8 Minor/Moderate Changes Recommended
- 0 Major Changes Needed Not Currently Feasible
- 0 crossings needed

Total Cost:

\$113,000	Design, project approvals
\$109,000	Construction
\$222,000	Total

Priority Score: 1.8

NB Bruceville Rd & Timberlake Way (MB) Priority: 2


Stop ID: 4441 4 on, 2 off

Secure ROW at 8001 BRUCEVILLE RD (APN 117-0120-028-0000)

Construct 4 x 8' concrete pad behind existing sidewalk

Install new pole, relocate sign

Build retaining wall

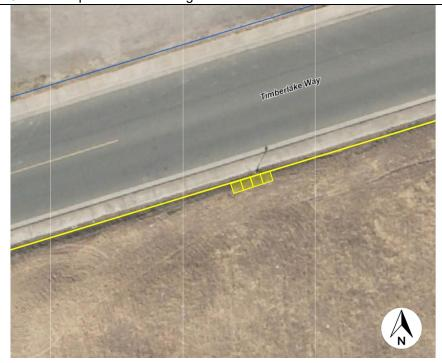


EB Timberlake Wy & Bruceville Rd (MB)

Priority: 2

Stop ID: 242
1 on, 3 off

Secure ROW at TIMBERLAKE WAY (APN 117-0120-051-0000) Construct 4 x 16' concrete pad behind existing sidewalk



SB Timberlake Wy & Hospital Dr (MB)

Priority: 2

Stop ID: 243
1 on, 6 off

Secure ROW at 7600 HOSPITAL DR (APN 117-0181-002-0000) Construct 4 x 16' concrete pad behind existing sidewalk



SB Timberlake Wy & Richardson Ct (MB)

Priority: 2

Stop ID: 244 4 on, 7 off

Relocate stop ~20 feet south
Secure ROW at 8120 TIMBERLAKE WAY (APN 117-0181-038)
Construct 4 x 16' concrete pad behind existing sidewalk
Install new pole, relocate sign

Add 25' of No Parking



NB Bruceville Rd & Hospital Dr (MB)

Priority: 2

Stop ID: 4440
10 on, 3 off

Secure ROW at 7500 HOSPITAL DR (APN 117-0181-036)

Move stop 40' South

Construct 4 x 16' concrete pad behind existing sidewalk

Construct retaining wall

Install new pole and relocate sign

Relocate bench



NB Bruceville Rd & Timberlake Way (MB)

Priority: 2

Stop ID: 4439
13 on, 3 off

Secure ROW at 8101 BRUCEVILLE RD (APN 117-0181-026-0000)

Construct 4 x 16' concrete pad behind existing sidewalk

Build retaining wall

Install bench



NB Bruceville Rd & Cosumnes Blvd (MB)

Add digital sign

Stop ID: 286
45 on, 12 off

NB Cosumnes Light Rail Station & Bus Bay 1

Add digital sign

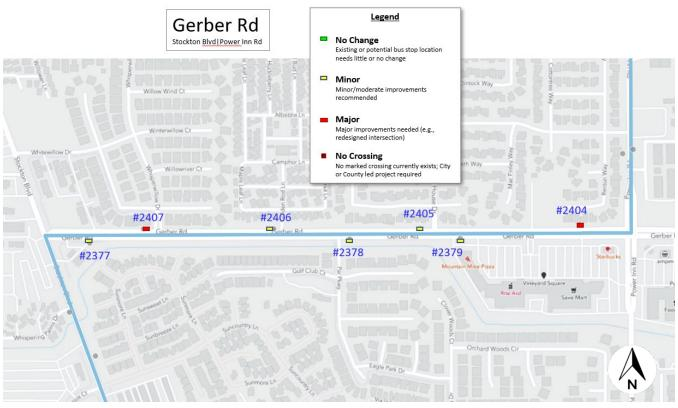
Stop ID: 906
122 on, 87 off

Corridor #57 Gerber Rd

Stockton Blvd to Power Inn Rd

Jurisdiction:

Sacramento County



Corridor Length:

0.75 mile

Number of Stops:

- 0 No Changes Needed
- 5 Minor/Moderate Changes Recommended
- 2 Major Changes Needed Not Currently Feasible
- 0 crossings needed

Total Cost:

\$273,000	Design, project approvals
\$488,000	Construction
\$761,000	Total

Corridor Priority: 4.2

EB Gerber Rd & Stockton Blvd (FS)

Priority: 4

Stop ID: 2377
11 on, 17 off

Secure ROW at 7601 Stockton Blvd (APN 115-0010-007) Construct new 4' x 16' concrete pad Relocate existing pole and sign



WB Gerber Rd & Whisper Willow Dr (FS)

Priority: NA

Stop ID: 2407
7 on, 8 off

8-foot sidewalk or landing needed, per standard; however, acquisition of necessary space appears infeasible



WB Gerber Rd & Palmer House Dr (FS)

Priority: 4

Stop ID: 2406 5 on, 2 off

Secure ROW at 7461 Gerber Rd (APN 051-0180-019) Construct new 4' x 16' concrete pad Relocate existing pole and sign



EB Gerber Rd & Par Parkwy (FS)

Priority: 5


Stop ID: 2378 3 on, 10 off

Construct 4 x 16' concrete pad behind sidewalk

Replace 3 x 100' rolled curb/gutter w/ new vertical curb/gutter

Repave 14 x 100' area adjacent to new curb/gutter

Rebuild 5 x 100' level sidewalk



WB Gerber Rd & Palmer House Dr (FS)

Priority: 4

Stop ID: 2405 8 on, 4 off


Secure ROW at 7649 McTavish Circle (APN 051-0391-035)

Construct 2 x 16 concrete pad behind sidewalk

Replace 3 x 100' rolled curb/gutter w/ new vertical curb/gutter

Repave 14 x 100' area adjacent to new curb/gutter

Rebuild 6 x 100' level sidewalk



EB Gerber Rd & Palmer House Dr (MB)

Priority: 4

Stop ID: 2379
8 on, 13 off

Secure ROW at 7800 Gerber Rd (APN 115-0010-033)


Construct new 4' x 16' concrete pad

Relocate existing pole and sign

Replace 3 x 100' rolled curb/gutter w/ new vertical curb/gutter

Repave 14 x 100' area adjacent to new curb/gutter

Rebuild 5 x 100' level sidewalk



WB Gerber Rd & Power Inn Rd (FS)

Priority: NA

Stop ID: 2404
10 on, 13 off

Relocate existing pole and sign

8-foot sidewalk or landing needed, per standard; however, acquisition of necessary space appears infeasible



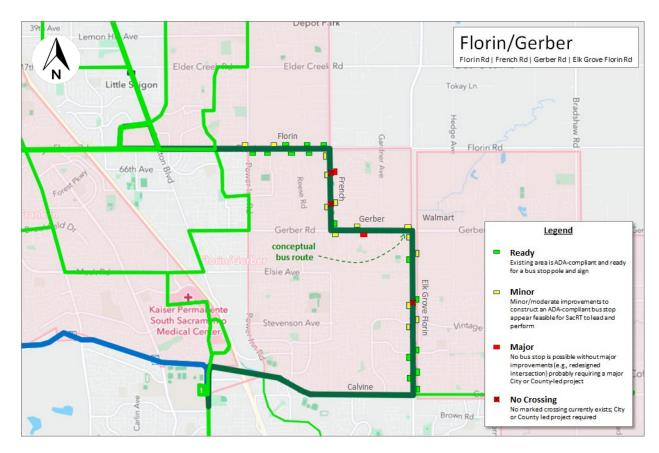
Corridor #58

Florin Rd, French Rd, Gerber Rd, Elk Grove Florin Rd

Power Inn Rd to Calvine Rd

Jurisdiction:

Sacramento County



Corridor Length:

5 miles

Number of Stops:

- 15 No Changes Needed
- 13 Minor/Moderate Changes Recommended
- 2 Major Changes Needed Not Currently Feasible
- 3 crossings needed

Notes:

This corridor does not currently have SacRT bus service; however, the corridor has been discussed as a future corridor for bus service expansion. In order to add bus service, bus stops

will need to be constructed in several locations. New crossings may also be needed. Some bus stop work is major, probably beyond the scope of SacRT to perform.

Corridor Priority Score: 1.1

Total Cost:

\$460,500	Design, project approvals
\$736,000	Construction
\$1,196,500	Total

WB Florin Rd & Florin Perkins Rd (FS)

Priority: 1 Stop ID: New

Secure ROW at 7128 Florin Perkins Rd (APN 064-0062-027) Construct new 4 x 16' concrete pad Install new pole and bus stop sign



WB Florin Rd & Power Inn Rd (FS)

Priority: 1 Stop ID: New

Secure ROW at 8061 Florin Road (APN 043-0062-024) Construct new 4 x 16' concrete pad Install new pole, bus stop sign,1 and bench



WB Florin Rd & Kara Dr (NS)

Priority: 1

Stop ID: New

Secure ROW at 8215 Florin Road (APN 043-0082-013) Construct new 4 x 16' concrete pad Install new pole and bus stop sign



SB French Rd & Florin Rd (FS)

Priority: 1

Stop ID: New

Secure ROW at 8484 Florin Rd (APN 065-0020-042)
Construct new 6 x 20' concrete pad behind existing sidewalk
Replace 3 x 60' rolled curb/gutter w/ new vertical curb/gutter
Repave 16 x 60' area adjacent to new curb/gutter



SB French Rd & Elaine Dr Priority: 1 Stop ID: New

Secure ROW at 7338 French Rd (APN 065-0030-025) Construct new 4 x 16' concrete pad behind existing s/w

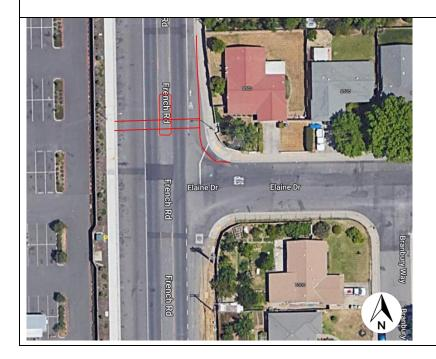
Add two new poles and No Parking signs, plus new pole and sign for bus stop

Remove 160' of street parking



NB French Rd & Elaine Dr (FS) Priority: NA Stop ID: New

Consider new crossing or relocating stop (out of scope)



SB French Rd & Calais Dr (NS)

Priority: 1

Stop ID: New

Secure ROW at 7420 French Rd (APN 065-0060-037)
Construct new 4 x 16' concrete pad behind existing s/w
Install new pole and bus stop sign approximately 110 feet north of Calias Dr



NB French Rd & Calais Dr (FS) Priority: 1 Stop ID: New

Secure ROW at 8550 Calais Rd (APN 065-0130-073)

Construct new 4 x 16' concrete pad behind existing s/w

Construct 24' of retaining wall

Install new pole and bus stop sign approximately 240 feet north of Calais Dr Consider new crossing or relocating stop (out of scope)



EB Gerber Rd & Tiogawoods Dr (FS)

Priority: 1

Stop ID: New

Secure ROW at 8530 Gerber Rd (APN 115-0580-014)

Replace 7 x 60' sidewalk and 60' rolled curb/gutter w/ new vertical curb/gutter

Repave 13 x 60' area from gutter to skip line

Construct 4 x 16' concrete pad behind existing sidewalk

Install new pole and bus stop sign approximately 60 feet east of French Rd curb return



Stop ID: New

Priority: 2

WB Gerber Rd & Valley Wood Dr (FS)

Secure ROW at 8665 Gerber Rd (APN 065-0070-042)


Replace 3 x 50' rolled curb/gutter w/ new vertical curb/gutter

Repave 10 x 50' asphalt roadway from gutter to first lane line

Construct 4 x 16' concrete pad behind existing sidewalk

Construct 24' retaining curb behind new concrete pad

Install new pole and bus stop sign



EB Gerber Rd & Valley Wood Dr (FS)

Priority: 1

Stop ID: New


Secure ROW at 7601 Valley Wood Dr (APN 115-0261-001)

Remove 8' of existing masonry wall

Construct 3 x 8' concrete pad behind existing sidewalk

Construct 12' new masonry wall behind new pad (match to existing wall)

Install new pole and bus stop sign approximately 65 feet east of Valley Wood Dr curb return



WB Gerber Rd & Elk Grove Florin Rd (FS)

Priority: 1

Stop ID: New

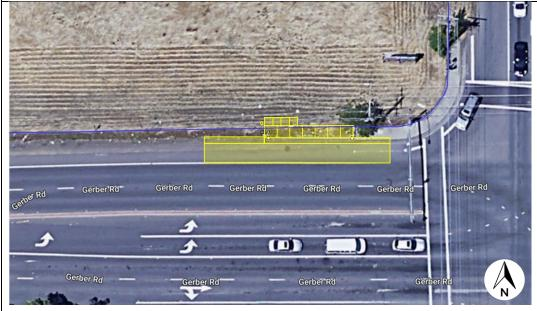
Secure ROW at 7590 Elk Grove Florin Road (APN 065-0070-010)

Construct new 6 x 42' sidewalk

Construct new 4 x 16' concrete pad behind sidewalk

Construct new 3 x 42' vertical curb and gutter

Repave 9 x 72' area from gutter to existing bike lane stripe; Install new pole and bus stop sign



SB Elk Grove Florin Rd & Gerber Rd (FS)

Priority: 2 Stop ID: New

Secure ROW at 8890 Gerber Rd (APN 115-0040-060)

Construct new 4 x 16' concrete pad behind sidewalk

Install new pole and bus stop sign approximately 140 feet south of curb return



NB Elk Grove Florin Rd & Tiogawoods Dr (FS)

Priority: NA

Stop ID: New

No bus stop possible until major changes to road Defer to future Sacramento County project



SB Elk Grove Florin Rd & Carlisle Dr (FS)

Priority: 0

Stop ID: New

Replace 8 x 32' sidewalk

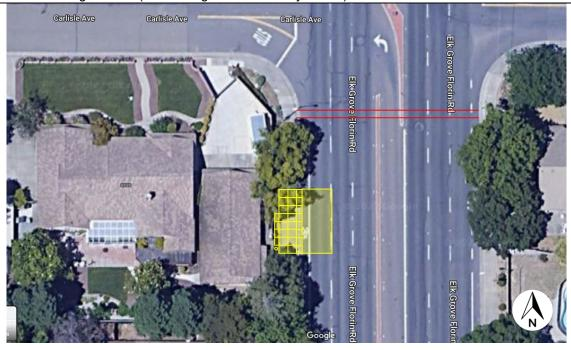
Construct new 2 x 16' concrete pad behind s/w

Replace 3 x 32' existing rolled curb with new vertical curb and gutter

Repave 15' x 32' area from gutter to skip line

Install new pole and b us stop sign approximately 60 feet south of curb return

New crossing needed (to be designed and built by others)



NB Elk Grove Florin Rd & Vintage Park Dr (FS)

Priority: 2

Stop ID: New

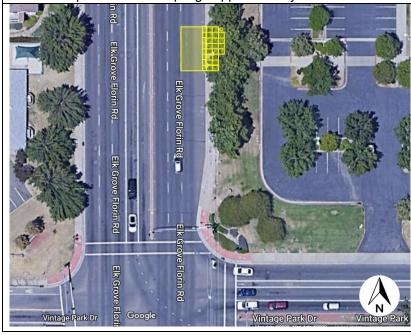
Rebuild 8 x 32' sidewalk

Construct new 4 x 16' concrete pad behind s/w

Replace 3 x 32' rolled curb w/ vertical curb/gutter

Repave 16' x 32' area from gutter to skip line

Install new pole and bus stop sign approximately 20 feet north of existing accessible path onto property



Stop ID: New

Priority: 1

Elk Grove Florin Rd & Vintage Park Dr (FS)

Secure ROW at 8876 Vintage Park Dr (APN 115-0530-001)

Rebuild 6 x 32' sidewalk; construct new 2 x 8' concrete pad behind s/w

Replace 3 x 32' rolled curb w/ vertical curb/gutter

Construct 12' retaining curb behind new pad

Repave 12' x 32' area from gutter to skip line

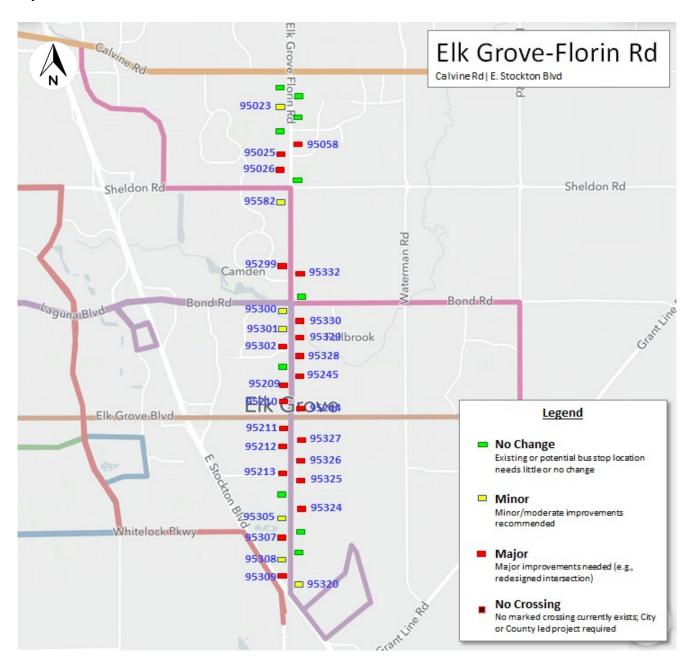
Install new pole and bus stop sign approximately 165 feet south of crosswalk



Corridor #59 Elk Grove-Florin Rd

Calvine Rd to East Stockton Blvd

Jurisdiction: City of Elk Grove



Corridor Length:

4.5 mile

Number of Stops:

10 - No Changes Needed

7 – Minor/Moderate Changes Recommended

22 - Major Changes Needed - Not Currently Feasible

0 – crossings needed

Total Cost:

\$83,000	Design, project approvals
\$81,000	Construction
\$164,000	Total

Corridor Priority Score: 3.1


SB Elk Grove-Florin Rd at Silverberry Ave (FS)

Priority: 3

Stop ID: 95023
0 on, 3 off

Secure ROW at Dewberry Way (APN 115-1510-005)

Construct additional 8' x 16', 6' x 8', 4' x 4', and 2' x 8' pad in front of sidewalk (fill in existing tapering landscape area)




NB Elk Grove-Florin Rd at Four Seasons Dr (NS)

Priority: N/A

Stop ID: 95058
1 on, 0 off

Consider new crossing or relocating bus stop (out of scope)



Stop ID: 95025 SB Elk Grove-Florin Rd at Four Seasons Dr (FS) Priority: N/A 0 on, 0 off Consider new crossing or relocating bus stop (out of scope) we Florin Rd

SB Elk Grove-Florin Rd at Avalon Falls (NS)

Priority: N/A

Stop ID: 95026
0 on, 0 off

8-foot sidewalk or landing needed, per standard; however, acquisition of necessary space appears infeasible Consider new crossing or relocating bus stop (out of scope)



Stop ID: 95582 Priority: 3 SB Elk Grove-Florin Rd at Sheldon Rd 1 on, 1 off

Secure ROW at 8915 Brecon Way (APN 116-1520-145) Construct additional 4' x 5' pad behind sidewalk




SB Elk Grove-Florin Rd at Camden (FS)

Priority: N/A

Stop ID: 95299 0 on, 1 off

Existing stop location is in right-turn lane; move sign/pole 250ft south to farside of Camden Dr Vertical curb and/or sidewalk needed, per standard; however, ridership may not be sufficient to justify cost 8-foot sidewalk or landing needed, per standard





NB Elk Grove-Florin Rd at Camden (FS)

Priority: N/A

Stop ID: 95332
0 on, 0 off

Existing stop location is in intersection; move sign/pole 60ft NB to farside of Camden Dr Vertical curb and/or sidewalk needed, per standard; however, ridership may not be sufficient to justify cost






NB Elk Grove-Florin Rd at Vintage Oaks Apts

Priority: N/A

Stop ID: 95330
1 on, 0 off

Vertical curb and/or sidewalk needed, per standard; however, ridership may not be sufficient to justify cost



SB Elk Grove-Florin Rd at Laguna Creek Bridge (FS)

Priority: 3

Stop ID: 95301
0 on, 0 off

Secure ROW at Bond Rd (APN 116-0100-085) Construct 4' x 5' pad behind sidewalk



NB Elk Grove-Florin Rd at Aizenberg Cir (NS)

Priority: N/A

Stop ID: 95329
0 on, 0 off

Vertical curb and/or sidewalk needed, per standard; however, ridership may not be sufficient to justify cost

Lamprey Dr

Lamprey Dr

Elk Grove Florin Rd

Elk Grove Florin Rd

Elk Grove Florin Rd

SB Elk Grove-Florin Rd at Halverson Dr (FS)

Priority: N/A

Stop ID: 95302
0 on, 1 off

Vertical curb and/or sidewalk needed, per standard; however, ridership may not be sufficient to justify cost




NB Elk Grove-Florin Rd at La Haya Way (FS)

Priority: N/A

Stop ID: 95328
0 on, 1 off

Vertical curb and/or sidewalk needed, per standard; however, ridership may not be sufficient to justify cost 8-foot sidewalk or landing needed, per standard



NB Elk Grove-Florin Rd at 2nd Ave (NS)

Vertical curb and/or sidewalk needed, per standard; however, ridership may not be sufficient to justify cost


Egusd Education Ctr

SB Elk Grove-Florin Rd at 2nd Ave (FS)

Priority: N/A

Stop ID: 95209 0 on, 0 off

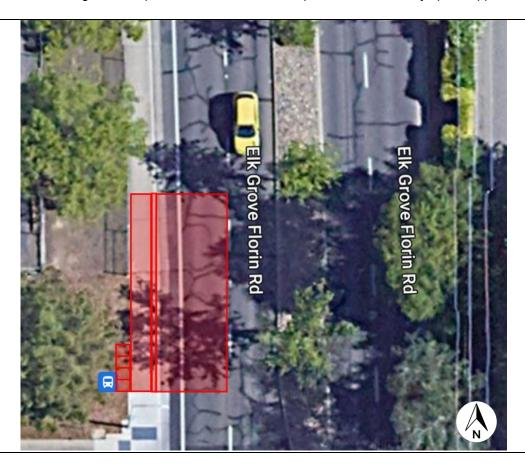
Vertical curb and/or sidewalk needed, per standard; however, ridership may not be sufficient to justify cost 8-foot sidewalk or landing needed, per standard; however, acquisition of necessary space appears infeasible



1 on, 1 off

Stop ID: 95210 Priority: N/A SB Elk Grove-Florin Rd at Kerr Middle School

Vertical curb and/or sidewalk needed, per standard; however, ridership may not be sufficient to justify cost 8-foot sidewalk or landing needed, per standard; however, acquisition of necessary space appears infeasible



NB Elk Grove-Florin Rd at Elk Grove Blvd (NS)

Priority: N/A

Stop ID: 95244
3 on, 1 off

Vertical curb and/or sidewalk needed, per standard; however, ridership may not be sufficient to justify cost 8-foot sidewalk or landing needed, per standard; however, acquisition of necessary space appears infeasible

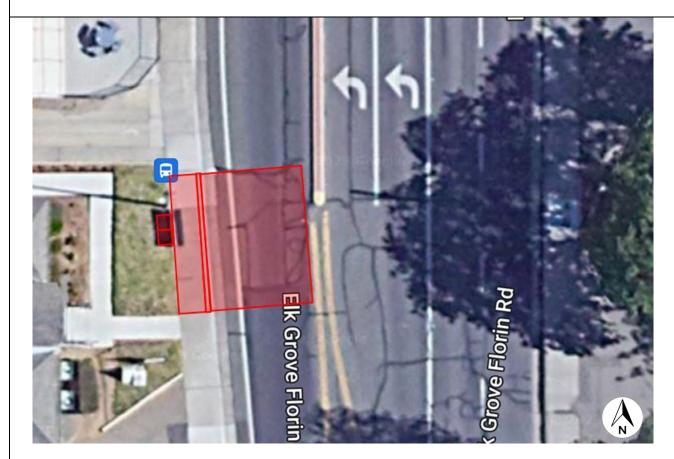


SB Elk Grove-Florin Rd at Elk Grove Blvd (FS)

Priority: N/A

Stop ID: 95211 3 on, 8 off

Vertical curb and/or sidewalk needed, per standard; however, ridership may not be sufficient to justify cost 8-foot sidewalk or landing needed, per standard; however, acquisition of necessary space appears infeasible

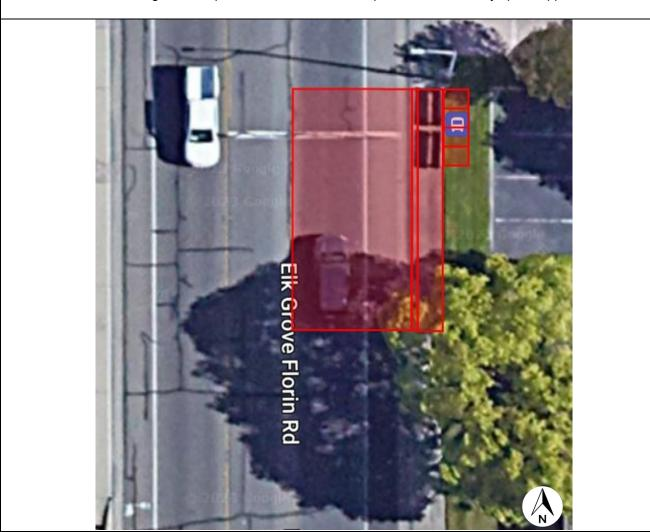


NB Elk Grove-Florin Rd at Emerald Park Dr (NS)

Priority: N/A

Stop ID: 95327
1 on, 0 off

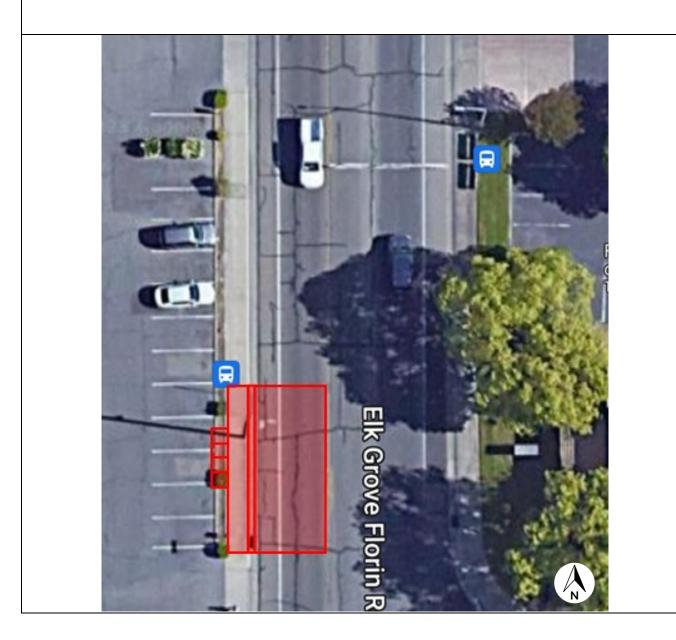
Vertical curb and/or sidewalk needed, per standard; however, ridership may not be sufficient to justify cost 8-foot sidewalk or landing needed, per standard; however, acquisition of necessary space appears infeasible



SB Elk Grove-Florin Rd at Emerald Park Dr Priority: N/A

Stop ID: 95212 2 on, 0 off

Vertical curb and/or sidewalk needed, per standard; however, ridership may not be sufficient to justify cost 8-foot sidewalk or landing needed, per standard; however, acquisition of necessary space appears infeasible




NB Elk Grove-Florin Rd at Plaza Park Dr (NS)

Priority: N/A

Stop ID: 95326 1 on, 0 off

Vertical curb and/or sidewalk needed, per standard; however, ridership may not be sufficient to justify cost 8-foot sidewalk or landing needed, per standard; however, acquisition of necessary space appears infeasible Consider new crossing or relocating bus stop (out of scope)

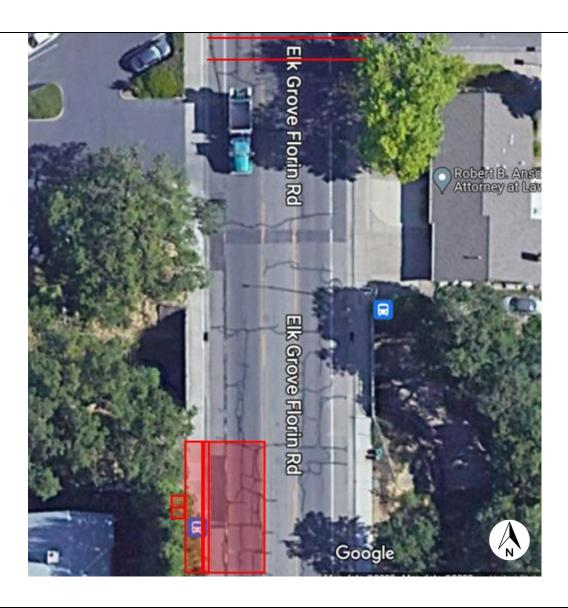


SB Elk Grove-Florin Rd at Cadura Cir (NS)

Priority: N/A

Stop ID: 95213 0 on, 1 off

Vertical curb and/or sidewalk needed, per standard; however, ridership may not be sufficient to justify cost 8-foot sidewalk or landing needed, per standard; however, acquisition of necessary space appears infeasible Consider new crossing or relocating bus stop (out of scope)




EB Elk Grove-Florin Rd at Tralee Way

Priority: N/A

Stop ID: 95325 4 on, 1 off

Vertical curb and/or sidewalk needed, per standard; however, ridership may not be sufficient to justify cost 8-foot sidewalk or landing needed, per standard; however, acquisition of necessary space appears infeasible



NB Elk Grove-Florin Rd at Linsmore Dr

Priority: N/A

Stop ID: 95324
0 on, 1 off

Vertical curb and/or sidewalk needed, per standard; however, ridership may not be sufficient to justify cost




SB Elk Grove-Florin Rd at Linsmore Dr (NS)

Priority: 3

Stop ID: 95305 0 on, 0 off

Secure ROW at 9800 Elk Grove-Florin Rd (APN 132-0061-001)

Construct additional 8' x 16' pad in front of sidewalk (fill in existing tapering landscape area)




SB Elk Grove-Florin Rd at Park Meadows Dr (NS)

Priority: N/A

Stop ID: 95307
0 on, 0 off

Vertical curb and/or sidewalk needed, per standard; however, ridership may not be sufficient to justify cost



SB Elk Grove-Florin Rd at Castle Park Dr (NS)

Priority: 3

Stop ID: 95308
1 on, 0 off


Move sign/pole 10ft NB

Construct additional 12' x 16' pad/curb adjacent to existing pad



SB Elk Grove-Florin Rd at E Stockton Blvd Priority: N/A Stop ID: 95309 0 on, 1 off

Vertical curb and/or sidewalk needed, per standard; however, ridership may not be sufficient to justify cost



WB Elk Grove-Florin Rd at Carmel Valley Way (FS)

Priority: 4

Stop ID: 95320
1 on, 0 off

Construct 12' vertical curb/gutter

Construct 12' x 16' pad in front of sidewalk (fill in existing tapering landscape area)



Corridor #60 Whitelock Rd

Big Horn Blvd to Promenade Pkwy

Jurisdiction:

City of Elk Grove



Corridor Length:

2 miles

Number of Stops:

- 2 No Changes Needed
- 6 Minor/Moderate Changes Recommended
- 0 Major Changes Needed Not Currently Feasible
- 0 crossings needed

Total Cost:

\$118,500	Design, project approvals
\$208,000	Construction
\$326,500	Total

Corridor Priority Score: 3.2

WB Whitelock Pkwy & Wolf Pack Ln (FS)

Priority: 2

Stop ID: New NA on, NA off

Secure ROW at 8365 Whitelock Pkwy (APN 132-0280-024)

Construct 8 x 32' concrete pad behind existing curb and install new bench Install new pole and bus stop sign approximately 65 feet west of existing sidewalk Construct approximate 8 x 30' concrete path connecting new pad to existing sidewalk




EB Whitelock Pkwy & Fewster Way (FS)

Priority: 1

Stop ID: New NA on, NA off

Install new bus stop sign on existing pole approximately 200 feet east of Fewster Way



WB Whitelock Pkwy & Cape Verde Dr (NS)

Priority: 3

Stop ID: New NA on, NA off

Construct new 8 x 32' concrete pad beginning approximately 15' east of existing stop sign and surrounding existing light pole

Construct new 8 x 22' concrete sidewalk connecting new pad with existing sidewalk Affix new bus stop sign to existing light pole




EB Whitelock Pkwy & Cape Verde Dr (NS)

Priority: 3

Stop ID: New NA on, NA off

Construct new 8 x 8 foot concrete pad in planter strip between existing Stop sign and utility box Construct new 8 x 10 foot concrete pad in planter strip between utility box and existing light pole Rebuild approximately 8 x 40 feet of sidewalk and 40 feet existing curb for ADA slope requirements Install new pole and Bus Stop sign approximately 10 feet west of existing Stop sign



WB Whitelock Pkwy & Lousada Dr (NS)

Priority: 4

New

Construct new 8 x 20' concrete pad adjacent to curb and connecting to existing sidewalk near-side of Lousada Dr

Install bench, new pole in lawn, and Bus Stop sign




EB Whitelock Pkwy & Lousada Dr (FS)

Priority: 3

Stop ID: New NA on, NA off

Construct new 5 x 30 foot concrete pad in planter strip between corner and existing utility box Rebuild 7 x 20 foot sidewalk adjacent to new front door pad consistent with ADA slope requirements Install new pole and Bus Stop sign between new pad and existing utility box



Corridor #61 Edison Ave

Fulton Ave to Watt Ave

Jurisdiction:

Sacramento County



Corridor Length:

1.3 miles

Number of Stops:

0 - No Changes Needed

10 - Minor/Moderate Changes Recommended

5 - Major Changes Needed - Not Currently Feasible

0 - crossings needed

Total Cost:

\$667,500	Design, project approvals
\$1,254,000	Construction
\$1,921,500	Total

Priority: 1.6

Notes:

This corridor does not currently have service, however, Route 26 operates regularly one street over on a segment of Auburn Blvd that is suboptimal for bus service, because it is adjacent to a freeway. This analysis illustrates several concepts for bus stops on Edison Ave. While there are many obstacles to building bus stops, Edison would be preferred over Auburn Blvd if built.

EB Edison Ave and Fulton Ave (MB) Priority: 2 Stop ID: New NA on, NA off

Secure ROW at 2526 EDISON AVE (APN 254-0050-011)

Remove landscaping

Rebuild fence

Install pole and sign

Construct 4 x 16' concrete pad behind existing sidewalk

Install electrical connection

Install new bench and new ped-scale lighting

Replace 100' of rolled curb and gutter w/ vertical curb and reinforced gutter

Rebuild 4 x 100' of level sidewalk

Install No Parking sign



WB Edison Ave and Fulton Ave (MB)

Priority: 2

Stop ID: New NA on, NA off

Secure ROW at 2441 EDISON AVE (APN 254-0042-037)

Remove landscaping

Construct 4 x 16' concrete pad behind existing sidewalk

Install electrical connection

Install new bench and new ped-scale lighting

Replace 100' of rolled curb and gutter w/ vertical curb and reinforced gutter

Rebuild 4 x 100' of level sidewalk

Install No Parking sign



WB Edison Ave and Ball Way (NS)

Priority: NA

Stop ID: New NA on, NA off

Vertical curb and/or sidewalk needed, per standard; however, ridership may not be sufficient to justify cost 8-foot sidewalk or landing needed, per standard; however, acquisition of necessary space appears infeasible



EB Edison Ave and Ball Way (MB)

Priority: 2

Stop ID: New NA on, NA off

Secure ROW at 3358 FULTON AVE (APN 254-0112-053)

Remove asphalt

Construct 4 x 16' concrete pad behind existing sidewalk

Construct concrete curb behind pad

Construct 8' shelter

Install electrical connection

Install new bench and new ped-scale lighting

Install new pole and sign



EB Edison Ave & Toledo Ave (MB)

Priority: 2

Stop ID: New NA on, NA off

Secure ROW at 3428 ALWOOD CT (APN 254-0101-014)

Construct 4 x 8' concrete pad behind existing sidewalk

Install pole and sign and No Parking sign

Replace 100' of rolled curb and gutter w/ vertical curb and reinforced gutter

Rebuild 4 x 100' of level sidewalk



WB Edison Ave & Toledo Ave (MB)

Priority: 2

Stop ID: New NA on, NA off

Secure ROW at 2929 EDISON AVE (APN 254-0060-060)

Construct 4 x 16' concrete pad behind existing sidewalk

Construct 8' shelter

Install pole and sign & No Parking sign

Install electrical connection

Install new bench and new ped-scale lighting

Replace 100' of rolled curb and gutter w/ vertical curb and reinforced gutter

Rebuild 5 x 100' of level sidewalk



EB Edison Ave & Morse Ave (MB)

Priority: 2

Stop ID: New NA on, NA off

Secure ROW at 3553 MORSE AVE (APN 254-0093-017)

Remove landscaping

Construct 4 x 8' concrete pad behind existing sidewalk

Replace 100' of rolled curb and gutter w/ vertical curb and reinforced gutter

Rebuild 4 x 100' of level sidewalk



WB Edison Ave & Morse Ave (FS)

Priority: 2

Stop ID: New NA on, NA off

Secure ROW at 3037 EDISON AVE (APN 254-0060-077)

Construct 4 x 8' concrete pad behind existing sidewalk

Install pole, sign, and No Parking sign

Replace 40' of rolled curb and gutter w/ vertical curb and reinforced gutter

Rebuild 4 x 40' of level sidewalk



Stop ID: New WB Edison Ave & Morse Ave (NS) Priority: NA NA on, NA off Vertical curb and/or sidewalk needed, per standard; however, ridership may not be sufficient to justify cost Edison Ave

EB Edison Ave & Morse Ave (MB)

Priority: NA

Stop ID: New NA on, NA off

Vertical curb and/or sidewalk needed, per standard; however, ridership may not be sufficient to justify cost



WB Edison Ave & W Country Club Ln (MB)

Priority: NA

Stop ID: New NA on, NA off

Vertical curb and/or sidewalk needed, per standard; however, ridership may not be sufficient to justify cost 8-foot sidewalk or landing needed, per standard; however, acquisition of necessary space appears infeasible



Stop ID: New EB Edison Ave & W Country Club Ln (FS) Priority: NA NA on, NA off Vertical curb and/or sidewalk needed, per standard; however, ridership may not be sufficient to justify cost Edison Ave

WB Edison Ave & E Country Club Ln (NS)

Priority: 2

Stop ID: New NA on, NA off

Secure ROW at 3351 EDISON AVE (APN 254-0133-008)

Remove landscaping

Construct 4 x 16' concrete pad behind existing sidewalk

Construct 8' shelter

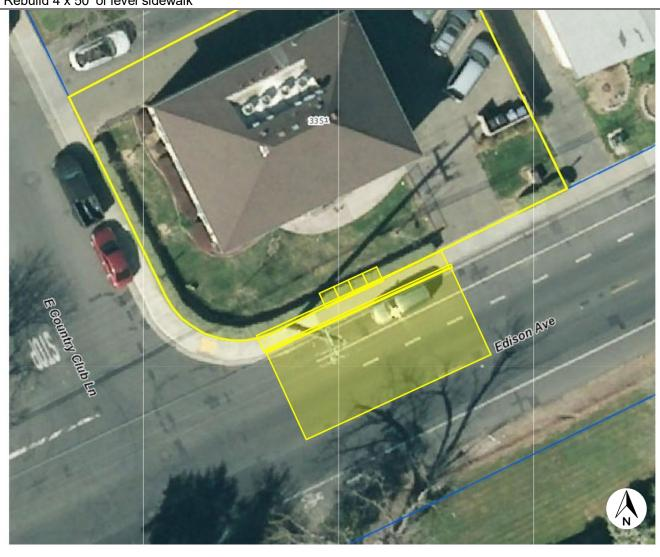
Relocate/remove sign and bench

Install electrical connection

Install new bench

Replace 50' of rolled curb and gutter w/ vertical curb and reinforced gutter

Rebuild 4 x 50' of level sidewalk



EB Edison Ave & Watt Ave (MB)

Priority: 0

Stop ID: New NA on, NA off

Secure ROW at 3500 EDISON AVE (APN 255-0070-001)

Rebuild Fence


Construct 4 x 16' concrete pad behind existing sidewalk

Construct 8' shelter

Install electrical connection

Install pole and sign

Install new bench



EB Edison Ave & Watt Ave (MB)

Priority: 0

Stop ID: New NA on, NA off

Secure ROW at 3800 WATT AVE (APN 255-0031-021) Construct 4 x 16' concrete pad behind existing sidewalk Construct 8' shelter

Install electrical connection

Install new bench

